### INDEX VOLUME 3

# MINUTES OF DECISION, CORRESPONDENCE & SKETCHES ~ JOINT INDIAN RESERVE COMMISSION & G.M. SPROAT ~

"British Columbia Indian Reserves
"File Nos. 7571, 8132, 8402, 8496, 9804 and 20242 No. 1
Vol No. 1"

[Reg. No. B-64656]

The Joint Indian Reserve Commission was the first Indian Reserve Commission established based upon terms agreed to by the Dominion and Provincial Governments. It was a three man commission which consisted of a Dominion Government Commissioner, and Provincial Government Commissioner and a Commissioner jointly agreed upon by both Governments. The three Commissioners were, respectively, Alexander Caufield Anderson, Archibald McKinlay and Gilbert Malcolm Sproat. Both Anderson and McKinlay were former Hudson's Bay Company officials, while Sproat was a businessman. The Commission was in operation from 1876 through to 1878.

The last set of Minutes of decision relates to Sproat's work in 1878.

This book appears to be a compilation of extracts from a number of different files which contained material about the work of the Joint Indian Reserve Commission. The original book is in poor condition. Virtually all of the original Minutes of decision were removed from this volume. While the majority have been located, some are still missing. This relocated material has been placed into mylar envelopes. The file covers come after the documents of the file. At some point in the past someone wrote the file numbers on small pieces of paper and paper-clipped the appropriate file number at the beginning of the documents for the file. The files identified are as follows:

File 7571 goes from page 1 to page 53; there is a notation on the file cover to "Fyle with 3138"

File 8132 appears to consist of pages 54 to 119

File 8402 consists of pages 120 to 132; there is a notation to see 8622

File 8496 consists of pages 134 to 263

File 9804, despite the note on the cover of the volume, does not appear be in this volume. File 20242, consists of pages 264 to 398, as well as a copy of a letter from Sproat, the original of which was misnumbered.

The original volume is in quite poor condition. While some pages of text remain together, this is by virture of the inner binding of these pages. All pages have come loose from the outer suede spine, which is torn in places. The Minutes of decision taken from this volume were cut, glued, taped and/or stapled. These Minutes have been reconstructed as far as possible, but in some cases it was not possible to remove glued sections of text without employing delicate conservation techniques. Virtually all the excised pages have been located and re-constructed.

Unlike O'Reilly's work, the JIRC did not provide a "field minute" summarizing their interaction with the Indians prior to allotting the reserves. Only a covering letter enclosing the Minutes of decision and possibly sketches, was provided. It would appear that it was the practice of this commission to submit more detailed reports in separate correspondence which is not included in this volume, but can, perhaps, be located in RG10.

Pagination is confusing at times as there is more than one page number or, there is no page number. Smaller pages were not included in the overall pagination of the volume. These pages, when cited, will be identified with a letter following them (eg. 21a). Each set of Minutes of decision often had its own internal numbering system. But the numbers used for the index are those which pertain to the numbering of the overall volume. In the original, these were written in a green pencil and are found at the center of the page.

Much correspondence related to expenses of commission, especially transportation (mules). This

correspondence is not included in the main table index, but can be found in the subject index. Many of these pages are small and unnumbered in the original and have been left unnumbered in the copy. It becomes clear this Commission was always in need of funds and mules.

Like Sproat and O'Reilly's work, it would seem that copies were made of some of the sets of Minutes of decision. These were not put into a large volume, but were loose additional sets. Where these additional sets were held, or by whom, is not known. The additional sets which have been located have been organized to follow the order in which they are found in the bound book. The copies of the additional sets, or "Third Copies", have been placed at the end of the volume.

In some instances, pages are still missing from the original volume, but have been found in an additional copy. If it has been possible to locate a missing original page in the "Third Copy" and determine what its page number would have been in the original, this information has been included in the table citing what would have been the original page. The symbol † indicates that the page is known, the original document is missing, but a copy can be found in the additional material.

Virtually all of the Minutes of decision related to the work of the Joint Indian Reserve Commission can be found in the provincial collection of material, however, a comparative analysis of the two sets has not been possible. Cross-references to the provincial set are made only occasionally, often when the provincial set has been noted to contain material not located in the federal set. Two other sources are also cited in relation to the work of the JIRC: the Papers on the Indian Land Question (PILQ) and the letter from J.A.J. McKenna to Premier McBride in July 1912 (source: BCARS, GR 441, Vol. 149, File 1). Both these sources relate to identification of colonial reserves.

This volume does not contain many sketches, however, sketches can be found in the surveyor's book, volume 16/1 for the material at pages 150-263.

The identification of reserves and Indian groups in this volume is different from other volumes. While every attempt has been made to identify the original groups as cited in the volume, on occasion this practice has not been followed as the group identified is so anamolous from the current group.

Many pages in this book have no page numbers. Page numbers have been assigned to these blank pages so that the order of the book can be maintained. Any assigned page number appears in () at the right hand corner of the top of the page.

Finally, it is unclear why the last letter of the volume was numbered "340" to "342". This letter is clearly the letter referred to in his transmittal letter. How and why it came to have these page numbers is not known.

### People of Note

Alexander Caufield Anderson Indians identified by the JIRC Archibald McKinley Israel Wood Powell Gilbert Malcolm Sproat Lawrence Vankoughnet Dominion of Canada Commissioner

For complete list see Additional Subjects
Province of B.C. Commissioner
Indian Superintendent, B.C.
Joint Reserve Commissioner
Deputy Superintendent General, Indian Affairs,
Ottawa

<sup>&</sup>lt;sup>1</sup> This title indicates that Sproat was the Commissioner agreed upon by both the Dominion and Provincial Governments.

Items loca	ted in the Indian Land Registi	rv
pp. 60-119	ILR #15135	Minutes of Decision, Victoria Superintendency,
• •		Joint Reserve Commission, ("Third Copy")
pp. 124-32	ILR #13329	Minutes of Decision, Sooke and Beecher Bay, Joint
		Reserve Commission (Original and "Third Copy")
pp. 140-14	8 ILR #15215	Minutes of Decision, Musqueam, Squamish and
150 26	T D #1022 1	Burrard, Joint Indian Reserve Commission
pp. 150-263	3 ILR #1023-1	Minutes of Decision, Fraser & Victoria
		Superintendencies, Joint Indian Reserve Commission
pp. 168-72	ILR #X13353	M.O.D., Deadman's Creek, Deadman's Creek
pp. 100-72	ILIC WATSSSS	(currently Skeetchestn)
pp. 212-16	(pt) ILR #X13062	M.O.D., Okanagan 1, Okanagan
pp. 258-62	ILR #1185-7	M.O.D., Esquimalt 1, Esquimalt
11		(N.B.: A copy of this Minute of decision was also
		registered in the Indian Land Registry as part of ILR
		#13329 and another copy can be found in ILR
		#1023-1)
p. 270	ILR #X13586	M.O.D., Nicola Lake 1, Upper Nicola
pp. 274-76	ILR #X13578	M.O.D., Douglas Lake 3, Upper Nicola
p. 278	ILR #X13583	M.O.D., Spahomin Creek 4, Upper Nicola
p. 280	ILR #X13584	M.O.D., Chapperon Lake 5, Upper Nicola
p. 282 p. 284	ILR #X13585 ILR #X13588	M.O.D., Chapperon Creek 6, Upper Nicola
p. 284 pp. 286-88	ILR #X13588 ILR #X13581	M.O.D., Salmon Lake 7, Upper Nicola M.O.D., Commonage (Douglas Lake), Upper Nicola
p. 326	ILR #X15361	M.O.D., Soldatquo 12, Lower Nicola (currently
p. 520	1ER #3(15054	Shackan)
pp. 334-36	ILR #X15853	M.O.D., Skeikut 9, Nicomen
p. 340	ILR #X15828	M.O.D., Squianny 10, Nicomen
p. 348	ILR #X15844	M.O.D., Shoskhost 7, Nicomen
p. 350	ILR #X15831	M.O.D., Unpukpulquatum 8, Nicomen
p. 352	ILR #13362	M.O.D., Skhpowtz 4, Nicomen
p. 360	ILR #15855	M.O.D., Sleetsis 6, Nicomen
Missing pag	TAC	
pp. 7-20	M.O.D.s for the Kamloops Ind	lians, South Thompson River and Salmon Arm
PP. / 20		Thompson or Neskahnlith Indians; and, Indians at the
		ges have been removed from original
pp. 62-80	M.O.D.s for the Squamish Ind	ians, reserves 6 through 27; Sechelt Indians, reserves
,	1 and 2 (part of p. 80)	
p. 86	Indians	ykulkum) and Sechelt Lands 15 (Tsooahdie), Sechelt
p. 94	M.O.D., Qualicum, Qualicum	
p. 100	M.O.D.s, Halalt Island 1, Hala	
pp. 126-30		Graveyard 3, Graveyard 4, Sooke Indians (part of p.
224.26		ng signatures of three Commissioners
pp. 234-36	M.O.D., Penticton 1, Penticton	
pp. 322-24	M.O.D., Shackan 11, Lower N M.O.D., Kloklowuck 7, Cook's	
p. 362	wi.O.D., KIOKIOWHCK /, COOK	2 TOTA

## Cross-Reference to the Provincial Collection

Binder 3, Correspondence Nos. 368/79, 369/79 correlate to pp. 3-23
Binder 1, Correspondence Nos. 1351/77, 1352/77 correlate to pp. 56-119
Binder 1, Correspondence Nos. 1353/77, 1355/77 correlate to pp. 124-132
Binder 1, Correspondence Nos. 1590/77, 1591/77 correlate to pp. 136-149a
Binder 2, Correspondence Nos. 1084/78, 1081/78 correlate to pp. 150-262
Binder 4, Correspondence Nos. 268/80, 269/80 correlate to pp. 264-399

## ANNOTATED INDEX Volume 3

M.O.D. is an abbreviation for Minute of Decision.

Reserve names are current spellings and current numbers, unless the reserve no longer exists. Band/Tribe names are as they appear within the volume.

w/encl indicates there were enclosures contained with the correspondence.

† indicates that the original page is missing, but it has been determined that this is the page upon which this information would be found. A copy of the page can usually be found in the "Third Copy".

PILO refers to Papers on the Indian Land Question, also known as the "Yellow Book"

DATE mm dd yyyy	RESERVE	BAND/TRIBE	AUTHOR/ SURVEYOR	TYPE DOC	PAGE
03 26 1879		North Thompson, Kamloops, et al	Sproat <sup>2</sup>	Letter & M.O.D.	3-23
07 05 1877	Commonage	North Thompson & Canoe Lake <sup>3</sup>	Sproat	M.O.D.	5
07 05 1877	Canoe Lake	North Thompson & Canoe Lake	Sproat	M.O.D.	5
11 16 1877	Osoyoos 1	Osoyoos <sup>4</sup>	Sproat	M.O.D.	21
11 16 1877	Dog Lake 2 <sup>5</sup>	Osoyoos	Sproat	M.O.D.	21-23
03 15 1879	Osoyoos 1	Osoyoos	Sproat <sup>6</sup>	Letter	25-28
03 27 1877		General <sup>7</sup>	Unknown	Draft Letter	30-31

<sup>&</sup>lt;sup>2</sup> Sproat states he is enclosing his Minutes of decision which will be as a supplement to the work of the Joint Indian Reserve Commission (JIRC) in 1877. These Minutes appear to have the same dates as the allotments of the JIRC. Most of Sproat's Minutes have been removed from the original volume (pages 7-20; remainders of 7 pages are left in the well of the binding). These documents have not been located. The original MODs of the JIRC can be found later in this volume. There is also a copy in vl. 1 and in the provincial set. The dates for the Minutes of decision have been taken from the other correspondence. The Minutes of decision included in this group were for the North Thompson, Kamloops, South Thompson River and Salmon Arm (Great Shuswap Lake), South Thompson or Neskonlith Indians and Indians at the Head of Okanagan Lake. The North Thompson Indians are currently identified as Simpcw First Nation. [See pp. 150-262, this volume; vl. 1, pp. 92-107; vl. 2, pp. 116-123; NRCan Schedule (2005), p. 92; Provincial Collection, Binder 3, Corr. Nos. 368/79 & 369/79]

<sup>&</sup>lt;sup>3</sup> It would appear that the "Canoe Lake" Indians are part of the North Thompson group. The location of the "Canoe Lake" as identified by the JIRC is not known. Sproat states that the North Thompson and Canoe Lake Indians agreed to have reserves in common, but it has not been possible to visit the "old Indian allotment at Canoe Lake...". [See pp. 154-60, this volume; 1943 Schedule, pp. 30-31; Provincial Collection, Binder 3, Corr. Nos. 369/79, 368/79]

<sup>&</sup>lt;sup>4</sup> Sproat discusses requests by settlers and Indians for amendments to a JIRC decision. The decision is dated the "16th and 21st Nov. 1877, Reviewed 9th Oct. 1879." There are two sets of page numbers: the page number in the corner is the is the original number for the pages in the enclosure; the number at the middle of the page is the overall number for the volume and it is what is relied upon. [See p. 248, this volume; Letterbook 3, pp. 152-161, esp. pp. 154, 160; 1943 Schedule, p. 109; NRCan Schedule (2005), p. 62; CLSRBC 232]

<sup>&</sup>lt;sup>5</sup> This reserve was cut-off in 1913 by the McKenna-McBride Commission. [See pp. 248-50, this volume; 1943 Schedule, p. 110; NRCan Schedule (2005), p. 62]

<sup>&</sup>lt;sup>6</sup> Sproat notes an error in identifying two townships in the original Osoyoos allotment. It appears that Anderson's son was the "copyist" who made the error, which was found in Mr. Lenihan's copy and ultimately in the copy sent to the Provincial government. The last page of this letter contains a expense claim by Alexander C. Anderson regarding this issue.

<sup>&</sup>lt;sup>7</sup> This is an unsigned draft letter to Alexander C. Anderson. It touches upon the expectation of receiving a report and maps from the Commission and expenditures of the Commission.

DATE mm dd yyyy	RESERVE	BAND/TRIBE	AUTHOR/ SURVEYOR	TYPE DOC	PAGE
03 05 1877	Songhees 1	Songhees <sup>8</sup>	Anderson	Letter	32-40
01 17 1877		Chemainus <sup>9</sup>	Anderson	Letter [w/encl]	42-53
01 07 1877	Tsussie 6 <sup>10</sup>	Penelakut	ЛRC	Letter [copy]	50-53
05 16 1877	Survey	General <sup>11</sup>	Unknown	Draft Letter	54
04 26 1877		Comox, Squamish, Sechelt, Qualicum, Nanoose, Nanaimo, Halalt, Lyackson, Penelakut, Chemainus, Cowichan, Saanich	JIRC <sup>12</sup>	Letter & M.O.D.	56-119
04 26 1877	Survey	General	JIRC	Letter	56
11 00 1876			ЛRC	Authority	60-62
11 27 1876		Squamish	JIRC	M.O.D.	62†-76†
11 27 1876	Skowishin 7	Squamish	ЛRC	M.O.D.	62†
11 27 1876	Chuckchuck 8 <sup>13</sup>	Squamish	JIRC	M.O.D.	62-64†
11 27 1876	Poyam 9 <sup>14</sup>	Squamish	JIRC	M.O.D.	64†
11 27 1876	Skowishin Graveyard 10	Squamish	JIRC	M.O.D.	64†
11 27 1876	Cheakamus 11	Squarnish	JIRC	M.O.D.	64-66†
11 27 1876	Yookwitz 12	Squamish	JIRC	M.O.D.	66†

<sup>8</sup> Although not specifically identified by name, Anderson writes of "negotiating with the Natives resident on the Reserve immediately adjacent to Victoria, with the view of endeavouring to get their consent to an exchange of their present location for one at a greater distance from the town ..."

<sup>&</sup>lt;sup>9</sup> This letter originates at "Horse-shoe Bay, Chemainus B.C.". The enclosure, which is signed by all three Commissioners, identifies the Penalakut Indians specifically, but also implies that the JRC has met with "other tribes" of the "Chemainus tribe" (p.51). Mention is also made of the "suspension ... of certain clauses of the Indian Act" (p. 42). The clauses are not specifically identified. The use of the gunboat "Rocket" is also touched upon (p. 44-46).

<sup>&</sup>lt;sup>10</sup> It is likely that the fishery referred to is what is now this reserve. This letter is signed by all three Commissioners.

<sup>&</sup>lt;sup>11</sup> This draft letter notes the receipt of the Minutes of decision and sketches related to the Victoria Superintendency. From the notations on this letter and following notes, it seems the sketches went missing. There are very faint pencil notations on the original which are very difficult to read.

This letter is signed by all three commissioners. They note that Mr. Anderson sent the sketches related to the Minutes on March 21, thus contradicting the statement at the end of the Minutes of decision which indicates that the sketches accompanied the Minutes (p. 118). It would seem that this set of Minutes of decision was originally placed in file 8132. There are additional notations to see "fyles" 7936 and 3138. Most of the Minutes originally enclosed with this letter have been located; some, however, have not. The originals of pages 62 to the top of page 80, which deal with the allotments to the Squamish Indians (reserves 7 through 27) and the first two reserves of the Sechelt Indians have not been located, however, another complete copy of this set of Minutes was located. The copy appears to be almost an exact duplicate of the original and the missing material is within this "Third Copy". The symbol † indicates the corresponding page can be found in the "Third Copy". This "Third Copy" has been placed at the end of the volume. The provincial set of Minutes does include some sketches, but it is not known if the provincial set has all the "accompanying" sketches. This "Third Copy" was registered in the Indian Land Registry as: ILR #15135, Minutes of decision, Victoria Superintendency, Joint Reserve Commission. [See "Third Copy" #1, at the end of the volume, pp. 2-11; Provincial Collection, Binder 1, Corr. Nos. 1351/77, 1352/77]

<sup>&</sup>lt;sup>13</sup> The Commissioners note that the village is abandoned and the Indians did not wish to retain it, thus, only the graveyard was reserved. [See 1943 Schedule, p. 168]

<sup>14</sup> This reserve was a graveyard; the village was said to be abandoned.

DATE mm dd yyyy	RESERVE	BAND/TRIBE	AUTHOR/ SURVEYOR	TYPE DOC	PAGE
11 27 1876	Waiwakum 14	Squamish	JIRC	M.O.D.	66-68†
11 27 1876	Aikwucks 15	Squamish	JIRC	M.O.D.	66-68†
11 27 1876	Poquiosin & Skamain 1315	Squamish	JIRC_	M.O.D.	68†
11 27 1876	Seaichem 16	Squamish	JIRC	M.O.D.	68-70†
11 27 1876	Kowtain 17	Squamish	JIRC	M.O.D.	70†
11 27 1876	Yekwaupsum 18	Squamish	JIRC	M.O.D.	72†
11 27 1876	Yekwaupsum 19 <sup>16</sup>	Squamish	JIRC	M.O.D.	72†
11 27 1876	Mamaquum Island 20 <sup>17</sup>	Squamish	ЛRC	M.O.D.	72†
11 27 1876	Squamish Island 21 <sup>18</sup>	Squamish	ЛRC	M.O.D.	72-74†
11 27 1876	Skulwailum 22 <sup>19</sup>	Squamish	JIRC	M.O.D.	74†
11 27 1876	Ahtsam 23 <sup>20</sup>	Squamish	ЛRC	M.O.D.	74†
11 27 1876	Stawamus 24	Squamish	ЛRC	M.O.D.	74†
11 28 1876	Kaikalahun 25	Squamish	JIRC	M.O.D.	76†
11 28 1876	Chekwelp 26	Squamish	JIRC	M.O.D.	76†
11 28 1876	Schaltuuch 27 <sup>21</sup>	Squamish	ЛRC	M.O.D.	76†
12 07 1876		Sechelt <sup>22</sup>	ЛRС	M.O.D.	78†-90
12 07 1876	Sechelt Lands 1 <sup>23</sup>	Sechelt	JIRC	M.O.D.	78†
12 07 1876	Sechelt Lands 2 <sup>24</sup>	Sechelt	JIRC	M.O.D.	78-80†
12 07 1876	Sechelt Lands 325	Sechelt	JRC	M.O.D.	80

<sup>15</sup> There is a note which states: "The above three reserves subject to any existing rights of timber leases." It is unclear if this includes Yookwitz 12 or not.

<sup>16</sup> This reserve was a graveyard.

<sup>&</sup>lt;sup>17</sup> This reserve was sold in 1914. [See NRCan Schedule (2005), p. 67]

<sup>&</sup>lt;sup>18</sup> This reserve was sold in 1914. Interestingly, there was a writing error on this allotment and all three commissioners initialled the correction. [See 1943 Schedule, p. 59; NRCan Schedule (2005), p. 67]

<sup>19</sup> This reserve was sold in 1914. [See NRCan Schedule (2005), p. 67]

<sup>&</sup>lt;sup>20</sup> This reserve was sold in 1914. [See NRCan Schedule (2005), p. 67]

<sup>&</sup>lt;sup>21</sup> This reserve was a graveyard/burial ground. It was also known as Chekwelp 27, Burial Ground 27, Shelter Island 27. [See 1943 Schedule, p. 170; NRCan Schedule (2005), p. 67]

There is no sketch included with the Minutes of decision. A sketch was located in the provincial collection as an enclosure to a reporting letter from the Commissioners. [See Provincial Collection, Binder 1, Corr. No. 3138/76, p. 8]

<sup>&</sup>lt;sup>23</sup> This reserve was originally known as Tsawcome 1. [See 1943 Schedule p. 162; NRCan Schedule (2005), p. 64]

<sup>&</sup>lt;sup>24</sup> Originally known as Sechelt 2 or Seschelt 2. [See 1943 Schedule, p. 162; NRCan Schedule (2005), p. 64]

<sup>&</sup>lt;sup>25</sup> Originally known as Sway-calse, or Swaycalse 3. [See 1943 Schedule, p. 162; NRCan Schedule (2005), p. 64; Provincial Collection, Binder 1, Corr. No. 3138/76, p. 8]

DATE mm dd yyyy	RESERVE	BAND/TRIBE	AUTHOR/ SURVEYOR	TYPE DOC	PAGE
12 07 1876	Sechelt Lands 4 <sup>26</sup>	Sechelt	ЛRC	M.O.D.	80
12 07 1876	Sechelt Lands 5 <sup>27</sup>	Sechelt	ЛRC	M.O.D.	80
12 07 1876	Sechelt Lands 8 <sup>28</sup>	Sechelt	ЛПС	M.O.D.	82
12 07 1876	Sechelt Lands 6	Sechelt	ЛRC	M.O.D.	82
12 07 1876	Sechelt Lands 7	Sechelt	JIRC	M.O.D.	82
12 07 1876	Sechelt Lands 9 <sup>29</sup>	Sechelt	JIRC	M.O.D.	82
12 07 1876	Sechelt Lands 10 <sup>30</sup>	Sechelt	ЛRC	M.O.D.	82-84
12 07 1876	Sechelt Lands 11 <sup>31</sup>	Sechelt	ЛRC	M.O.D.	84
12 07 1876	Sechelt Lands 12 <sup>32</sup>	Sechelt	JIRC	M.O.D.	84
12 07 1876	Sechelt Lands 1333	Sechelt	JIRC	M.O.D.	84-86†
12 07 1876	Sechelt Lands 1434	Sechelt	ЛПС	M.O.D.	86†
12 07 1876	Sechelt Lands 1535	Sechelt	ЛRC	M.O.D.	86†
12 07 1876	Sechelt Lands 1636	Sechelt	JIRC	M.O.D.	88
12 07 1876	Sechelt Lands 17 <sup>37</sup>	Sechelt	JIRC	M.O.D.	88
12 07 1876	Sechelt Lands 18 <sup>38</sup>	Sechelt	JIRC	M.O.D.	88-90

\_

<sup>&</sup>lt;sup>26</sup> Originally known as Oalthkyim 4. [See 1943 Schedule, p. 162; NRCan Schedule (2005), p. 64]

<sup>&</sup>lt;sup>27</sup> Originally known as Klaath 5; this was a graveyard/burial ground. [See 1943 Schedule, p. 163; NRCan Schedule (2005), p. 64; CLSRBC 254]

This Minute of decision describes 3 separate pieces of land which became three separate reserves. These reserves were originally known as Klayekwin 8, Klayekwin 6 and Klayekwin 7, respectively. On surveyor Edward Mohun's sketch of 1881, these reserves are identified as Klayekwim III, II and I, respectively. [See 1943 Schedule p. 163; NRCan Schedule (2005), p. 64; CLSRBC 254]

<sup>&</sup>lt;sup>29</sup> Originally known as Chikwat 9. This reserve was a fishing station. [See 1943 Schedule, p. 163; NRCan Schedule (2005), p. 64]

<sup>&</sup>lt;sup>30</sup> Originally known as Tchahchelailthtenum 10. [See 1943 Schedule, p. 163; NRCan Schedule (2005), p. 64]

<sup>31</sup> Originally known as Hunaechin 11. [See 1943 Schedule, p. 163; NRCan Schedule (2005), p. 64]

<sup>32</sup> Originally known as Swaywelat 12. [See 1943 Schedule, p. 163; NRCan Schedule (2005), p. 64]

Originally known as Chelohsin 13. [See "Third Copy" pp. 13-14; 1943 Schedule, p. 163; NRCan Schedule (2005), p. 64]

Originally known as Paykulkum 14. The JIRC note that it is known as Pey-kulk-hum or Klae-kulk-hum. There was a transcription error in the description of the reserve. This error was initialled by all three commissioners. [See 1943 Schedule, p. 164; NRCan Schedule (2005), p. 64]

<sup>35</sup> Originally known as Tsooahdie 15. [See 1943 Schedule, p. 164; NRCan Schedule (2005), p. 64]

<sup>&</sup>lt;sup>36</sup> Originally known as Slayathlum 16. [See 1943 Schedule, p. 164; NRCan Schedule (2005), p. 64]

<sup>&</sup>lt;sup>37</sup> Originally known as Skwawkweehm, or Skwaw-kwe-ehm, 17. [See 1943 Schedule, p. 163; NRCan Schedule (2005), p. 64]

Originally known as Smeshalim 18. This Minute of decision originally went onto the top of page 90, however, at some point the line of text from page 90 was affixed to the bottom of page 88 and it has not been possible to separate the sections. [See 1943 Schedule, p. 164; NRCan Schedule (2005), p. 64]

DATE mm dd yyyy	RESERVE	BAND/TRIBE	AUTHOR/ SURVEYOR	TYPE DOC	PAGE
12 07 1876	Sechelt Lands 1939	Sechelt	ЛПС	M.O.D.	90
12 07 1876	Sechelt Lands 2040	Sechelt	JIRC	M.O.D.	90
12 12 1876		Comox	JIRC	M.O.D.	92
12 12 1876	Comox 1 <sup>41</sup>	Comox	JIRC	M.O.D.	92
12 12 1876	Pentledge 2	Comox	JIRC	M.O.D.	92
12 12 1876	Goose Spit 3 <sup>42</sup>	Comox	ЛRC	M.O.D.	92
12 13 1876	Qualicum	Qualicum	JIRC	M.O.D.	94†
12 15 1876	Nanoose	Nanoose	JIRC	M.O.D.	96
12 20 1876		Nanaimo	JIRC	M.O.D.	98
12 20 1876	Nanaimo Town 1 <sup>43</sup>	Nanaimo	ЛRC	M.O.D.	98
12 20 1876	Nanaimo River 2	Nanaimo	JIRC	M.O.D.	98
12 20 1876	Nanaimo River 3	Nanaimo	ЛRC	M.O.D.	98
12 20 1876	Nanaimo River 4	Nanaimo	JIRC	M.O.D.	98
12 23 1876	Gabriola Island 544	Nanaimo	JRC	M.O.D.	98
12 23 1876	Ma-guala 6 <sup>45</sup>	Nanaimo	JIRC	M.O.D.	98
01 18 1877		Halalt	JIRC	M.O.D.	100
01 18 1877	Halalt Island 1	Halalt <sup>46</sup>	JIRC	M.O.D.	100
01 18 1877	Halalt 2 <sup>47</sup>	Halalt	ЛRC	M.O.D.	100

Originally known as Suahbin 19. Although originally said to be located on the south east corner or Pender Harbour, this reserve is currently located just outside Pender Harbour on the north side. [See 1943 Schedule, p. 164; NRCan Schedule (2005), p. 64; CLSRBC 254]

<sup>&</sup>lt;sup>40</sup> The description of this reserve is quite vague. It appears to conform in location with what is currently known as Sechelt Lands 20a, originally known as Sallahlus 20a or Sallahlus 2. The size of the allotment, however, conforms more with what is known as Sechelt Lands 20, originally known as Sallahlus 20 or Sallahlus 1. Both reserves allotments are attributed to the JIRC, although only one area is described in this allotment. [See 1943 Schedule, p. 164; NRCan Schedule (2005), p. 64; CLSRBC 254]

<sup>&</sup>lt;sup>41</sup> This reserve is described as the "Original Reserve", however, this area appears not to have been a colonial allotment, nor was it part of a Douglas treaty area. Neither was this area identified by J.A.J. McKenna in 1912 as having been omitted by the B.C. government's list of reserves. The term "original reserve" would seem to identify the village site and a surrounding area, which was considered by the local non-Indian community to be a "reserve". [See McKenna Letter, July 1912, Ex. A.]

<sup>&</sup>lt;sup>42</sup> Originally known as Graveyard 3. [See 1943 Schedule, p. 36; NRCan Schedule (2005), p. 43]

<sup>&</sup>lt;sup>43</sup> The Nanaimo Indians are currently known as Smuneymuxw First Nation. The JIRC confirms the "three existing Reserves", which were colonial reserves. [See 1943 Schedule pp. 20-21; PILQ, p. 104; NRCan Schedule (2005), pp. 66, 91]

<sup>&</sup>lt;sup>44</sup> Also known as Fishing Station 5. The "Third Copy" version of this allotment contains an error, which was corrected and initialled by all three members of the JIRC. [See "Third Copy" #1, at the end of this volume, p. 20; 1943 Schedule, p. 21; NRCan Schedule (2005), p. 66]

<sup>&</sup>lt;sup>45</sup> This reserve was a graveyard. [See 1943 Schedule, p. 21; NRCan Schedule (2005), p. 66]

This reserve was a colonial reserve. [See 1943 Schedule, p. 17; PILO, p. 104]

<sup>&</sup>lt;sup>47</sup> 100 acres of this reserve is stated to be part of an "original Reserve", to which 200 acres is added.

DATE mm dd yyyy	RESERVE	BAND/TRIBE	AUTHOR/ SURVEYOR	TYPE DOC	PAGE
01 18 1877	Lyackson 3	Lyackson <sup>48</sup>	ЛRC	M.O.D.	102
01 18 1877		Lyackson	JIRC	M.O.D.	102-04
01 18 1877	Shingle Point 4	Lyackson	JIRC	M.O.D.	102
01 18 1877	Portier Pass 549	Lyackson	ЛRC	M.O.D.	104
01 18 1877		Penelakut	ЛRC	M.O.D.	106
01 18 1877	Tsussie 6 <sup>50</sup>	Penelakut	ЛRC	M.O.D.	106
01 18 1877	Kuper Island 7	Penelakut	JIRC	M.O.D.	106
01 18 1877	Tent Island 8	Penelakut	ЛRC	M.O.D.	106
01 18 1877	Galiano Island 9 <sup>51</sup>	Penelakut	ЛRC	M.O.D.	106
01 18 1877		Chemainus	JIRC	M.O.D.	108
01 18 1877	Say-la-quas 10 <sup>52</sup>	Chemainus	JIRC	M.O.D.	108
01 18 1877	Squaw-hay-one 11 <sup>53</sup>	Chemainus	JIRC	M.O.D.	108
01 18 1877	Oyster Bay 12 <sup>54</sup>	Chemainus	ЛКС	M.O.D.	108
01 18 1877	Chemainus 13	Chemainus	ЛRC	M.O.D.	108
02 17 1877		Cowichan	ЛRC	M.O.D.	110-12
02 17 1877		Cowichan <sup>55</sup>	JIRC	M.O.D.	110-12

<sup>48</sup> The JIRC note that these Indians live on "Valdez Island", which is part of the Gulf Islands between Vancouver Island and the mainland, but the name is currently spelled Valdes. This reserve was also known as Valdez 3. [See vl. 2, pp. 47-48; 1943 Schedule, p. 17; NRCan Schedule (2005), p. 56]

<sup>&</sup>lt;sup>49</sup> This reserve was a fishing station.

<sup>&</sup>lt;sup>50</sup> This reserve was a colonial reserve. It was a fishing station. It was also known as Bonsall Creek. The JIRC identified the reserves currently held by the Penelakuts as being for the "Yonkulahs and Lamalchas and Penelakuts Tribe". [See 1943 Schedule, p. 17; PILQ, p. 104]

<sup>&</sup>lt;sup>51</sup> This reserve was also known as Fishing Station 9 and Cowichan Gap 9. [See 1943 Schedule, p. 18; NRCan Schedule (2005), p. 62]

<sup>52</sup> This reserve was also known as Fishing Station 10. The JIRC identify the Indians as "Chemainis Bay and Sickameen Tribe".

<sup>&</sup>lt;sup>53</sup> Also known as Fishing Station 11. [See 1943 Schedule, p. 18; NRCan Schedule (2005), p. 43]

Also known as Oyster Harbour 12. This reserve was allotted "subject to the rights (if any) of Mr. R. Hughes." This reserve was cut-off by the McKenna-McBride Commission July 14, 1913. The cut-off claim was resolved in June 1984. [See Third Copy #1, p. 25, this volume; 1943 Schedule, p. 18; NRCan Schedule (2005), p. 43]

<sup>55</sup> The Cowichan Indians are currently known as the Cowichan Tribes. Portions of the land designated for the Cowichan were colonial reserves. The descriptions for the reserves for Cowichan are given in given in ranges and sections. The description found on p. 110 appears to be the confirmation of the colonial reserve. The description at the end of p. 110 and p. 112 represents additional allotments by the JIRC. Some of the additional lands identified on p. 112 were subsequently surrendered. Although the sketches are not included in the federal collection, some are contained in the Provincial Collection. [See vl. 20, pp. 199-199a; 1943 Schedule, pp. 18-19; NRCan Schedule (2005), p. 44; PILQ, pp. 104,106; CLSRBC 240; Provincial Collection, Binder 1, Corr. No. 1352/77 (pp. 26-27, Map 5, 7); Binder 11, Corr. No. 4017/93]

DATE mm dd yyyy	RESERVE	BAND/TRIBE	AUTHOR/ SURVEYOR	TYPE DOC	PAGE
02 17 1877	Cowichan 1	Cowichan <sup>56</sup>	JIRC	M.O.D.	110-12
02 17 1877	Theik 2 <sup>57</sup>	Cowichan	JIRC	M.O.D.	110
02 17 1877	Kil-pah-las 3 <sup>58</sup>	Cowichan	ЛRC	M.O.D.	110
02 17 1877	Graveyard <sup>59</sup>	Cowichan	ЛRC	M.O.D.	112
02 17 1877	Tsart-lam 5 <sup>60</sup>	Cowichan	ЛПС	M.O.D.	112
02 17 1877	Kakalatza 661	Cowichan	JIRC	M.O.D.	112
02 17 1877	Skutz 7 <sup>62</sup>	Cowichan	JIRC	M.O.D.	112
02 17 1877	Skutz 8 <sup>63</sup>	Cowichan	JIRC	M.O.D.	112
03 03 1877	Est-Patrolas 464	Cowichan	ЛRC	M.O.D.	112
03 03 1877		Tsartlip/ Saanich	ЛRС	M.O.D.	114,116, 118
03 03 1877		Tsawout/ Saanich	JIRC	M.O.D.	114,116, 118
03 03 1877		Pauquachin/ Saanich	JIRC	M.O.D.	114-16 116-18
03 03 1877		Tseycum/ Saanich	JIRC	M.O.D.	114,116 118

The description for what encompasses Cowichan 1 is found on pages 110 and 112: on 110 is the confirmation of the colonial reserve while the information on at the end of page 110 and on 112 represents additional allotments by the JIRC. This is further complicated by the fact that some sections in the additional allotment on page 112 were surrendered. There is a marginal notation to this effect. [See 1943 Schedule, pp. 18-19; NRCan Schedule (2005), p. 44; PILQ, pp. 104,106; CLSRBC 240]

<sup>&</sup>lt;sup>57</sup> This reserve was a colonial reserve. The description for Theik 2 is interspersed with the description of Cowichan 1. This reserve was also known as Cowichan Bay 2. [See 1943 Schedule, p. 19; NRCan Schedule (2005), p. 44; PILQ, p. 104]

<sup>&</sup>lt;sup>58</sup> This reserve was colonial reserve. It was also known as Cowichan Bay 3. [See 1943 Schedule, p. 19; NRCan Schedule (2005) p. 44]

<sup>&</sup>lt;sup>59</sup> Although this graveyard is allotted as a reserve, it appears not to have been included in the original survey of the reserve and it appears to remain outside the reserve boundaries today. [See CLSRBC 240]

This reserve was a fishing station. It was also known as River Bottom 5 and was held by an Indian named Quilt-lahnuck. [See 1943 Schedule, p. 19; NRCan Schedule (2005), p. 44; Provincial Collection, Binder 1, Corr. No. 1352/77, map 5]

<sup>&</sup>lt;sup>61</sup> This reserve was a fishing station. It was also known as River Bottom 6. It was apparently held by a Cowichan Indian named Kakalutza. [See 1943 Schedule, p. 19; NRCan Schedule (2005), p. 44; Provincial Collection, Binder I, Corr. No. 1352, map 5]

<sup>&</sup>lt;sup>62</sup> This reserve was a fishing station. This reserve was also known as George's station. It was apparently held by a Cowichan Indian named George. [See 1943 Schedule, p. 19; NRCan Schedule (2005), p. 44; Provincial Collection, Binder 1, Corr. No. 1352/77, map 5]

<sup>&</sup>lt;sup>63</sup> The JIRC allotted five fishing stations. It would appear that this one reserve, which spans both sides of the river, encompassed two fishing stations. This reserve was also known as Falls 8. The fishing stations were apparently held by Cowichan Indians named Thomas and Swulaston. [See 1943 Schedule p. 20; NRCan Schedule (2005), p. 44; CLSRBC 240; Provincial Collection, Binder 1, Corr. No. 1352/77, map 5]

This reserve was also known as Rogers Lake 4. The description of this reserve is: "R.V, S. 19." [See 1943 Schedule, p. 19; NRCan Schedule (2005), p. 44]

DATE mm dd yyyy	RESERVE	BAND/TRIBE	AUTHOR/ SURVEYOR	TYPE DOC	PAGE
03 03 1877		Malahat/ Saanich	JIRC	M.O.D.	116,118
03 03 1877	South Saanich 165	Tsartlip/ Saanich	JIRC	M.O.D.	114
03 03 1877	East Saanich 266	Tsawout/ Saanich	ЛRC	M.O.D.	114
03 03 1877	Cole Bay 3 <sup>67</sup>	Pauquachin/ Saanich	JRC	M.O.D.	114-16
03 03 1877	Union Bay 4 <sup>68</sup>	Tseycum/ Saanich	лкс	M.O.D.	114
03 03 1877	Fulford Harbour 569	Tsawout/ Saanich	ЛRC	M.O.D.	114
03 03 1877	Mayne Island 6 <sup>70</sup>	Tsartlip/ Saanich	ЛПС	M.O.D.	114
03 03 1877	Saturna Island 771	Tsawout & Tseycum/ Saanich	MRC	M.O.D.	114
03 03 1877	Pender Island 8	Tsawout & Tseycum/ Saanich	JIRC	M.O.D.	114
03 03 1877	Bare Island 9	Tsawout & Tseycum/ Saanich	JIRC	M.O.D.	116
03 03 1877	Senanus Island 10	Tsartlip/ Saanich	ЛRС	M.O.D.	116
03 03 1877	Malahat 11 <sup>72</sup>	Malahat/ Saanich	ЛПС	M.O.D.	116
03 03 1877	Hatch Point 12 <sup>73</sup>	Pauquachin/ Saanich	JIRC	M.O.D.	116-18

The JIRC identify this group generally as Saanich Indians, although the reserves are currently held by the Tsawout, Tseycum, Tsartlip and Pauquachin Indians. This reserve was a colonial reserve. It was also known as Brentwood Bay 1, Tsarlip 1 and Chowlulf 1 and Chawlip. [See 1943 Schedule p. 21; NRCan Schedule (2005), pp. 72, 95; PILQ, p. 104]

This reserve was a colonial reserve. It was also known as Saanichton 2, Tetaihit 2, and Tsawout 2. [See 1943 Schedule p. 22; NRCan Schedule p. 72, 95; PILQ, p. 104]

<sup>&</sup>lt;sup>67</sup> This reserve was a colonial reserve. It was also known as Panquotsin 3. The description for this reserve begins on p. 114, but an addition is to this reserve is found on p. 116, just before the description for the "Malahut". [See 1943 Schedule p. 22; NRCan Schedule (2005), pp. 62, 95; PILQ p. 104]

<sup>&</sup>lt;sup>68</sup> This reserve was a colonial reserve. It was also known as Patricia Bay 4. [See 1943 Schedule, p. 22; NRCan Schedule (2005), pp. 72, 95; PILQ, p. 104]

<sup>&</sup>lt;sup>69</sup> This reserve was also known as Saltspring Island 5. [See 1943 Schedule, p. 22; NRCan Schedule (2005), pp. 72, 95]

This reserve was also known as Active Pass 6. [See 1943 Schedule, p. 22; NRCan Schedule (2005), pp. 72, 95]

<sup>&</sup>lt;sup>71</sup> This reserve and reserve nos. 8 and 9 are currently jointly held by the Tsawout and Tseycum Indians. [See 1943 Schedule, p. 22, NRCan Schedule (2005), pp. 72, 95, 103]

The JIRC identified this reserve as the "Malahut reserve". [See 1943 Schedule, p. 23; NRCan Schedule (2005), pp. 57, 95; CLSRBC 237]

<sup>&</sup>lt;sup>73</sup> This reserve was a fishing station. The JTRC description includes Section 10, but the description in the 1943 Schedule does not. It appears that, upon survey, this section was excluded. [See 1943 Schedule, p. 23; NRCan Schedule (2005), pp. 62, 95; CLSRBC 237]

DATE mm dd yyyy	RESERVE	BAND/TRIBE	AUTHOR/ SURVEYOR	TYPE DOC	PAGE
03 03 1877	Goldstream 13 <sup>74</sup>	Tsawout et al/ Saanich	JIRC	M.O.D.	118
08 04 1877		General	Anderson <sup>75</sup>	Letter [extract]	120
06 11 1877		Sooke <sup>76</sup>	JIRC	Draft Letter	122
06 11 1877		Becher Bay	JIRC	Draft Letter	122
06 11 1877		Becher Bay, Sooke, Esquimalt	JIRC <sup>77</sup>	Letter, M.O.D. & Sketch	124-32
06 11 1877			ЛRC	Authority	126'
06 11 1877	T'souke 1 <sup>78</sup>	Sooke	JIRC	M.O.D.	128†
06 11 1877	T'souke 2	Sooke	JIRC	M.O.D.	128†
06 11 1877	Graveyard 3 <sup>79</sup>	Sooke	JIRC	M.O.D.	128†
06 11 1877	Graveyard 480	Sooke	ЛRC	M.O.D.	128†
06 11 1877	Becher Bay 1	Becher Bay <sup>81</sup>	JIRC	M.O.D.	128
06 11 1877	Becher Bay 2	Becher Bay	ЛRC	M.O.D.	128
06 11 1877	Creyke Point 382	Becher Bay	ЛRC	M.O.D.	128

<sup>74</sup> This reserve is currently jointly held by the Malahat, Pauquachin, Tsartlip, Tsawout and Tseycum Indians. [See 1943 Schedule p. 23; NRCan Schedule (2005), pp. 95, 103]

There is a marginal note which states, "for first part of this letter see No. 8622...". This referred to material appears not to be in this volume. This extract touches upon the itinerary of the JIRC and the arrival of Mr. Lenihan (Indian Agent) at the JIRC camp.

<sup>&</sup>lt;sup>76</sup> This letter makes reference to Minutes of decision and sketches being enclosed, however they are not within this volume.

<sup>&</sup>lt;sup>77</sup> The JIRC do not provide any Field Minutes, only a covering letter. Sooke is currently spelled T'Sou-ke and the Becher Bay band name is spelled Beecher Bay, although the reserves are still spelled Becher. The majority of the Minutes of decision originally included with this letter have not been located, however a complete "Third Copy" was found. This "Third Copy" and some of the original Minutes of decision were registered in the Indian Land Registry as: ILR #13329, M.O.D.s, Sooke and Becher Bay Indians (Original and "Third Copy"). The covering letter notes that negotiations with Indians at Esquimalt and Victoria are incomplete. [See "Third Copy" #2, ILR No. 13329 at end of this volume; Provincial Collection, Binder 1, Corr. Nos. 1353/77, 1355/77]

<sup>&</sup>lt;sup>78</sup> The Sooke Indians are currently identified as T'sou-ke First Nation. This reserve was a colonial reserve. It was also known as Milnes Landing. [See "Third Copy" #2, ILR #13329 at the end of this volume, p. 2; 1943 Schedule, p. 23, NRCan Schedule (2005), pp. 73, 97; PILQ, p. 104]

<sup>&</sup>lt;sup>79</sup> There is a notation that this reserve was washed away prior to March 1914. [See 1943 Schedule, p. 24; NRCan Schedule (2005), p. 73]

This reserve was not allowed as there was already a Crown Grant on the land. [See 1943 Schedule, p. 24; NRCan Schedule (2005), p. 73]

This name is also spelled Beecher Bay. The original Minutes of decision and sketch for the Becher Bay reserves were registered in the Indian Land Registry as: ILR #13329, M.O.Ds. Becher Bay reserves 1 through 11. [See NRCan Schedule (2005), p. 81]

<sup>&</sup>lt;sup>82</sup> This reserve was a graveyard/burial ground. It was cut-off by the McKenna-McBride Commission in 1915. The cut-off was settled in October 1984. [See 1943 Schedule, p. 16; NRCan Schedule (2005), p. 40]

DATE mm dd yyyy	RESERVE	BAND/TRIBE	AUTHOR/ SURVEYOR	TYPE DOC	PAGE
06 11 1877	Wolf Island 483	Becher Bay	JIRC	M.O.D.	128
06 11 1877	Lamb Island 5	Becher Bay	JIRC	M.O.D.	128
06 11 1877	Fraser Island 6	Becher Bay	JIRC	M.O.D.	128
06 11 1877	Village Island 7	Becher Bay	ЛRC	M.O.D.	128
06 11 1877	Whale Island 8	Becher Bay	ЛRC	M.O.D.	128
06 11 1877	Long Neck Island 9	Becher Bay	ЛПС	M.O.D.	128
06 11 1877	Twin Island 1084	Becher Bay	JIRC	M.O.D.	128
06 11 1877	Albert Head 1185	Becher Bay	ЛRC	M.O.D.	130
06 11 1877	Becher Bay 1	Becher Bay	Mohun	Sketch	132
06 11 1877	Becher Bay 2	Becher Bay	Mohun	Sketch	132
06 11 1877	Creyke Point 3	Becher Bay	Mohun	Sketch	132
06 11 1877	Albert Head 11	Becher Bay	Mohun	Sketch	132
07 26 1877		Musqueam	Unknown	Draft Letter	134
07 26 1877		Squamish	Unknown	Draft Letter	134
06 27 1877		Musqueam <sup>86</sup>	Sproat & Anderson	Letter, M.O.D. & Sketch	136-140, 149a
06 27 1877		Squamish <sup>87</sup>	Sproat & Anderson	Letter, M.O.D. & Sketch	136-149a
06 27 1877	Survey	General	Sproat & Anderson	Letter [extract]	137-38
06 15 1877			JIRC	Authority	140

The JIRC allots "the Rocky Islets in Becher Bay." This vague description would appear to encompass reserve nos. 4 through 9, which are islets, or small islands, in Becher Bay, but not all the islets or islands in Becher Bay. Wolf Island 4 was cut-off by the McKenna-McBride Commission in 1915. The cut-off was settled in October 1984. [See 1943 Schedule, p. 16; NRCan Schedule (2005), p. 41; CLSRBC 236]

<sup>&</sup>lt;sup>84</sup> This is the reserve described by the JIRC as "opposite S1".

<sup>&</sup>lt;sup>85</sup> This reserve was surrendered and sold in 1892. [See 1943 Schedule, p. 17; NRCan Schedule (2005), p. 41; CLSRBC 236]

<sup>&</sup>lt;sup>86</sup> Sproat and Anderson state that they have enclosed "maps" of the lands assigned, however, a marginal notation by Lawrence Vankoughnet states that only one map was received, but this notation appears to have been crossed out, although it is not possible to determine when the crossing out was done. The Minutes of decision and sketch were registered in the Indian Land Registry as: ILR #15215, M.O.D.s reserves in and around Burrard Inlet, Musqueam, Squamish and Burrard Indians. The maps can be found in the provincial collection. [See p. 135a, this volume; Provincial Collection, Binder 1, Corr. Nos. 1590/77, 1591/77]

<sup>87</sup> Sproat and Anderson forward Minutes of decision and an extract from an Admiralty chart indicating the location of the reserves. The Minutes of decision cover allotments for the Musqueam and Squamish Indians. The Minutes of decision and sketch were registered in the Indian Land Registry as: ILR #15215, M.O.D.s reserves in and around Burrard Inlet, Musqueam, Squamish and Burrard Indians. [See pp. 56-62, 135a, this volume; Provincial Collection, Binder 1, Corr. Nos. 1590/77, 1591/77]

DATE mm dd yyyy	RESERVE	BAND/TRIBE	AUTHOR/ SURVEYOR	TYPE DOC	PAGE
06 15 1877	Musqueam 288	Musqueam	JIRC	M.O.D.	140
06 15 1877	Sea Island 389	Musqueam	ЛRC	M.O.D.	140
06 15 1877	Kitsilano 690	Squamish	JIRC	M.O.D.	142
06 15 1877	Capilano 5 <sup>91</sup>	Squamish	ЛRC	M.O.D.	142
06 15 1877	Mission 1 <sup>92</sup>	Squamish	JIRC	M.O.D.	144
06 15 1877	Seymour Creek 293	Squamish	JIRC	M.O.D.	144
06 15 1877	Burrard Inlet 3	Squamish <sup>94</sup>	JIRC	M.O.D.	144-46
06 15 1877	Inlailawatash 4	Squamish <sup>95</sup>	ЛRC	M.O.D.	146-48
06 15 1877	Musqueam 2	Musqueam	Mohun	Sketch <sup>96</sup>	149a
06 15 1877	Sea Island 3	Musqueam	Mohun	Sketch	149a
06 15 1877	Kitsilano 6	Squamish	Mohun	Sketch	149a
06 15 1877	Mission 1	Squamish	Mohun	Sketch	149a

This reserve was a colonial reserve. The 1943 Schedule states that this reserve is allotted by Sproat, June 30, 1879. Sproat's "allotment" is actually a reiteration of the JIRC Minute of decision. Unfortunately, Sproat dated his reiteration "10th November 1876". Where this date came from is unknown. It may be a reference to an initial allotment which was subsequently amended. The date on the JIRC Minute confirming this reserve is June 15, 1877. The Minute of decision for this reserve was previsously resgistered in the Indian Land Registry as: ILR #15215, Minutes of decision, Musqueam, Squamish and Burrard reserves. [See vl. 18, p. 268; 1943 Schedule, p. 162; NRCan Schedule (2005), p. 59; CLSRBC 241; Provincial Collection, Binder 1, Corr. No. 1590/77, 1591/77]

<sup>&</sup>lt;sup>89</sup> This reserve was also known as Musqueam 3. The Minute of decision and sketch for this reserve were registered in the Indian Land Registry as part of: ILR #15215, M.O.D., Sea Island 3, Musqueam [See vl. 18, p. 268; 1943 Schedule p. 162; NRCan Schedule (2005), p. 59]

This reserve was a colonial reserve. The JIRC confirmed and enlarged it. This reserve was a desirable piece of property and many attempts were made to acquire it from the Indians. There were two railway takings: the first June 30, 1899, 3.52 acres; the second January 16, 1902, 7 acres. The province of B.C. attempted to purchase it the reserve in 1913; this sale was quashed. Later, the Harbours Commission attempted to acquire the land; this sale/surrender was never finalized, however it is this possible surrender which was presented to, and approved of by McKenna-McBride in 1915. The actual surrender of the reserve was April 29, 1946, accepted March 4, 1947. [See McKenna-McBride Report, Vol. 1, p. 112; McKenna-McBride Report Vol. 3, p. 658; 1943 Schedule, p. 167; NRCan Schedule (2005), p. 67]

<sup>&</sup>lt;sup>91</sup> This reserve was a colonial reserve, which the JIRC enlarged. It was cut-off by McKenna-McBride May 13, 1916; this cut-off was settled December, 1983. [See 1943 Schedule p. 167; PILQ, pp. 104, 167; McKenna Letter, 1912, Ex. A, p. A. VIII]

The JIRC confirms this colonial reserve. Reference is made to an "official map". It is not known which map was being referred to; possibly it is the plan cited in the PILQ. [See 1943 Schedule, p. 166; PILQ, pp. 104, 167; McKenna Letter, 1912, Ex. A, p. A. VIII]

<sup>&</sup>lt;sup>93</sup> This reserve is identified as an "original reserve", that is a colonial reserve. It is confirmed and enlarged by the JIRC.

<sup>&</sup>lt;sup>94</sup> This reserve is currently held by the Burrard Indians. It is identified by the JIRC as an "original reserve", which they confirm and enlarge. [See 1943 Schedule, p. 166; NRCan Schedule (2005), p. 42; PILQ, pp. 104, 167; McKenna Letter, 1912, Ex. A, p. A. VIII]

This reserve is currently held by the Burrard Indians. It was also known as Indian River 4. It is described by the JIRC as "Fishing Station at head of North Arm, Burrard Inlet (Tse-laila-watash) (Skwawmish and Muskweam Tribes)" [See 1943 Schedule, p. 167; NRCan Schedule (2005), p. 42]

<sup>&</sup>lt;sup>96</sup> This sketch was located among the excised pages. It was not included with materials in the Indian Land Registry. This sketch clearly refers to the reserves described and has the same file number, but it is unclear where this sketch was originally located. It appears not to have been given a page number. For the purposes of this index it has been identified as p. 149a.

DATE mm dd yyyy	RESERVE	BAND/TRIBE	AUTHOR/ SURVEYOR	TYPE DOC	PAGE
06 15 1877	Seymour Creek 2	Squamish	Mohun	Sketch	149a
06 15 1877	Burrard Inlet 3	Squamish	Mohun	Sketch	149a
06 15 1877	Inlailawatash 4 <sup>97</sup>	Squamish	Mohun	Sketch	149a
06 15 1877	Capilano 5	Squamish	Mohun	Sketch	149a
05 09 1878		North Thompson, Kamloops, et al <sup>98</sup>	Sproat Anderson	Letter & M.O.D.	150-262
07 00 1877			ЛRC	Authority	152-54
07 05 1877	North Thompson 1	North Thompson & Canoe Lake?	JIRC	M.O.D.	154-58
07 05 1877	Nekalliston 2	North Thompson & Canoe Lake	JIRC	M.O.D.	158
07 05 1877	Barriere River 3	North Thompson, Canoe Lake & Kamloops <sup>100</sup>	JIRC	M.O.D.	158-60
07 05 1877	Louis Creek 4	North Thompson, Canoe Lake & Kamloops	JIRC	M.O.D.	158-60
07 05 1877	Canoe Lake <sup>101</sup>	North Thompson & Canoe Lake	JRC	M.O.D.	160

<sup>97</sup> This reserve is depicted on the insert in the top left hand corner of the sketch.

<sup>&</sup>lt;sup>98</sup> This set of Minutes of decision of the JIRC deals with: North Thompson, Neskainlith, Adams Lake, Little Shuswap, Spallumcheen, Okanagan, Penticton, Osoyoos, Songhees and Esquimalt. This is a transmittal letter indicating that Minutes of decision and sketches as to Indian reserves allotted "in the latter part of 1877, together with sketches of the same" are enclosed. It would seem that the sketches referred to both in the letter and at the end of the Minutes of decision (p. 260) are CLSRBC 7025 and CLSRBC 7041, which are identified as "No. 1" and No. 2" respectively. There may have been another sketch, but it has not been located. This letter is dated May 9, but at the end of the Minutes of decision, the Commissioners sign and date the collection May 8, 1878. [See vl. 1, pp. 89, 91-107, 403-02 [13-14]; vl. 2, pp. 116-23; CLSRBC 7025; CLSRBC 7041; CLSRBC 221; Provincial Collection, Binder 2, Corres. Nos. 1084/78, 1081/78]

group which resided at "Canoe Lake." It has not been possible to determine which lake in the area of North Thompson was formerly identified as "Canoe Lake." There is a note at the beginning of the MODs for this group which states: "North Thompson and Canoe Lake Indians, which tribes agreed to have reserves in common." This reserve and reserve numbers 2, 3, and 4 are currently held by the North Thompson Indians. Reserves 2, 3 and 4 are described by the JIRC as fishing stations. This reserve was also known as Chu Chua 1. It would seem that this reserve includes the forty acres of land adjoining the reserve. Two additional copies of this set of Minutes of decision have been located in the federal collection. There is also a copy found in the provincial set. Both additional sets have original signatures. One of the federal copies was registered in the Indian Land Registry as: ILR #1023-1, M.O.D.s, Fraser & Victoria Superintendencies, Joint Indian Reserve Commission, May 8, 1878. [See pp. 5, 160 this volume; vl. 3, "Third Copy" #3, ILR No. 1023-1; 1943 Schedule, p. 30; NRCan Schedule (2005), pp. 65, 92; CLSRBC 136]

This reserve and Louis Creek 4 are allotted by the JIRC for the North Thompson, Canoe Lake and Kamloops Indians. These two reserves are currently held exclusively by the North Thompson Indians. Barriere River 3 was sold in 1921 in exchange for Barriere River 3A [See 1943 Schedule, 31; NRCan Schedule (2005), p. 65]

The JIRC indicate that a reserve is to be allotted at the "old Indian settlement at Canoe Lake", but acknowlege they had not been able to visit the area and that the "exact boundaries must be hereafter defined." It has not been possible to determine the location of this lake and/or settlement. It is not known which lake the JIRC identified as "Canoe Lake." What is currently known as Canoe Lake is some distance away from the North Thompson reserves. [See p. 5, this vol.; vl. 1, p. 94; NTS Sheets 92P/1, 92P/8, 92P/5]

DATE mm dd yyyy	RESERVE	BAND/TRIBE	AUTHOR/ SURVEYOR	TYPE DOC	PAGE
07 29 1877	Kamloops 1 <sup>102</sup>	Kamloops	JIRC	M.O.D.	162-64
07 29 1877	Kamloops 2 <sup>103</sup>	Kamloops	JIRC	M.O.D.	164
07 29 1877	Kamloops 3	Kamloops	JIRC	M.O.D.	164
07 29 1877	Kamloops 4 <sup>104</sup>	Kamloops	JIRC	M.O.D.	164
07 29 1877	Kamloops 5 <sup>105</sup>	Kamloops	ЛRC	M.O.D.	164-66
07 28 1877	Skeetchestn <sup>106</sup>	Deadman's Creek	ЛRC	M.O.D.	168-72
08 13 1877	Neskonlith 1	Neskainlith <sup>107</sup>	JIRC	M.O.D.	174-178
08 13 1877	Neskonlith 2	Neskainlith	JIRC	M.O.D.	178-80
08 13 1877	Switsemalph 3 <sup>108</sup>	Neskainlith Little Shuswap Lake Adams Lake	JIRC	M.O.D.	180
08 13 1877		Adams Lake <sup>109</sup>	JIRC	M.O.D.	184-92
08 13 1877	Hustalen 1110	Adams Lake	ЛRC	M.O.D.	184-86

<sup>&</sup>lt;sup>102</sup> The JIRC exclude an area on St. Paul's Creek known as "Schiedam Ranch". [See Provincial Collection, Binder 3, Corr. Nos. 368/79, 369/79]

that from this description, and based upon the information in the 1943 Schedule, two reserves are established: Kamloops 2 and Kamloops 3. Both of which are fishing stations and were also known as Fishing Station 2 and Fishing Station 3. There is, however, a marginal note referring to letter by Mr. Sproat in 1878, file 7571. This file is the first file at the beginning of this volume. This letter encloses Minutes of decision, some of which have not been located. Reference to the Provincial set, however, shows that there are allotments for the Kamloops Indians. These allotments are more detailed and clarify the establishment of Kamloops reserves 2 through 5. The date of these allotments is July 1, 1878. [See 1943 Schedule, p. 29; CLSRBC 235; Provincial Collection, Binder 3, Corr. No. 368/79, 369/79]

The JIRC description is quite vague: "also, a tract of woodland on the North Thompson River", however, this would appear to be this reserve. This reserve was also known as Gilead 4 or Timber Reserve 4. [See 1943 Schedule, p. 30; NRCan Schedule (2005), p. 49]

This reserve is described as a "small hay meadow to the north east of their reserve." "Their reserve" would appear to be a reference to Kamloops 1. Although the JIRC state they were unable to visit this place, the 1943 Schedule indicates that this reserve was allotted the same day as the other reserves of the Kamloops Indians. [See 1943 Schedule, p. 30; NRCan Schedule (2005), p. 49; CLSRBC 235; Provincial Collection, Binder 3, Corr. Nos. 368/79, 369/79]

<sup>&</sup>lt;sup>106</sup> These Indians are currently known as Skeetchestn; the reserve was also formerly known as Deadman's Creek. The Minute of decision for this reserve was registered in the Indian Land Registry as: ILR #X13353, M.O.D. Deadman's Creek, Deadman's Creek (currently Skeetchestn). [See 1943 Schedule, p. 28; NRCan Schedule (2005), pp. 65, 83]

This group is identified by the JIRC as "South Thompson or Niskahnilth Indians". "Niskahnilth" has also been spelled, Neskainlith. The current spelling is Neskonlith for both the reserves and the First Nation. This reserve is described by the JIRC as an "old reserve", i.e. a colonial reserve. It was cited in the 1871 Schedule prepared by B.C. as "Right bank of Thompson River, extending back to Lake" and is attributed to "Shuswap." On the 1875 Schedule published by the Dominion, it is item no. 73, identified as "Shuswap Lake." [See 1943 Schedule, p. 30; NRCan Schedule (2005), pp. 60, 92; Yellow Book, p. 105, item Q (1); 1875 Dominion Reserve Schedule, p. 103, item 73]

<sup>&</sup>lt;sup>108</sup> Reference is made to this reserve after the Minutes of decision for Niskonlith 1 and Niskonlith 2. [See pp. 202-04, this volume]

<sup>109</sup> This section is entitled, "Adams Lake and South Thompson River and Salmon Arm, Great Shuswap Lake - Adams Lake Indians -".

This "Old Reserve" is confirmed by the JIRC. The Adams Lake Indians have also been referred to as Sahhaltkum. [See 1943 Schedule, p. 26; NRCan Schedule (2005), p. 39; PILQ, p. 105; CLSRBC 221; CLSRBC 7025]

DATE mm dd yyyy	RESERVE	BAND/TRIBE	AUTHOR/ SURVEYOR	TYPE DOC	PAGE
08 13 1877	Squaam 2 <sup>111</sup>	Adams Lake	ЛRC	M.O.D.	186
08 13 1877	Toops 3112	Adams Lake	ЛRC	M.O.D.	186
08 13 1877	Sahhaltkum 4 <sup>113</sup>	Adams Lake	JIRC	M.O.D.	186-88
08 13 1877	Stequmwhulpa 5 <sup>114</sup>	Adams Lake	ЛRC	M.O.D.	188-90
08 13 1877	Switsemalph 6	Adams Lake	JIRC ·	M.O.D.	190
08 13 1877	Switsemalph 7115	Adams Lake	ЛRC	M.O.D.	190
08 14 1877	Quaaout 1 <sup>116</sup>	Little Shuswap Lake	JIRC	M.O.D.	194-96
08 14 1877	Chum Creek 2 <sup>117</sup>	Little Shuswap Lake	JIRC	M.O.D.	196
08 14 1877	Meadow Creek 3	Little Shuswap Lake	JIRC	M.O.D.	196-98
08 14 1877	Scotch Creek 4	Little Shuswap Lake	ЛRC	M.O.D.	198
08 16 1877	Switsemalph 3 <sup>118</sup>	Neskainlith Little Shuswap Lake Adams Lake	JIRC	M.O.D.	198-200 202-04
08 16 1877	Switsemalph 6	Adams Lake	JIRC	M.O.D.	202-04
08 16 1877	Switsemalph 7119	Adams Lake	ЛПС	M.O.D.	202-04

Although the size, as cited by the JIRC, is much smaller than the current reserve; this would appear to be the area allotted. [See 1943 Schedule, p. 26]

<sup>112</sup> This reserve was a fishing station.

This original allotment excluded 320 acres owned by a settler named Walker. In 1890, the excluded land is set aside by O'Reilly as Sahhaltkum 4A. [See vl. 12, pp. 152a-152b; vl. 16/1, p. 7; 1943 Schedule, p. 26]

This reserve was also known as Adams Lake 5. It is described by the JIRC as "a strip of timber land". [See vl. 16/1, p. 9; 1943 Schedule, p. 26; NRCan Schedule (2005), p. 39; CLSRBC 3]

This reserve and Switsemalph 6 comprise the remainder of the reserve allotted in common by the JIRC to the Neskonlith, Adams Lake and Little Shuswap Lake Indians. [See pp. 180, 198-200, 202-204, this volume]

These Indians may also have been known as "Kuaut". Reference is made to an "old reserve", which would seem to be encompassed within the allotment of the JIRC. This would be the colonial reserve identified on the 1871 Schedule prepared by B.C., item Q(2) described as "North-west side of Little Lake, on trail to Adams Lake." In the 1875 Dominion Schedule, it is item 74. [See pp. 190, 198-200, 202-204, this volume; CLSRBC 221; CLSRBC 7025; CLSRTBC 192; CLSRTBC 7; PILQ, p. 105; 1875 Dominion Schedule, p. 103]

<sup>117</sup> The JIRC identify a "Jim's Creek", this is currently known as Chum Creek.

This reserve was once part of a larger area which was allotted by the JIRC as a reserve to be used in common by the "South Thompson or Niskahnilth Indians, Adams Lake Indians and Little Shuwap Lake Indians". The current reserves have been substantially altered since the original allotment. The description of this land is oriented incorrectly; the cardinal points are reversed. This makes the reserve description very problematic, however, given other geographic locators, a survey done by Edward Mohun in 1877, and a survey done by E.M. Skinner in 1885 there is no doubt that Switsemalph 3 is part the larger area in question. Skinner described the common reserve as "No. 1." This area now comprises Switsemalph 3, Switsemalph 6 and Switsemalph 7; the first reserve is held by Neskonlith, the latter two by Adams Lake. The 1943 Schedule incorrectly cites August 13, 1877 as the date of allotment. The description of the area is clearly dated August 16, 1877 on the original. [See pp. 180, 190, 198-200, this volume; vl. 1, pp. 96, 98, 99; vl. 16/1, pp. 11-12; CLSRBC 221; CLSRBC 7025; CLSRTBC 192; CLSRTBC 7; 1943 Schedule, pp. 26, 27, 30]

<sup>119</sup> This reserve includes the "additional reserve" at Chick-tahkt-cheen Creek.

DATE mm dd yyyy	RESERVE	BAND/TRIBE	AUTHOR/ SURVEYOR	TYPE DOC	PAGE
08 16 1877	North Bay 5120	Little Shuswap Lake	JIRC	M.O.D.	204-206
09 03 1877	Salmon River 1	Spallumcheen <sup>121</sup>	JIRC	M.O.D.	208
09 03 1877	Enderby 2 <sup>122</sup>	Spallumcheen	ЛПС	M.O.D.	208-210
09 03 1877	Graveyard <sup>123</sup>	Spallumcheen	JIRC	M.O.D.	210
09 03 1877	Eagle Pass <sup>124</sup>	Spallumcheen	JIRC	M.O.D.	210
10 15 1877	Okanagan 1	Okanagan <sup>125</sup>	JIRC	M.O.D.	212-16
10 15 1877	Otter Lake 2126	Okanagan	JIRC	M.O.D.	216
10 15 1877	Harris 3 <sup>127</sup>	Okanagan	JIRC	M.O.D.	216
10 15 1877	Swan Lake 4 <sup>128</sup>	Okanagan	ЛRC	M.O.D.	216-18

Although the JIRC originally conceived that this area would be held in common by the Neskonlith, Adams Lake and Little Shuswap Lake Indians, this reserve is now held solely by the Little Shuswap Indians. It would seem that the other common reserve was split between the Neskonlith and Adams Lake Indians, while this area went entirely to the Little Shuswap Lake Indians. The 1943 Schedule erroneosly cites the date of allotment as August 14, 1877 when it should be August 16, 1877. The description of this would seem to be oriented incorrectly. Marginal notations indicate this error. This reserve appears to have also been identified as Tappen Siding 4 and Salmon Arm 2. [See vl. 16/1, p. 11; 1943 Schedule, p. 32; CLSRTBC 7; NRCan Schedule (2005), p. 55]

<sup>&</sup>lt;sup>121</sup> Identified by the JIRC as "Spellumcheen". The township and section numbers cited in the Minute of decision are old numbers. The 1943 Schedule cites the current township numbers. [See vl. 16/1, p. 13; 1943 Schedule, p. 115, NRCan Schedule (2005), pp. 66-67; CLSRBC 7041]

This allotment excluded the land of two settlers. The description begins with "T. 35 ..." and includes the next paragraph commencing "T 38 ..." The cardinal points in the description are incorrect. [See NTS sheet 82L/11; CLSRBC 216]

This graveyard was a reserve, but this reserve was, apparently, cancelled. The 1943 Schedule incorrectly cites the date of allotment as 11 August 1893 and it incorrectly cites the date of survey as 1901. The original survey was by Mohum in 1881. [See 1943 Schedule, p. 115; CLSRBC 216]

This is the original allotment of this reserve at Eagle Pass. The JIRC stated it was a fishery. This reserve was not allowed by the provincial government as the provincial government had sold the land to a settler named George Byrne. An alternate reserve, named Sicamous 3, was allotted to the Spallumcheen Indians in 1893 by Peter O'Reilly. There is a marginal notation, in pencil in the original, which notes that this reserve was cancelled. The 1943 Schedule incorrectly states that the current Sicamous 3 was allotted by the JIRC in 1893. [See vl. 1, p. 100; vl. 14, pp. 202-05, 189-89a, 303a-304, 307a, 311, 314; vl. 15, pp. 28-30, 33, 44; 1943 Schedule, p. 115; CLSRBC 216; CLSRBC 221; CLSRBC 7025; Provincial Collection, Binder 2, Corr. No. 1081/78, p. 30; Binder 8, Corr. Nos. 803/84, 940/84]

The JIRC identify the Indians as "Indians head of Okanagan Lake". Lands held by settlers Cornelius O'Keefe and Thomas Greenhow were affected by this allotment. This Minute of decision was registered in the Indian Land Registry as: ILR #X13062, Minute of decision, Okanagan 1, Okanagan (pp. 212-216 (part)). [See pp. 228-30, 232-34, this volume; 1943 Schedule, p. 108; CLSRBC 7041]

Otter Lake was originally known as Spellumcheen Lake. This description begins "T7, all that portion ..." [See CLSRBC 7041]

<sup>127</sup> The description for this reserve is found at the end of the paragraph commencing "T7 ..." it consists of the statement "... also the south west quarter of S13."

The description for this reserve begins "T8, a small piece of land ..." This reserve was cut-off by McKenna-McBride November 18, 1913; the cut-off was settled in October 1983. [See vl. 1, pp. 168, 175; 1943 Schedule, p. 108; NRCan Schedule (2005), p. 61; CLSRBC 7041]

DATE mm dd yyyy	RESERVE	BAND/TRIBE	AUTHOR/ SURVEYOR	TYPE DOC	PAGE
10 15 1877	Long Lake 5 <sup>129</sup>	Okanagan	ЛRC	M.O.D.	218
10 15 1877	Priest's Valley 6130	Okanagan	JIRC	M.O.D.	218-20
10 15 1877	Duck Lake 7 <sup>131</sup>	Okanagan	JIRC	M.O.D.	220
10 15 1877	Mission Creek 8 <sup>132</sup>	Westbank/ Okanagan	JIRC	M.O.D.	220-22
10 15 1877	Okanagan Commonage <sup>133</sup>	Okanagan	JIRC	M.O.D.	222-28
10 15 1877	Okanagan 1 <sup>134</sup>	Okanagan	JIRC	Note	232-234
11 24 1877	Penticton 1 <sup>135</sup>	Penticton	JIRC	M.O.D.	236-38†
11 24 1877	Nicola Prairie 3 <sup>136</sup>	Penticton	JIRC	M.O.D.	238
11 24 1877	Penticton 2 <sup>137</sup>	Penticton	ЛRC	M.O.D.	238-40

<sup>129</sup> The description for this reserve begins "T9, a portion of S22 on the shore ..." This reserve was cut-off by McKenna-McBride, November 18, 1913; the cut-off was settled in October 1983. Long Lake is currently known as Kalamalka Lake. [See 1943 Schedule, p. 108; NRCan Schedule (2005), p. 61]

<sup>130</sup> The description for this reserve begins "T9, a portion of S30 ..."

<sup>131</sup> The description for this reserve is found in the paragraphs commencing "T20 ..." and "T23 ..."

The description for this reserve commences "T26, ..." This reserve was also known as Tsinstikeptum 8. It was cut-off by McKenna-McBride, November 13, 1913. The cut-off was settled in November 1983. Although the JIRC allotted this land to the "Indians at Head of Okanagan Lake," it has long been attributed to the Westbank Indians. [See 1943 Schedule, p. 108; NRCan Schedule (2005), p. 74]

<sup>133</sup> The JIRC allot a "perpetual right of pasturage as far as [they] have authority in the matter" for land which they conceive should be used commonly by the Indians and settlers in the area, however, if the arrangement cannot be made, then the land is to be an Indian reserve. This commonage was not confirmed as a reserve. [See vl. 16/1, p. 21; CLSRBC 218; NRCan Schedule (2005), p. 61]

<sup>&</sup>lt;sup>134</sup> In a note, the Commissioners address the issue of the O'Keefe pre-emption, which ultimately became part of Okanagan 1.

The original of this Minute of decision has not been located. Copies have, however, been found in the "Third Copy" at the end of this volume, in the Letterbook (vl. 1) and in the Provincial Collection. The heading for this section found in vl. 1 is: "Okanagan Lake, Okanagan River and Dog Lake, Penticton Indians." This reserve was cut-off by McKenna-McBride November 21, 1913. This cut-off was settled in March, 1982. [See "Third Copy" #3, pp. 46-47; vl. 1, p. 103; vl. 16/1, p. 22; vl. 13, pp. 21-36; vl. 14, p. 131; 1943 Schedule, p. 110; Provincial Collection, Binder 2, Corres. No. 1081/78, pp. 43-44]

<sup>&</sup>lt;sup>136</sup> In December 1904, the Privy Council approved the exchange of this reserve between the Indian resident on the reserve, Antoine Pierre, and a settler named Ritchie. In 1905, District Lot 3317, Grp. 1 was acquired as the exchange land. It adjoins Penticton 1. The new reserve was named Penticton 3A and was also known as Nicola Prairie 3A. It was formally established as a reserve through OCPC 1958-993. [See vl. 1, p. 103; vl 16/1, p. 22; 1943 Schedule, p. 111; NRCan Schedule (2005), p. 62; ILRS Reg. nos. X13011, X13012, X13013, X13014]

This reserve was a timber reserve. The JIRC state: "The wood now growing or to grow is to belong to the Indians. The soil is not to belong to them. The object of this arrangement is to afford them a supply of wood without their having an inducement to locate on the spot. If the arrangement is not within the powers of the Commissioners or cannot be carried out, then the piece of land to be Indian Reserve." (p. 240). This reserve was ultimately reduced by O'Reilly in 1893 as a result of claims to the land by a settler named Ellis, cut-off by McKenna-McBride in 1913. The claim was settled in March 1982. [See vl. 1, p. 103; vl. 13, pp. 21-35; vl. 14, p. 131; vl. 16/3, p. 135; 1943 Schedule p. 111; NRCan Schedule (2005), p. 62]

DATE mm dd yyyy	RESERVE	BAND/TRIBE	AUTHOR/ SURVEYOR	TYPE DOC	PAGE
11 24 1877	Penticton Commonage <sup>138</sup>	Penticton	ЛRC	M.O.D.	240-46
11 16 1877	Osoyoos 1 <sup>139</sup>	Osoyoos	JIRC	M.O.D.	248
11 16 1877	Dog Lake 2 <sup>140</sup>	Osoyoos	ЛRC	M.O.D.	248-50
05 04 1878	Songhees 1 <sup>141</sup>	Songhees	ЛПС	M.O.D.	254-56
05 04 1878	Halkett Island 2142	Songhees	ЛRC	M.O.D.	256
05 04 1878	Discovery Island 3	Songhees	JIRC	M.O.D.	256
05 04 1878	Chatham Island 4	Songhees	ЛRC	M.O.D.	256
05 04 1878	Esquimalt 1	Esquimalt	ЛПС <sup>143</sup>	M.O.D.	258-60

This commonage was located north of the Penticton reserve and west of Okanagan Lake. It was never confirmed as a reserve. In the "Third Copy" version, there is a marginal notation identifying the allotment as a commonage. [See "Third Copy" #3, pp. 49-52, this volume; vl. 16/1, p. 21; CLSRBC 7041]

<sup>139</sup> The date "16th and 21st November 1877" is given as the date of the Minute of decision. This page contains the error in township identification; rather than reading 50 and 51, it reads 5 and 6. Roman numerals L and LI have been added, in red pencil in the original. Vol. 2 contains three inserted pages entitled "Erratum," signed by Anderson and McKinlay, have been inserted. This original allotment differs from the current shape of the reserve. The "error" was finally settled through a Specific Claim involving the First Nation, Canada and B.C. The date of the settlement is Dec. 12, 1997. [See vl. 2, pp. 152-161, esp. pp. 154, 160; vl. 3, pp. 21, 248, 250-52; vl. 16/1, pp. 23-24; 1943 Schedule, p. 109; NRCan Schedule (2005), p. 62; CLSRBC 232]

<sup>&</sup>lt;sup>140</sup> This reserve was cut-off by McKenna-McBride in 1913. The cut-off was settled in November 1982. [See pp. 21-23, this volume; vl. 16/1, p. 24; 1943 Schedule, p. 110; NRCan Schedule (2005), p. 62]

This section is entitled "Victoria Superintendency, Victoria District, Songish Indians." The JIRC state that the "land reserve of these Indians ... appears to be the private property of the tribe by written agreement made on 30th April 1850, between the Chiefs and people and the agent of the Hudson's Bay Co. acting on behalf of the Crown ..." This is a reference to the Douglas Treaty. It is worth noting that many places which now form part of the city of Victoria were included within the boundaries of the original Songhees 1 allotment, including, it appears, Point Ellice, where Peter O'Reilly had his home. This reserve was ultimately exchanged for New Songhees 1. [See PILQ, pp. 5-11; CLSRBC 224]

<sup>&</sup>lt;sup>142</sup> This island was also known as Deadman's Island. This island, along with Discovery Island and Chatham Island were, according to the JIRC, reserved for these Indians by Governor Douglas, June 10, 1863. This reserve was cut-off by McKenna-McBride July 24, 1913, but returned in June 1993. [See 1913 Schedule of Reserves, p. 62; 1943 Schedule, p. 23; NRCan Schedule (2005), p. 66]

The JIRC state that the "land reserve of these Indians ... appears to be the private property of the tribe, by written agreement made on 30<sup>th</sup> April 1858 between the Chiefs and people and the agent of the Hudson's Bay Co., acting on behalf of the Crown ..." Three copies of this Minute of decision have been registered in the ILR. This original Minute of decision was registered in the Indian Land Registry as: ILR #1185-7, M.O.D. Esquimalt 1, Esquimalt. A copy of this Minute of decision was also registered in the Indian Land Registry as part of ILR #13329 and as part of ILR #1023-1. This reserve was originally surveyed in 1866. [See 1943 Schedule, p. 20; NRCan Schedule (2005), p. 45; 1913 Schedule of Reserves, p. 61, PILQ, p. 7]

DATE mm dd yyyy	RESERVE	BAND/TRIBE	AUTHOR/ SURVEYOR	TYPE DOC	PAGE
04 08 1880		Upper Nicola, Lower Nicola, Nicomen, & Cook's Ferry	Sproat/ Powell <sup>144</sup>	Letter & M.O.D.	264-399
00 00 1878			Sproat	Authority	268-70
09 28 1878	Nicola Lake 1 <sup>145</sup>	Upper Nicola	Sproat	M.O.D.	270
09 28 1878	Hamilton Creek 2146	Upper Nicola	Sproat	M.O.D.	272
09 28 1878	Douglas Lake 3147	Upper Nicola	Sproat	M.O.D.	274-76
09 08 1878	Spahomin Creek 4148	Upper Nicola	Sproat	M.O.D.	278
09 28 1878	Chapperon Lake 5149	Upper Nicola	Sproat	M.O.D.	280
09 28 1878	Chapperon Creek 6150	Upper Nicola	Sproat	M.O.D.	282
09 28 1878	Salmon Lake 7 <sup>151</sup>	Upper Nicola	Sproat	M.O.D.	284

Powell transmits to the Superintendent General a copy of Sproat's 1878 Minutes of decision. Powell also forwards: i) a copy of Sproat's covering letter (found at the end of the set of Minutes of decision, numbered "340" to "342"); ii) a set of plans numbered 1 to 10, which are referenced on the Minutes of decision, and, iii) a reference plan. Powell also states that he has sent copies of fifteen field books to the Chief Commissioner of Lands & Works. The Minutes of decision conclude with a section on water privileges for Indians for whom reserves have been allotted (pp. 364-394), and a section on hunting and fishing privileges (pp. 396-98). The plans numbered 1 to 10 have been located in the CLSR. The 15 field books are most likely a reference to the survey field books, but, there are 13 books of Sproat's field minutes/field books found in vl. 4, which appear to deal largely with this area. It should be noted that when these Minutes of decision were disassembled, the majority of the pages were trimmed or cut, however, this appears to have been only the removal of blank ends of pages; no text is missing, except where specifically noted. A "Third Copy" of the Minutes of decision has been located. This "Third Copy" appears to be another copy of the material and not an original. The "Third Copy" corresponds with the Minutes found here, except that it is missing the concluding section related to hunting and fishing. This "Third Copy" contains material still missing from this volume. These Minutes of decision were also located in the provincial collection. There are some differences between the two sets. Any difference is been noted on an insert. [See "Third Copy" #4 at end of this volume; Provincial collection, Binder 4, Corr. Nos. 268/80, 269/80; CLSRBC 204, 205, 206, 207, 208, 209, 210, 211, 212, 215, 266a]

<sup>&</sup>lt;sup>145</sup> The Minute of decision this reserve was registered in the Indian Land Registry as: ILR #X13586, M.O.D., Nicola Lake 1, Upper Nicola Indians. "Plan No. 2" is referred to on the Minute of decision. This would appear to be CLSRBC 205.

This reserve was also known as Fishery 2 and/or Quilchena 2. [See 1943 Schedule, p. 103; NRCan Schedule (2005), p. 74; CLSRBC 205]

The Minute of decision for this reserve was registered in the Indian Land Registry as: ILR #X13578, M.O.D. Douglas Lake 3, Upper Nicola. Sproat identifies the Indians as "Upper Nicola Indians, (Chillaheetsa's tribe)." "Plan No. 1" is cited in the margin. This would appear to be CLSRBC 204. [See CLSRBC 204]

The Minute of decision for this reserve was registered in the Indian Land Registry as: ILR #X13583, M.O.D. Spahomin Creek 4, Upper Nicola. "Plan No. 2" cited in the margin appears to be CLSRBC 205. [See CLSRBC 205]

<sup>149</sup> The Minute of decision for this reserve was registered in the Indian Land Registry as: ILR #X13584, M.O.D. Chapperon Lake 5, Upper Nicola. Plan No. 2 cited in the margin would appear to be CLSRBC 205. [See CLSRBC 205]

The Minute of decision for this reserve was registered in the Indian Land Registry as: ILR #X13585, M.O.D. Chapperon Creek 6, Upper Nicola. This reserve was also known as Fishery 6. [See 1943 Schedule, p. 104; NRCan Schedule (2005), p. 74; CLSRBC 205]

The Minute of decision for this reserve was registered in the Indian Land Registry as: ILR #X13588, M.O.D. Salmon Lake 7, Upper Nicola. "Plan No. 2" cited in the margin would appear to be CLSRBC 205. [See CLSRBC 205]

DATE mm dd yyyy	RESERVE	BAND/TRIBE	AUTHOR/ SURVEYOR	TYPE DOC	PAGE
09 28 1878	Douglas Lake Commonage	Upper Nicola <sup>152</sup>	Sproat	M.O.D.	286-88
09 05 1878	Nicola Mameet 1 <sup>153</sup>	Lower Nicola	Sproat	M.O.D.	290-92
09 11 1878	Joeyaska 2154	Lower Nicola	Sproat	M.O.D.	294
09 05 1898	Pipseul 3 <sup>155</sup>	Lower Nicola	Sproat	M.O.D.	296
09 10 1878	Zoht 4 <sup>156</sup>	Lower Nicola	Sproat	M.O.D.	298
09 10 1878	Nicola River <sup>157</sup>	Lower Nicola	Sproat	M.O.D.	300-02
09 10 1878	Old Zoht <sup>158</sup>	Lower Nicola	Sproat	M.O.D.	304
09 12 1878	Logan's 6 <sup>159</sup>	Lower Nicola	Sproat	M.O.D.	306

This area was not confirmed as a reserve. Sproat only identifies the Upper Nicola Indians at the beginning of the Minute of decision. The Minute of decision for this reserve was registered in the Indian Land Registry as: ILR #X13581, M.O.D. Commonage at Douglas Lake, Upper Nicola. "Plan No. 3" cited in the margin would appear to be CLSRBC 206. [See vl. 16/3, p. 140; vl. 20, pp. 40a-40; CLSRBC 206]

<sup>&</sup>lt;sup>153</sup> This reserve was also known as Naik, Taloochie. Sproat identifies the Indians as "Lower Nicola Indians, (Naweesistikun's tribe)". "Plan No. 4" cited in the margin would appear to be CLSRBC 215. [See 1943 Schedule, p. 101; NRCan Schedule (2005), p. 55, CLSRBC 215]

<sup>&</sup>lt;sup>154</sup> "Plan No. 5" cited in the margin would appear to be CLSRBC 207. [See vl. 1, pp. 279-81, esp. p. 280; CLSRBC 207]

<sup>&</sup>lt;sup>155</sup> "Plan No. 5" cited in the margin would appear to be CLSRBC 207. [See CLSRBC 207]

On the "Third Copy" of this allotment, there is a notation at the top of the page stating that this allotment is to be transferred to Mr. Gillie. This may be a reference to the proposed exchange of land related to this reserve, however, this exchange does not appear to have occurred. It is not known when this notation was placed on the "Third Copy", but it appears to be in the same handwriting as the "Third Copy". It seems reasonable to conclude that it was written prior to the proposal not proceeding. Documents in the ILRS indicate that by 1894, the Indians had changed their minds and the exchange with Mr. Gillie did not go through. [See pp. 300-02, this volume; vl. 2, p. 80; vl. 4/9, pp. 22-24; vl. 7, pp. 33-33a; 1943 Schedule, p. 102; "Third Copy" #4 at the end of this volume, p. 46; ILRS Reg. Nos. X18900, X18901; CLSRBC 207]

<sup>157 &#</sup>x27;This area appears not have become an Indian reserve. It was part of Lot 115, which is located the north west end of Nicola Lake at the junction of the Nicola River and Nicola Lake. Sproat states that the land for this reserve is to be conveyed to the Superintendent General by Paul Johnstone Gillie. Sproat makes reference to a Memorandum dated September 10, 1878. In exchange for this land (110-115 acres), it seems Mr. Gillie was to get the land in Zoht 4 (approx. 175 acres). Based upon documents found in the ILRS, it would appear this transfer to the Superintendent was not approved and the transaction did not occur. In 1894, the Lower Nicoloa Indians resident on Zoht 4 essentially revoked the 1883 exchange. Interestingly, this proposed reserve allotment was not located in the provincial collection. [See vl. 2, p. 45, vl. 4/9, pp. 22-24, vl. 7, pp. 33-33a; CLSRBC 207; N.B.: this sketch has pencilled notations on it by Jemmett; ILRS Reg. Nos. X18900, X18901]

<sup>158</sup> Sproat states this reserve is near "George Clapperton's" in township 93 (XCIII). Currently, there is no reserve in this area. This allotment appears to be what was known as "Old Zoht". "Old Zoht" was surrendered and exchanged in 1899 for what is currently known as Zoht 5. Zoht 5 is considered to be established as a reserve as a result of OCPC 1899-927 accepting the exchange. On the "Third Copy" of this allotment, there are two notations, the first states: "opposite Mr. Clappertons"; the second states: "Exchanged with W<sup>m</sup> Pooley". It is not known when these notations were made. Mr. Pooley was another settler in the area. [See "Third Copy" #4, at the end of this volume, p. 50; vl. 1, p. 256; vl. 4/9, pp. 23-24; CLSRBC 207; CLSRBC 266A; NTS sheet 92I/2; NRCan Schedule (2005), p. 55; 1943 Schedule, p. 102; 1885 Schedule, p. 396; 1902 Schedule, p. 57; 1913 Schedule, p. 85; Provincial Collection, Binder 4, Corr. Nos. 269/80, p. 17; Binder 13, Corr. No. 4658/99; ILRS Reg. Nos. 3116-81, X16808]

<sup>159 &</sup>quot;Plan No. 5" cited in the margin would appear to be CLSRBC 207. [See CLSRBC 207]

DATE mm dd yyyy	RESERVE	BAND/TRIBE	AUTHOR/ SURVEYOR	TYPE DOC	PAGE
09 10 1878	Nicola River Plains <sup>160</sup>	Lower Nicola	Sproat	M.O.D.	308
09 12 1878	Hamilton Creek 7 <sup>161</sup>	Lower Nicola	Sproat	M.O.D.	310
07 23 1878	Speous 8 <sup>162</sup>	Lower Nicola	Sproat	M.O.D.	312
08 26 1878	Nooaitch Grass 9163	Lower Nicola	Sproat	M.O.D.	314
08 26 1878	Nooaitch 10 <sup>164</sup>	Lower Nicola	Sproat	M.O.D.	316-20
08 20 1878	Shackan 11	Lower Nicola <sup>165</sup>	Sproat	M.O.D.	322-24†
08 20 1878	Soldatquo 12166	Lower Nicola	Sproat	M.O.D.	326
08 20 1878	Papsilqua 13 <sup>167</sup>	Lower Nicola	Sproat	M.O.D.	328
08 16 1878	Naykikoulth 13168	Nicomen	Sproat	M.O.D.	330
07 13 1878	Skaynaneichst 12169	Nicomen	Sproat	M.O.D.	332
07 13 1878	Skeikut 9	Nicomen	Sproat	M.O.D.	334-36

This allotment was never confirmed as a reserve. Sproat identifies it as "The Plains Reserve." The land is located on the right bank of the Nicola River west of the other Nicola River allotment. Sproat states that the land is to revert to the province in 10 years if the Nicola-Mameet (i.e. Upper Nicola) Indians agricultural land requirements are sufficient. The "Reference Map" cited in the margin would appear to be CLSRBC 266a. [See vl. 2, pp. 44-45; vl. 4/9, pp. 20-21; NTS sheet 92I/2; CLSRBC 266A]

<sup>&</sup>lt;sup>161</sup> The title block states: "Hamilton's Creek, Nicola, Lytton Indians." As far as can be determined, this reserve has never been held by the Lytton Indians. It is currently held by the Lower Nicola Indians. "Plan No. 6" cited in the margin would appear to be CLSRBC 208. [See NRCan Schedule (2005), p. 55; CLSRBC 208; Provincial Collection, Binder 4, Corr. No. 269/80, p. 20]

Also known as Petit Creek 8. "Plan No. 7" cited in the margin would appear to be CLSRBC 209. [See 1943 Schedule, p. 102; NRCan Schedule (2005), p. 55; CLSRBC 209, also CLSRBC 7128]

This reserve is currently held by the Nooaitch Indians. "Plan No. 7" cited in the margin would appear to be CLSRBC 209. [See vl. 4/8; 1943 Schedule, p. 102; NRCan Schedule (2005), p. 61; CLSRBC 209]

This reserve is currently held by the Nooaitch Indians. This reserve was also known as Lower Nicola 10. On the "Third Copy" of this allotment, there is a notation which states: "Che ah palsh and Ches-toas Reserves". It is not known when this notation was made. The source of these alternate names is also not known. The two names suggest that this allotment is two reserves, but this is only one allotment. "Plan No. 7" cited in the margin appears to be CLSRBC 209. [See "Third Copy" #4, at the end of this volume, pp. "64 & 66"; vl. 4/8; 1943 Schedule, p. 102; NRCan Schedule (2005), p. 61; CLSRBC 209, CLSRBC 7128]

This reserve is currently held by the Shackan Indians. The Minute of decision belonging to this set has not been located, however, a copy of the Minute has been located in the "Third Copy" at the end of this volume. The Indians appear to have also been known as "Potato Illahie". [See "Third Copy" #4 at end of this volume, pp. "68 & 70"; 1943 Schedule, p. 103; NRCan Schedule (2005), p. 64; CLSRBC 210]

This reserve is currently held by the Shackan Indians. It was also known as Lower Nicola 12. The Minute of decision for this reserve was registered in the Indian Land Registry as: ILR #X15854, M.O.D., Soldatquo 12, Lower Nicola (currently Shackan). "Plan No. 8" cited in the margin would appear to be CLSRBC 210. [See vl. 4/6; vl. 4/7; 1943 Schedule p. 103; NRCan Schedule (2005), p. 64; CLSRBC 210]

This reserve is currently held by the Shackan Indians. "Plan No. 8" cited in the margin would appear to be CLSRBC 210. [See vl. 4/6; vl. 4/7; 1943 Schedule, p. 103; NRCan Schedule (2005), p. 64; CLSRBC 210]

<sup>&</sup>lt;sup>168</sup> The 1943 Schedule erroneously states that this reserve was allotted July 13, 1878. The date of allotment on the Minute of decision is August 16, 1878. "Plan No. 9" cited in the margin would appear to be CLSRBC 211. [See 1943 Schedule, p. 106; NRCan Schedule (2005), p. 61; CLSRBC 211; CLSRBC 7072]

Spelled by Sproat, "Skay-na-naichts". There is a marginal notation on this minute and others which states "See Plan No. 9". This would appear to be CLSRBC 211. [See CLSRBC 211; CLSRBC 7072]

DATE mm dd yyyy	RESERVE	BAND/TRIBE	AUTHOR/ SURVEYOR	TYPE DOC	PAGE
07 13 1878	Enhalt 11	Nicomen	Sproat	M.O.D.	338
07 13 1878	Squianny 10 <sup>170</sup>	Nicomen	Sproat	M.O.D.	340
07 13 1878	Kykinalko 2 <sup>171</sup>	Nicomen	Sproat	M.O.D.	342-44
07 13 1878	Nicomen 1 <sup>172</sup>	Nicomen	Sproat	M.O.D.	346
07 13 1878	Shoskhost 7 <sup>173</sup>	Nicomen	Sproat	M.O.D.	348
07 13 1878	Unpukpulquatum 8174	Nicomen	Sproat	M.O.D.	350
07 13 1878	Skhpowtz 4 <sup>175</sup>	Nicomen	Sproat	M.O.D.	352
07 13 1878	Sackum 3	Nicomen	Sproat	M.O.D.	354
07 13 1878	Klahkowit 5 <sup>176</sup>	Nicomen	Sproat	M.O.D.	356-58
07 13 1878	Sleetsis 6 <sup>177</sup>	Nicomen	Sproat	M.O.D.	360
08 16 1878	Kloklowuck 7 <sup>178</sup>	Cook's Ferry	Sproat	M.O.D.	362†

The Minute of decision for this reserve was registered in the Indian Land Registry as: ILR #X15828, M.O.D. Squianny 10, Nicomen. "Plan No. 9" cited in the margin would appear to be CLSRBC 211. [See CLSRBC 211, CLSRBC 7072]

<sup>&</sup>lt;sup>171</sup> "Plan No. 9" cited in the margin would appear to be CLSRBC 211. [See CLSRBC 211, CLSRBC 7072]

Spelled by Sproat "Nicomin". "Plan No. 9" cited in the margin would appear to be CLSRBC 211. [See CLSRBC 211, CLSRBC 7072]

This reserve was also known as Eskhost and Nicomen 7. "Plan No. 9" cited in the margin would appear to be CLSRBC 211. The Minute of decision for this reserve was registered in the Indian Land Registry as: ILR #X15844, M.O.D., Shoskhost 7, Nicomen. [See 1943 Schedule p. 105; NRCan Schedule (2005), p. 61; CLSRBC 211, CLSRBC 7072]

This reserve was also known as Nicomen 8. "Plan No. 9" cited in the margin would appear to be CLSRBC 211. The Minute of decision for this reserve was registered in the Indian Land Registry as: ILR #X15831, M.O.D., Unpukpulquatum 8, Nicomen. [See 1943 Schedule, p. 105; NRCan Schedule (2005), p. 61; CLSRBC 211, CLSRBC 7072]

This reserve was also known as Nicomen 4. "Plan No. 9" cited in the margin would appear to be CLSRBC 211. The Minute of decision for this reserve was registered in the Indian Land Registry as: ILR #X13362, M.O.D, Skhpowtz 4, Nicomen. [See 1943 Schedule, p. 105; NRCan Schedule (2005), p. 60; CLSRBC 211, CLSRBC 7072]

<sup>&</sup>lt;sup>176</sup> Spelled by Sproat "Klahhowit". Also known as Nicomen 5. "Plan No. 9" cited in the margin would appear to be CLSRBC 211. [See 1943 Schedule, p. 104; NRCan Schedule (2005), p. 60; CLSRBC 211, CLSRBC 7072]

<sup>177</sup> This reserve was also known as Nicomen 6. "Plan No. 9" cited in the margin would appear to be CLSRBC 211. The Minute of decision for this reserve was registered in the Indian Land Registry as: ILR #X15855, M.O.D, Sleetsis 6, Nicomen. [See 1943 Schedule, p. 105; NRCan Schedule (2005), p. 60; CLSRBC 211, CLSRBC 7072]

The Minute of decision of this reserve for this set of Minutes has not been located. A copy was located in the "Third Copy" #4 found at the end of this volume and elsewhere in the federal collection. A copy was also found in the provincial collection. Based upon a review of certain plans in the CLSR, this reserve appeared on "Plan No. 10", which would appear to be CLSRBC 212. [See vl. 6, pp. 91, 109a; "Third Copy" #4 at end of this volume, p. 102; CLSRBC 212; Provincial Collection, Binder 4, Corr. No. 269/80, p. 48]

DATE mm dd yyyy	RESERVE	BAND/TRIBE	AUTHOR/ SURVEYOR	TYPE DOC	PAGE
03 25 1880		Lower Nicola & Upper Nicola	Sproat <sup>179</sup>	Letter	340-42

This letter is a copy (as noted at the top of the page and by the "Sd" at the end of the letter) of Sproat's letter to Powell, transmitting the Minutes of decision for the work of the Indian Reserve Commission in 1878. Powell refers to this letter in his covering letter at pages 264-66. Sproat notes that these allotments had since been surveyed and that he is enclosing a reference map, survey plans numbered 1 to 10 and surveyors' field notes in duplicate. (p. 340). Sproat also touches upon the issue of water privileges for the Indians for whom reserves were allotted. It is apparent that this letter was originally placed here as the file cover is attached to it, but it is not known how it came to be numbered "340" to "342".

# ADDITIONAL SUBJECTS VOLUME 3

# MINUTES OF DECISION, CORRESPONDENCE & SKETCHES ~ JOINT INDIAN RESERVE COMMISSION & G.M. SPROAT ~

"British Columbia Indian Reserves
"File Nos. 7571, 8132, 8402, 8496, 9804 and 20242 No. 1
Vol No. 1"
[Reg. No. B-64656]

† indicates that although the original page is missing, it has been determined by examination of the second copy that this information would be on this page.

SUBJECT	PAGE
B.C. Government Officials CCLW	366
Colonial Reserves	See list at end of index
Dominion Government Officials Lenihan, J., Ind. Supt. New West. Vankoughnet, Lawrence, DSGIA Powell, Col./Dr. Israel Wood B.C. Indian Supt.	25,120,136 31a 34,44,53,56,124
Dominion policy	42,44
Douglas Treaty Esquimalt Songhish	254-56,258-62 258-62 254-56
Fishery	21-23,51,82,98,104,106,108,112,116-18,130,146, 149a,158-60,164,186,204,210,220,226,230,248-50, 256,260,396-98
Graveyard	64-66†,70†,72†,76†-80†,92,98,102,112,128†,210 <b>,</b> 218
Gunboat	44-46,52-53
Hudson's Bay Co.	254-56
Hunting	396-98
Indian Act (suspension of parts)	42
Indian Groups Adams Lake Becher Bay Canoe Lake Chemainus Comox Cook's Ferry Cowichan Deadman's Creek Esquimalt Halalt Kamloops Little Shuswap Lake Lyackson Lower Nicola Malahat Musqueam Nanaimo	180-92,202-204 122,128-32 3-5,154-60 42-53,108 92 362 110-112 168-72 124,258-60 100 3,162-166 194-200,204-206 102-104 290-328,340-42 (end of vol.) 116-118 134,136-40,149a 98

#### **SUBJECT PAGE** Indian Groups (cont'd) Neskonlith 178-80 Nicomen 330-360 North Thompson 3-5,154-60 Okanagan 212-220,222-28 Osoyoos 3,21-28,248-50 Pauguachin 114-118 Penelakut 50-53,106 Penticton 236-246 Qualicum 94 78-90 Sechelt Songhees 32-40,254-56 Sooke 122,128 Spallumcheen 208-210 Squamish 62-76,134,136-149a **Tsartlip** 114-116,118 Tseycum 114-118 Upper Nicola 270-288,340-42 (end of vol.) Westbank 220-222 Indians (identified) Chilaheetsa (Chief Upper Nicola) 366 Enhalt (Nicomen Indian) 338,386,390 Frank (Nicomen Indian) 386 Jacob (Chief Penalakut) 51-52 Jim (Shuswap Indian) 188 Joeyaska (Lower Nicola Indian) 294 Logan (Lower Nicola Indian) 306 Naweesistikun (Chief Lower Nicola) 290-308,370 Pe-ack (elder) ("very worthy old chief" Penalakut) 52 Pe-ack (younger) (son of elder chief Penalakut) 52 Sapple Jack (Squamish Indian of Howe Sound residing at Burrard Inlet) 137 Skay-na-neicht (Nicomen Indian) 332 Indian Land agriculture/cultivation 82,88,102,114,174,220,230,232,238,308,326,328, 380 alteration 250-52 boundaries 5 camping 61 78† church 5,154,180,190,200,224-28180 commonage confirmed 92,98,110,114,128,140,142-46,174-78,182,184-86, 194,254-56,258-62 21-23,100,142-46,154 enlargement 25-27 error exchange 34 excluded 164 grievance 21-23,42-53 improvements 49 "Indian post" 72† pasturage (right of) 222-28,240-246

<sup>180</sup> This land is to be held in common between the local Indians and white settlers.

## **SUBJECT**

**PAGE** 

Indian Reserve Commission
Anderson, Alexander Caufield
Joint Reserve Commission
Sproat, Gilbert Malcolm
authority (JIRC)
authority (Sproat)
error
expenses

expenses
Gazette Proclamation
policy
report

Minute of Decision

Missionary church

Order-in-Council

Pre-emption/Crown Grant

Military grant Schieden Ranch

Railway

General Canadian Pacific

Settler

Survey field books instructions posts

sketches/plans/tracings

1,25-28,40b 3,30-31b,32-40 31,53,155,264-66 60,126†,140,152-54

268-70 25-27

1,26-28,28a-29c,30-31,32-40,41a-41c,46-48

42 51-52 30-31,32

3,54,56,58,122,124,134,136-37,150,264

78†

31

21-23,102,106,108,151-55,164,188,208-10,214,232

-34,248-50 102,136 164

222 30,36

See list at end of index

124,134,135a,138,256,258-60

266,340 56,118 138

30,34,54,55a,56,118,122,124,134,136,144,146,150,

186,220,260,264,270-360<sup>181</sup>

<sup>&</sup>lt;sup>181</sup> On these pages there is references to plans numbered 1 to 10.

SUBJECT	PAGE
Surveyor Mohun, E.	26,132,149a
Timber	68,82,96,144,146,180,188
Trail Brigade	156,334,384 236-38†,242
Village/Settlement/site Canoe Lake Che-a-Ka-mist Chuckchuck (abandoned) Comox Eagle Pass Esquimalt Gabriola Island Hay Point (Pender Island) Inlailawatash ("Tse-laila-watash") Joeyaska's Klay-e-quim Kow-tain Kuper Island Long Lake Neskahlnith <sup>182</sup> Okanagan Lake (Head of) Poyam (abandoned) Se-aich-em Shingle Point Sla-a-thlum Songhees Trail Bay (Sechelt) Valdes Island (a.k.a. Valdez Isl.) Wai-wa-kum Ye-kwaup-sum -Yookwits	5,160 64-66† 62-64† 92 210 258-60 98 114 146-48 294 82 70† 50-53 218 174-78 212-16,232-34 64† 68-70† 102 88 254-56 78†-80 102 66-68† 70-72† 66†
Wagon Road	346
Water	23,166 <sup>183</sup> ,170-72,180-82,190-92,200,206,228-32, 246,250,262,340-43,364-94

 $<sup>^{182}</sup>$  Although no settlement/house is specifically mentioned, the reserve is so vast that there must have been some settlement upon it.

<sup>&</sup>lt;sup>183</sup> Interestingly, the JIRC wrote that the "prior right of the Indians as the oldest owners or occupiers of the soil" were entitled to "all the water which they require or may require for irrigation and other purposes ... so far as the Commissioners have authority in the matter, declared and confirmed to them."

### **Colonial Reserves**

Name	Comment	Page
Canoe Lake	"old Indian Settlement"	5,160
Comox <sup>184</sup>	"original reserve"	92
Nanaimo reserves	"existing reserves"	98
Cowichan	"original reserves"	110
Saanich	"original reserves"	114
Sooke	"Original Reserve"	128†
Musqueam <sup>185</sup>	"Original reserve"	140
Squamish <sup>186</sup>	"Original reserve"	142-46
Neskonlith	"Old reserve"	174-78,182
Hustalen	"Old Reserve"	184-86
Quaaout	"Old reserve"	194-96
Adams Lake <sup>187</sup>	"Old reserve"	184-86
Shuswap	"old reserve"	194

# Settlers

Settiers	
Name	Page
General	42-53,118,178-80,224-28,242,262,286-88,394,396
	-98
Bates, Mr.	168
Clapperton, George	304
Conn, Mr.	106
Duball, John	382
Ellis, T.	236† (see Third Copy, #3, pp. 46-47)
Fortune, Mr.	208-10
Gillie, Paul J.	300-02
Graham, Mr.	178
Greenhow, Thomas	228-34
Haynes, J.C.	21-23,248-50(passim)
Hughes, R.	108 (also, p. 25, Third Copy #1)
Keagan, Mr.	23
Kruger, Mr.	248-50
Lowe, Mr.	21-23
Lumby, Mr.	208
McBryan, Mr.	178-82,
Moody, Mr.	86† (p. 14, Third Copy #1)
Newman, Bartlett	164
O'Keefe, Cornelius	214,228-34
Pumpmaker, Mr.	168-70
Scheidan, Mr.	164
Todd, Mr.	114-16
Van Bremen, Mr.	74† (p. 8, Third Copy #1)
Wake, Capt.	102
Walker, F.	188
	•

Book 03.05 - January 2005

<sup>&</sup>lt;sup>184</sup> Although identified by the JIRC as an "original reserve", thus suggesting the reserve existed prior to B.C. joining Confederation, there is no record of this area being set aside as a reserve or as part of a Douglas Treaty. Neither is this area mentioned by J.A.J. McKenna in his 1912 letter identifying reserve lands omitted by the B.C. government in 1871. [See McKenna Letter, 1912, Ex. A]

<sup>185</sup> This area was identified by J.A.J. McKenna as having been omitted from the B.C. government's 1871 list of reserves. [See McKenna Letter, 1912, Ex. A, p. A. VIII]

This reserve and the other "original reserves" of the "Squamish tribe" are identified by J.A.J. McKenna as having been omitted from the B.C. government's 1871 list of reserves. [See McKenna Letter, 1912, Ex. A, p. A. VIII

<sup>&</sup>lt;sup>187</sup> This reserve is identified by J.A.J. McKenna as having been omitted from the B.C. government's 1871 list of reserves. [See McKenna Letter, 1912, Ex. A, p. A. IV]

To be returned to the Survey Branch The Sept. of Indian Affeire.

# **NOTATIONS PAGE 3**

[In top left hand corner]

Fyle Comm Minutes ref<sup>t</sup> to herein & return to me

[Initials unknown] Apl 12/79

[Across page]

Mr. McNeill ack & put by

LV Apl 18/79

<sup>&</sup>quot;LV", Lawrence Vankoughnet, Deputy Superintendent General, Indian Affairs

, forture British Columbia Indian Reury Commission Mew Westminster ARA 70 26 Marth. (17 aser Superintendency) On the Minutes of Decision of the Mesens Commission for 1877, certain malten were left our for examination and adjust mut by the Commission in 1878 or de som es proprible. I how beg to enclose my decisions as tothose matters in a Minute which will be as a supplement to the decisions of the Reserve Commission in 1877 which already is in possession of the a) epartment Your obedient Sevent fillent Malidin First The Honoumble The Duperintendent General Uttown

British Columbia 12.610

Indian Reserve Commission 19.610

Traser-Cluperin tendency 12 12 1879

1879.

Minute of Decision in the matters left by the Commission in 1877 for further consideration and adjustment by the Reserve Commission as soon as possible.

North Thompson River and Canve Lake

North Thompson and Cance Lake Undians which tribes agreed to have reserves in Common

It has not been found possible yet to visit the old Indian settlement at lance Lake, and the definition of its boundaries must therefore again be left over, until the Commission can visit that place.

# MISSING PAGES 7 TO 20

MINUTES OF DECISION for KAMLOOPS INDIANS, SOUTH THOMSPON RIVER OR NISKAHNILTH INDIANS, & INDIANS AT HEAD OF OKANAGAN LAKE you 2

In this case the Indians had urged the Reserve Commission in 1877 to amend their decision by assigning for their use a more estended frontage, alleging that her Haynes had been permitted to arguise their land, included within what MV Core had given them, particularly on the Otheragan Priver near the head of Osovyod Latte.

On the other hand Musson, Haynes and Lowe submitted a request to the Reserve Commission that their decision should be amended so as to leave open-for purchase a more extended frontage on the east side of the Othingan river.

After considering carefully the history concumstances and requirements of the inhole case, of the Indians, nor mether the request of the Indians, nor that of Messon Haynes and Lowe could be granted and I formally notified the Indians to this effect, and Mr J C Haynes also, for Messon Haynes and Lowe. The Osooyos reserve is to be as follows all the vacant land in townships L and

all the vacant land in townships L and LI bying east of the Otheragen river and osogos Latte also a strip bounded on the southwest by Osogos Lake, on the northwest by the mountains, on the northwest by the Mountains, on the northwest by the Southern bouldary of township [1]

and on the south eart by Mr Krugers preempting.

also a feshing station at the foot.

of Day Lake about 20 chains unde, Extending

cision 16 aust 21 Hwy; 1877 Resins 9 Cet: 1870.

23 12.610

from the foot of the latte, so as to include both sides of the Ottinagan river as far. South as the creek - the northern boundary of Mileayan's preemption claim.

These Indians are to have. Whatever water they require for cinjation or other purposes from all available sources of water supply subject however, so far as the extension of their reserve is concerned, to any legal rights to trigation water acquired by other persons before the date of the decision of the Risone Commission as to the Osvojos Reserver.

Gilbert Malulu Tervat

March 15 March 15 In referring to the Minute of the Decisions of the former Commission in 1877 respecting the Osogoas reserves, I found two townships described as 5" and "6" in the copy. guen to Me Lenihan which should have been "I" and I.I". I wrote to her Auderon who lives 22 miles along a good road from Victoria to inform him of the fact as he had been a Commysioner and his son was the copyrist, and of asked him to be good enough to find if the copy given to the Principalforeru: L. Vankoughmet Erg Defentry & superintendent general of Indian Affairs Williams

: ment contained the same blumber.

The arizened draft, made by was correct.

Mer Anderson peplien that he would take steps to see the copy at the Land office, but that as it was the winter season I should have to pay the enfeure of his going to Vieteria

I did not reply, as he said he again, would write to me, but in my own mind, I thought it reasonable that carriage here each way, and perhaps for 2 days board and budging might be paid.

Mr. Anderson has suit me are account of which the amount is a copy. I have

27

refused to pay it.

Jam sorry to how to report to report to often from my own province a want of appreciation of what is reasonable and past as regards expenditure. The blunder was found also, in the Princial copy.

Jam. For,

Jour oled; Sewant

Whent Malulus Theoat

Tournissing

ne

28 copy

Carriage hire and enpures in
Victoria of Mr Anderson

late Dormmen Commissioner,
on burnies connected with

the assignment of the Osogovs

reserve.

8 days c \$5 \$40

7 Alex Canderons

Victiona 4 March 1878

Alex C. Indusor & Shearth for below Comment corporable for Boninea Government corporable for half for Separa of Comsuper. Day both in the amount in the service but the formation of the services but half - What humber of trules but half. What humber of trules

IONTREAL TELEGRAPH Sent

MONTREAL.	TELEGRAPH	COMPA
JUNIACAL	ICLEUNAFII	COMILE

INCORPORATED 1847

Connects with all parts of the United States, Maritime Provinces, and with Cables to Equapolatha a OFFICES IN OTTAWA.—Main Office: Telegraph Buildings, Metcali Street. Branch Offices: Ballament Bound During House,—Albion Hotel,—Battle Bross,—Union House,—Exilway Stations,—and Bridge Street, Cheffices.

Sent by Rec'd by.  Company for transmission, subject to the terms and condition on their Blank Form No. 2, which terms and conditions agreed to by the sender of the following message:  Lakes Darkey Green Sir Hilliam Allia	printed ave been
JAMES DAKERS, SEC. SIR HUGH ALLA	N, Puss.
NoTime	,
By Telegraph from	
Tollen sazere und & two	R
To Con Finance and	*****
	******
Me, Cander	
(acce/	
	•••••
Constr. National Constraints Substraints - Configure	······································
	````
·	·•• • • • •
	•••••
	•••••

(28B-C)

Men Comment of Schench for Witchen

Witcher

Boninian Government corporable for half life separa of Commepin. And MARA

Market of Supera Service MARA

Market of What humber of knowles

Recepany.

Dece AND AND AND AND STATES.

he Commispenie lenderson I Islamite. the Dominion Share of Indian Land Commépin Répenser à Haitiste Columbia ap 6 th 11 hand 1877, a. follows: 1. Salaries & Bours of Consuperior lips leaving Pungacub Feda Egguphunt.
Waking Gapander ath
fild - f 12h days. Induding
Salane John and

(Form No. 1.) MONTREAL TELEGRAPH COMPANY. Connects with all parts of the United States, Maritime Provinces, and with Cables to Europe, Cuba, &c. OFFICES IN OTTAWA.—Main Office: Telegraph Building Metcalf Street. Branch Offices: Parliament House, Russell House, Union House, Albion Hotel, Battle Hoss, Rolean Street, Clarendon Hotel, Hamilton Bros., Sussex Street, Queen's Wharf, St. L. & O. Lower Depot, St. L. & O. Lower Depot, Bridge Street, Chaudiere. SIR HUGH ALLAN, Pass Ottawa, Mar By Telegraph from Chance of total Expenditure March roughly as follows (Walarias & Board bafore de parture Twenty for hundred dollars permient field dollars working Expense Dy Que days uncluden

CAPITA \$2,000,000.

NUMBER OF OFFICES, 1450.

Connects with all parts of the United States, Maritime Provinces, and with Cables to Europe, Cuba, &c. OFFICES IN OTTAWA.—Main Office: Telegraph Building, Metcalf Street. Branch Offices: Parliament Rouse, Russell House, Union House, Albion Hotel, Battle Bros., Rideau Street, Clarendon Hotel, Hamilton Bros., Sussex Street, Oneen's Wherf, St. L. & O. Lower Depot. St. L. & O. Upper Depot, Canada Central Depot, Bridge Street, Chardiere.

Sent by Rec'd. by	Company for transmission, subj printed on their Blank Form No have been agreed to by the sende JAMES DAKERS, Sec.	ect to the terms and condition: 2, which terms and conditions of the following message.  SIR HUGH ALLAN, Pags
Check		
NoTime	Ottawa,	187
By Telegraph from		
To Qularico	•	
hundred da	,	
Lifty dollar	o pe	r daz
accounts -	in Perce	arakion
Provenceal	- Goat	( Oago
	•	
Mules Meces order in Co	e ne C	-and
transport		
annedeale C	? ?	
ace	C.C.	derea
	Ocleep	

State Expenditure of Communique

State Expenditure of Communique

up to date - are mules heapany

hotenth standing order - Council

of 21 Irlinary -

Department the Interior Otherson En Monet 'yy

New Controlerson En Down Commissioner Six Victoria B.Co Son Mills have the hour to acknowledge The receipt your letter of the 8-int stating for the information. It In Juff Jeneral Phat The Indian Reserve Commissioners were then drawing up a report of their sprucedings plans and other documents you Expected to forward in a few dougs, together with your account of Expenditure and vonehers; and sufferting that, he view of the whended operations of the Commissioners during In Coming oumner arrangeleuts - should fle made between to Department at Ottana Steacove from the proposed at the state of Mula According to the Constant of the State of the Constant of the same of the Constant Oumet.

## MEMORANDUM.

In Sproat Could hop at the Interior,

Som Sproat Could hop at the date of hom

Auderson's letter (5 march) have received

the letters addressed to him an 34 9 Brah

informing himself to soller Courts of the

passage of the O.G. te Change in their

work. [Vide File 7,567] Stankonfluet

Aff 24

British Columbia 25 MAR 77

Victoria 13. Co. 5th March 1844.

Siv,

you from our bamp at behinaining on the 14th January; and have now to acknowledge the receipt of your lelegram of the 9th February, notifying a credit of \$5000000, which has been duly carried to account with the Bank of British bolumbia.

Having completed our operations up to this point, we are now engaged in drawing up a Report of our proceedings, which

The Houorable The Minister of the Sulexion Ottawa. Canada. which, with accompanying Plans and other documents, I truet to forward to you in a few days, together with account of expendedness and Vouchers.

Trevious to our departure for the Interior of the Maniland, whether it is our intention next to proceed, we purpose negotiating with the Malives resident on the Reserve immediately adjacent to Victoria, with the view of endeavourmig to get their consent to aw exchange of their present location. for one at a greater distance from The Lower, where they will be less subject to the evel influences which, at present affect their - In this underlaking we are not confident of munediale success; but with the cooperation of Mr Superintendent Towell we hope eventually to

succeed.

## **MARGINAL NOTATION PAGE 36**

[This notation is in faint, almost illegible pencil in the original; some is lost in well of book]

Mr. Sproat at the date of this letter of 5<sup>th</sup> inst could not have received [?] the letters of 3 & 9 Inst informing himself & brother Comm<sup>rs</sup> of the O.C. with [?] changes in their work.

LV

[N.B.: this marginal notation appears to be the essentially the same as the remarks on the memorandum at page 31a]

<sup>&</sup>quot;LV", Lawrence Vankoughnet, Deputy Superintendent General, Indian Affairs

succeed.

My special object, however, mi addressing you to day, is to bung under your notice the fact, that a sale by auction, of several Mule trains with accombrancels, now in the vicinity of our intended " summer operations, has been advertised by the agent of 6. I Nachway Survey here- The sale will take place about the 1th april. respectfully suggest that it would greatly economise expenditure if a certain number of these mules could, by arrangement between the Departments at OHawa, be reserved from sale and assigned for the service of the Commission at a moderate charge. In this way the bash outlay for the purchase of the necessary pack animals well be avoided, and the want supplied

BM

by the transfer of animals already in the possession of the Government, which, if sold, well be sold at a great sacrifice.

I cannot yet state what mumber of anumals might be required; but should you approve of the suggestion made I beg that you will take the necessary steps to give authority in the matter-Toosebly twenty Mules or more might be required; but while asking for a certain latitude the Commission will of course confine its demand without he narrowest huch. The authority to apply to

The authority to apply to Mi Robeow in this matter, if granted, would require to reach us by telegram as early as possible, it-being our intention to proceed to Vale, where the hules would

have

have to meet us about the end of March.

Thave the honor to be - Sir,

Your most obe dient Servant,

May T. Anderson.

Judian Peserve.

Telegram.

Ottawa 13 Febry 1877

Lo a. C. auderson Exf. Ludian Commissioner Vistoria BC.

Fine thousand Dollars placed at-

( Sg ?) EA Meredith.

No 737 IB.

Ottawa 6 th Sety/y;

So, alescander & anderson
Indian Commissioner

Victoria

Bb.

Please state what funds absolutely
necessary

Namid Inits

AMM (Signed)

David Inits

buccediate

## MEMORANDUM.

Judian Branch,

To Deputy Universe Indian Branch,

Other Duterior Ollawa, Jelij 2. 1879

Indian Commissioner Anderson

B.C. asks for for Addies Credit to be
wired to Vile Johnila, for Commission

Ke do if happapering any amount
but simple the for "Comple Credit

to Hold indiaphiate Requirements "suchas
"Vervales "Vaje, anaph produces, and to prosecute further
"duties with delay."

The Markon places

Markon p

·

Butish Columbia 42 Sorde-Shoe Ray Chemainis M 17th Sunnay 1877 I have the homon to acknowledge 1425 JB your letter of the 26th Sceember, of Covering Gazette Swelamation with ugand to the mysersion in this Sevence, of certain clauses of the Indian act.

Trevious to the receipt of

1425 Jep the above your letters of 27th and

1425 Jep the Hovember has allo been received, and a Copy of the last was the Jame day (21th December) trendmitted by the Tommissioners for the informa. tion of the Servin cial Sourment. in a position to state to you Commission, so far, have been attended The Sounable The Minister of the Interior Attawa Intario

attended with marked Jue. Cell ; and wherever we have frake a general feeling of Satisfiction at the well had been manifested. Owen to the discomforts of our position, however, and the many empediments that recedencity ande, it had not been in my Juwer to Convey to you derectly, intimation of our progress - Therefore Inquested D. Pawell to do do vicariously from time to time, be completed after our arrival in Victoria . At this place we have been delayed longer then we expected, owing to complications which, owing to plat replect of an obvious prhey, his ansen Tohite Settley in the neighbourhow. To Thengthen our hands, and to establish before the Undians the authority of the Commission, we Judged it politic to call upon the Troverseil Government for the support, by the show of force only, of effect majesty i Gunboat, the Portlet", in order to enable us to larry out in a pacific and effectual way our determination at this point, which

we unanimously regarded as a test point, upon the ducudaful and resolute management of which the Subsequent success lif the Com. mildion will greatly depend - Chopy four letter to the Trovenent Soverament with seference to this Subject is herewith Enclosed, which Sufficiently explains the position. Ishould not, however, have entered so largely, at present, upon this subject, did I not Jurceive that the newspapers of Victoria have got hold of a very enomends and exafficated version of the whole mutter, which, reaching you usefflained, might have caused anxiety Asit is, the Commissioners, Though their action would have been aided, and delay avoided, by the detention of the Toutet' for advised, and eventy have justified their opinion - have been able first perfected. The tresposing Seners will, they thust, be Consplitely semoned today, and tomorrow they propose moving to owitchen.

The Credit given to

the formussioners, together with the proportion further advances by the Provincial Evvernment is now rearly exhauster - a Sunt. On our arrival in Exitoria, probably about the end of the months an immerciate. Credit wifindispensable, as well to key wases of surants and other habilities as to met diaft upon account of Salary be, and to enable the Commission to perseente its further duties without delay. Therefore respectfully Suggest that ample Veredit to met immediate requirements be advised by telegram. with Vouchers will be duly dent from Outoria. There the hour to be Your most abedient fewant Alex T. Andryon Chalafelines .

Copy 50 Storse Shoe Way Chomaines 7 de Stan 41847 The Pen, a lah. Ket hite of Indians in spite of our Kindley warnings and semons hances, and notwickstanding their own promises to and, laving failed to serve their fences from et lands quolite Bren in this district, it becomes accessing in our opinion, that their fences should be emmediately removed, in such the manner as the Government may then the fits Mr. beg leave to Enclose extracts from our formal in reference t our denline p so fan mit the tribe. It case is a very It is that for demple one tite whose chief, willigh is on Super Bland where they may faing

doin un occupied lands, but who. by the favor of the Twocomment. having got å small fishing reserve on A Chemainin River, have made that fishing reserve a sucleur for as Series of aggressive acts against owned. The tite lave to grievary. Their own reserve is clearly marks out, and its lines, for many goars have been thoroughly known to them. Enclosed is a Sunmany of the Indian population of what may be fairly called the Indians of the Chemains triber difficulty und the Pen, a. Cal. Ket oar fioliag hes been to make the orter tribes an tent and to isolate the Pen. a. lah Kuli as offender against the law-This policy has succeeded so far, that while contine this letter it they facot his come

to the Camp, evidently angions to day by another the young men, wiflerenced by another theif to, ack ( son of a very worthy old chief of the same hame) decline to book him in se. having the fences. Joeof his lotten a conse to visit again the main Tillage on tuper Island in boarch of help from others of the tribe in the semond of the fences. These efforts hay on may not duccaed -Our respectful recommendation is that the Toversment should cause these fences to Re semoved immediately, and proba-bly Wednesday will be a good. day for the operationprobably be a mue police affair, but in other knatters a demonstration of force is often weeful, and we

## **NOTATION PAGE 53**

[In bottom right hand corner of page]

[Mem: - Accompanying this letter the Dom<sup>n</sup> Comm<sup>r</sup> addressed M<sup>r</sup> Comm<sup>r</sup> Powell, under semi-official cover, stating the main facts of the case, and referring him to M<sup>r</sup> Elliott for copies of the above Xc - At the same time the letter to M<sup>r</sup> Elliott was left unsealed for D<sup>r</sup> Powell's perusal, and the bearer was instructed to show it to D<sup>r</sup> Powell, before sealing it for delivery.

**ACA** 

<sup>&</sup>quot;ACA", is Alexander Caulfield Anderson, Dominion Commissioner, Joint Indian Reserve Commission.

<sup>&</sup>quot;Xc", means etc.

くてき would therefore accommend that the Senior Officer of It. M. Ships at Es. quinalt be requestro, às conserient, to send a gunbout to Arros Shore. Bay, from which place afterwards she could pay a visit bet Pena. lah. Kut village on Kuper blands Tre have been steen diounly patient and brokerate in our Conservation, with the Fen, a. lak. Kuty, and we believe they quite understand they are in the corone Tours faichfully, , 5° Alex. C. Andron Dom Com A. M. Killy Prov. Sm. ,5% 9. M. Sprout fourt on? 5 Hon A. C. Eleit You Seet Victoria

No. 8/32. 22x 7936. ACTION. ACTION CONTINUED MEMO. DEPARTMENT OF THE INTERIOR, INDIAN BRANCH. 187\_\_\_\_ Indiah Columbia 26/ast Victoria Blo. Enclosing minutes of decisions as to Andrau Reserves in Victoria Lupty. 16 May Lett to Maudina

May 16-17 alex Cauderson Ey Dom Land Com Shave the honor be direction of the Suplish to ach thereof of a lett Ryund by your oyour brother Comma Covering amuello of your becisions as to his Reserves in the Victoria Supty and to inform you that the hisps and Sketches which you sent on the 21 rich last has reached the DeptMan the Maps & Shelehes ben how I want the the show of the show of

M



9 dian Reserve Commission

Victoria

April 26, 1847.

Sir,

We beg to enclose minute of our Decisions as

No Indian Reserves in the Victoria Superintendency.

The maps and statches were sent to you by Mr.

Anderson on the 21st March. The Instructions

to Surveyors' have been handed to Col Powell to

gether with a copy of the minute of Decisions and
maps and statches duly signed.

We have the honour to be, Sir,

The Superintendent General of Indian affairs

Your obedient Servanto,
Cles. J. Muslerson
Onohi Por Sinlay
Oracl Sermon

Soul Commission

6-8



Minutes

£
Decision.

1877

Indian Reserve Commission

# British Columbia. Minute of Decisions.

1877

The following

In virtue of Commissions and instructions issued by the Governments of Canada and British Columbia, empowering us to fix and determine the number, ettent and locality of the Reserve or Reserves to be allowed to the Indians of British Columbia. We, the undersigned, having in each Case made full enquiry on the spot into all matters affecting the question hereby declare the following to be the reserves for the undermentioned Indian tribes respectively, within the Victoria Superintendency. (The Skwawmish Tribes have also Reserves within the Fraser Superintendency. The date of our decision in each case, is stated in the following pages

#### MISSING PAGES 62 - 80 (Part)

#### MINUTES OF DECISION FOR RESERVES 7 THROUGH 27, SQUAMISH INDIANS RESERVES 1 & 2, SECHELT INDIANS

[See "Third Copy" #1 at end of this volume, ILR #15135; Squamish pp. 2-9; Sechelt, pp. 10-11 (pt)] Dec 7, 1876

Muk-way-win
appens the Irray culse Reserve on Clan(Se Shell Tribe)

a small reserve of about ten acres on the west of Sorpoise Bay, Jervis Inlet.

pecifie le

Galth-Ki-yim. ( Se Shell Tribe /

a small reserve of about ten acres on the west. side of Porpoise Bay, Jewis Inlet

/ Burying ground/

Reserved on east side of Porpose Bay Jervis Inlet

Decrator 18 16

Klay-l-quim.
(Se Shele Tribe)

At the head of the marrows arm, Servis Inlet

Yo include the flat at the mouth of the river

as far up as the Rapids, about 45 acres; a small

patch on the south eastern side with house and

potatoe hatches about 2/2 acres; and a small tim
bered valley on the opposite shore estimated to contain

about 35 acres.

Decision 1876

Chick-wat.
(Se Shell Tribe)

A fishing station about three miles above

Alay-e-quim, Gervis Inlet, on the right bank of the

river, not to exceed 10 acres.

Dec 7 1876

Tchah-che-laith-tenum.
(Se Shell Tribe)

83

•

.

·

•

Opposite Boulder Island, Se Shell Inlet, Servis Inlet Contains probably about twelve acres.

Hun-nae-chin (Se Shele Tribe)

Stead of ducen's Reach, Servis Inlet.

Is bounded on the north by a true east and west line from a marked fir on left bank of western branch of river, on the south by the salt water and on the east and west by the base of the mountains, and is estimated to contain about 320 acres.

Decraron lo

Sway-we-lat (Se Shele Tribe)

On the northern side of the entrance to Princess Sousa Inlet, Servis Inlet, Containing about one acre

Che-loh-sin. (Se Shele Taike)

Decraise 1876

on north

#### MISSING PAGE 86 (Part)

THE MAJORITY OF THIS PAGE IS MISSING. THE ONLY ORIGINAL SECTION LOCATED IS THE CONCLUSION OF THE MINUTE OF DECISION FOR SECHELT LANDS 13 (originally CHELOHSIN 13).

On morth shore of Queen's Reach, Tervis Inlet con.

tains about two acres.

THE MINUTE OF DECISION FOR SECHELT LANDS 18 (originally SMESHALIM 18) ORIGINALLY WENT ONTO THE TOP OF PAGE 90, HOWEVER, AT SOME POINT THE LINE OF TEXT FROM PAGE 90 WAS AFFIXED TO THE BOTTOM OF PAGE 88 AND IT HAS NOT BEEN POSSIBLE TO SEPARATE THE SECTIONS.

On the west side of Inlet nearly opposite Inoorsum Bluff, head of Prince of Wales' Reach Vervis Inlet

About 1/2 acres on morth side of Village site small island, and patch of land for hay on south side of stream opposite island.

die 7. 1876

Hwaw-que-ahm of Skiriwhue-ahm (Vancouver Bay, Jervis Inlet) (Se Shell Tribe)

at the mouth of the stream.

per juston lo.

Smë-shallum (Se Shell Tribe)

a small reserve about two acres at the

morth east corner of Sender Harbour, Jervis Inlet.

Decraion 1876

Sù-ah-bin (Se Shell Tribe)

asmall reserve of about three acres at the

douth east corner of Sender Harbour

X

Dec 1 1876

Sal-la-loose (Se Shell Tribe)

A small reserve of about Three acres on the point opposite Gerran's Bay, Tervis Inlet.

THE ORIGINAL OF THIS PAGE IS INCOMPLETE. THE WORD "QUALICUM" HAS BEEN REMOVED FROM THE BOTTOM OF THE PAGE.

pecision/ becision/

## Comox District.

(Comod Indians/

Original Reserve Section IV Confirmed.

In addition a tract of land, situated opposite Sections XVI and XVII and bounded on the west by a line from a post marked Indian Reserve opposite the south west corner of Section XVII and of the same Course as the western boundary of that section, said line to be so chains long thence at right angles easterly to the main river, Thence down its left bank to its junction with The Isolum Thence up the right bank of the latter to the initial point. Should however the western boundary strike the river in a less distance Than so chains the river will form such point be adopted as the boundary The old Burying ground on Goose Spit is also allotted as an Indian Reserve, and is to include all the graves.

#### MISSING PAGE 94

### M.O.D. QUALICUM QUALICUM INDIANS

[See "Third Copy" #1 at end of this volume, ILR #15135, p. 18]

hanoose."

or

Thronowus 9

(hanoose Indians)

Reserve estimated at 140 acres.

From a marked bedar tree south 20 Chains thence true east yo chains, Thence true north to shore, thence westerly along shore line to initial point.

There is a small alder swamp in the north east corner and a small hatch of good though limbered land in the north west. The marked Cedar is a little west of an old rolling tier.

hote Entrance rocks bear about N 5° E from marked bedar.

Decravan 18/16

hanaimo.

(nanaimo Indians ).

The three existing Reserves Confirmed

In addition 200 acres & 18 and 19 R VIII Gran-

N.4

berry District

Decraion 1846

## Fishing Station

Setuated on the western side of and at entrance to Bay, in Section I Gabriola Island estimated to Contain about 2/2 acres of which about 1/2 an acre is cleared from a point distant 150 or Thereabouts and about S 15 W from south west corner of Indian Houses, about N 35 W 3.00 to marked stump thence about N 65 W 6.00 to marked fir, thence about N 30 F to marked balsam on shore Thence following shore line of Bay to point on shore line opposite initial post:

Small Rocky Island in Bay has also been allotted

for Grave gard

### MISSING PAGE 100

#### M.O.D.s HALALT ISLAND 1, HALALT 2 HALALT INDIANS

[See "Third Copy" #1 at end of this volume, ILR #15135, p. 21]


## Chemainis (LyacRoun Indiano)

These Indians live on Valdez Island which has not up to the present time been surveyed, and in con. dequence no reserves have been laid out.

The following Reserves have been decided upon viz-

One estimated to Contain about 1400 acres and bounded as follows - on the morth by Capt Wakes Military Grant, on the west by Sylades Channel, on the east by the Gulf of Georgia, and on the south by a true east line from a marked fir, which bears about N 30 E from the southern point of the De Courcy Group.

One at Shingle Point for village site to include fraveyard and garden's and estimated to contain about 40 acres



Lyachsum 1. R 3 Shingle Point & Partier Jass 5

And one at the southernmost end of Island for fishing station, consisting of a Nacky point, and estimated to contain about 3/2 acres.

## Chemainis

## (Yonkulahs and Lamalchas and Senelakuts Tribe.)

Jan. 18 1877

Original fishing station on Somenos breek con-

sisting of the eastern portion of Section 6 R VIII ~

Chemainis District Confirmed

In addition all Kuper Island with the exception

of M. Conn's claim of low acres.

Also Yent Island and a fishing station at lowichan Gap, at the north end of Galiano Island

Kuper 2 5

.

.

## Chemainis

Decisión 1847 Jam 18, 1847

1 Chemainis Bay and Sickameen Tribe /

Fishing station on river being portions of Sections

8 and 9 R VII and VIII Confirmed.

rights (if any) of M. R. Aughes.

In addition portion of Section 11 R VII lying west of river, heserve to contain about 300 acres at the Head of Oyster Harbour and reserve Containing about 20 yo acres extending from Chemainis Bay to Oyster Harbour, but not to include any of the land drained by Mess shotter and In: haughton, and subject to the

Meraion 1877

## Cowichan Indians.

The original reserves consisting of the following section.

are confirmed, viz:

Quamichan District

Decision 1877

RV S.18,16

R VI S. 15 16

R VII n.e. part S10. - e part S.11. - 5.14.

R VIII n/2 S. 10. - S. 11, 13, 14, 18, 16, 14



## Cowichan District.

Decisión 1847

this R. I. S. 11, 12, 13, 14, 18, 16, 14.

R 11. S. 12, 13, 14, 15, 16.

R 111. S. Y. 14 part of 15 part of 16.

AV. S.6

In addition to the above undermentioned lands are granted.

Jab 17:18/7

Quamichan District

R 11. S. 12,13,14

R 111 S.12,13,14,15,16

RIV S. 12,13,14,13,16 RV S. 12,13,14 E/214. E/216

W. part S. 10 west part S. 11. R VIII W/2 S. 8. W/2 S.g. s.e. /45.101

builton Jab 17. 1877

Cowichan District.

RV. E/2 11. E/2 12 E/2 13.8.14,15

-/2/1. E/2/2 E

in all my results of RVI S. 11.12, 13. W/2/4 W/2 15.

were 80 pm RVII S. 8.9.10.11 10

R VII S. 8.9.10.11.12.13.14.15 R VIII S. 8.9.10.15

Also a Graveyard to contain about half an acre, near the S.W. corner of S 16. R VII Quamichan

District, and five fishing stations to contain not more

than twenty acres each setuated on the Cowichan

River between Isartlan and Scutze.

Shawnigan District

R. V. S. 19.

Saanich c

Miciaion 1877

## Saanich Indians.

The original Reserves consisting of the undermentioned

Sections are confirmed, viz: -

Saanich District

South

north.

RIW S. Y. O and g. S. V

S.4,5 and 15 N.

W. Sod's what

R11 WS 4,8 and 9,5 v

S. 4,5, N.

RIVES 6,4,8,5

RVE S. 6,4,8 S

R. VI E S. 6,7.0,5 V

In addition to the above the undermentioned lands are granted; viz: Salt Spring Island Fulford Marbour South hart of & E. and d. W. 14 s of S. 53.

Mayne Island s XIII A at Helen foint

Saturna Island West hart of S XIII East hart of S XIII.

Pender Island. 10 acres at Day Bent to include Indian

Mouses, potatoe patches &c. but not to interfere with

M' Tod's wharf or houses.

Bare Island, Miner's Channel; Senanus Island Saanich

Inlet.

Saanich District

Decision 1877

R IW S. 2.3 N R IIW S 2,3, N

The Malahut Reserve situated on the western shore of the Saanich Inlet. From Village Point 20.00 southerly along shore of Inlet thence true west about 40.00 thence true morth about 160.00 to a point, (at a not less distance than half a mile southerly along - shore from the south east corner of shawing an Sistrict) thence southerly along shore to initial point.

Mechania 1877

## Shownigan District

Reserve to include two small streams with beach between. It is presumed that the eastern portions of S. 10, 11 and 12 R x Shawning an District will

include

Market Harling

include the land required. while

narch 3, 1844

Goldstream /Geohing Station/

at the head of the Saanich Inlet.

From a point on right bank of Goldstream true east through a large fir marked Ind Res. 18.00 thence true west to shore, thence up right bank of river to initial point.

These Reserves are shown in the accompanying Charts and Sketches and are more particularly described in our "Instructions for Surveyors." They are given subject to existing rights under leases or otherwise.

Victoria

British Columbia

April 26, 1844.

Sominion limmissioner archo montage

Sout Commissione

#### **MARGINAL NOTATIONS PAGE 120**

[Top left hand corner, in pencil in the original]

W.H.
Ack
29 Aug/ [initials unknown]

[Second notation]

For first paft of this letter see No. 8622.; also see acknowledgement 30 Aug/77 on same file HH

[Third notation]

I.R.C. Camp Lower Shuswap Lake 4th Aug 1877

First set of initals are difficult to discern

quely, and he fan successfully with our work. After having Settled matters him me shall housed to Otinapan, where we hust botime we hust to brevenue, with fatime the existing difficulties. We have had the bleadure of a visit from the Superintendent Senihan, who is now in Camp. We have conducted with their Sindeman; and it is Gentleman, and it is Settled that he shall now tent in his individual capacity as Superintendent, with the Tederves, in the Jame order in which they lave been dealt with by us Sinikan a memorandum of The Substance of the Several Export which blave reached to believe are mon or less founded on fact. The respectfully for his remark, on the Subject generally There the hours to be Your most obedient levent Chy T. Andigra Francisco Commysioner 8402

Placed on the bold of the Bills

#### **MARGINAL NOTATIONS PAGE 122**

[In red pencil in original]

Don't Copy LV

[In ink in original]

LV

[Initials unknown]

W.H.

Say [??] Supt Genl on his return
[Initials unknown]

<sup>&</sup>quot;LV", Lawrence Vankoughnet, Deputy Superintendent General, Indian Affairs

<sup>&</sup>quot;W.H.", Unknown

AC 8402018 Aley. le. Anderson Egh Dom Commissioner Victoria B.C. 6 July / jung AMMA Thave the honor to ack the receipt of a lett, signed, by yourself and brother Commissiones under date the 11" let, Covering for the information of the Super Gent Minute of decisions for reserves for the Survivies at Sooke Alle Sfler and Beecher Ray together with a sketch of the latter. Went with do and brother Commissioners will be brought under the notice of the Supt Seul on his return to the real of Goo!

Mohowe ach say will be brought ander Suppleal; hotels

Dent

\*\*

.

.

.

.

.

Indian Reserve Commission 124 British Columbia
Victoria II Juine 987 We have the honour to enclose Minute of decisions for reserves for the Indians at Sooke and OSeecher Pay with sketch of the latter. The farmer is in a surveyed district Copies of these have been given to Colonel Smell. Our nego crations with the Indians at Equimall and Wictoria are memfolite. We leave to morrad for Kambooks. Vir, Joursbedient Sewants
Alex Therefore
Sommer Town The Honorable
The Superintendent Gewal Susprost Tout bomminiale

# MISSING PAGES 126 - 128 (PART), 130 (PART)

# JIRC'S AUTHORITY (Page 126) M.O.D.s SOOKE RESERVES 1 THROUGH 4 (Page 128) SOOKE INDIANS

# REMARKS ABOUT NEGOTIATIONS WITH ESQUIMALT & SONGHISH INDIANS, SIGNATURES OF COMMISSIONERS, DATE (Page 130)

[See "Third Copy" #2, ILR #13329]

Indians of Becher Bay

The following lands are reserved for the use of these Indians.

Metchosin District

SXLV, XLVI, XLIX, LXIV and a tract conToining about 220 acres to the west of and
adjoining SXLIX. The Burial Glounds at
Creyke Soint, the Rocky I sleps in Becher
Bay and opposite SI. Figure 4 Sisters

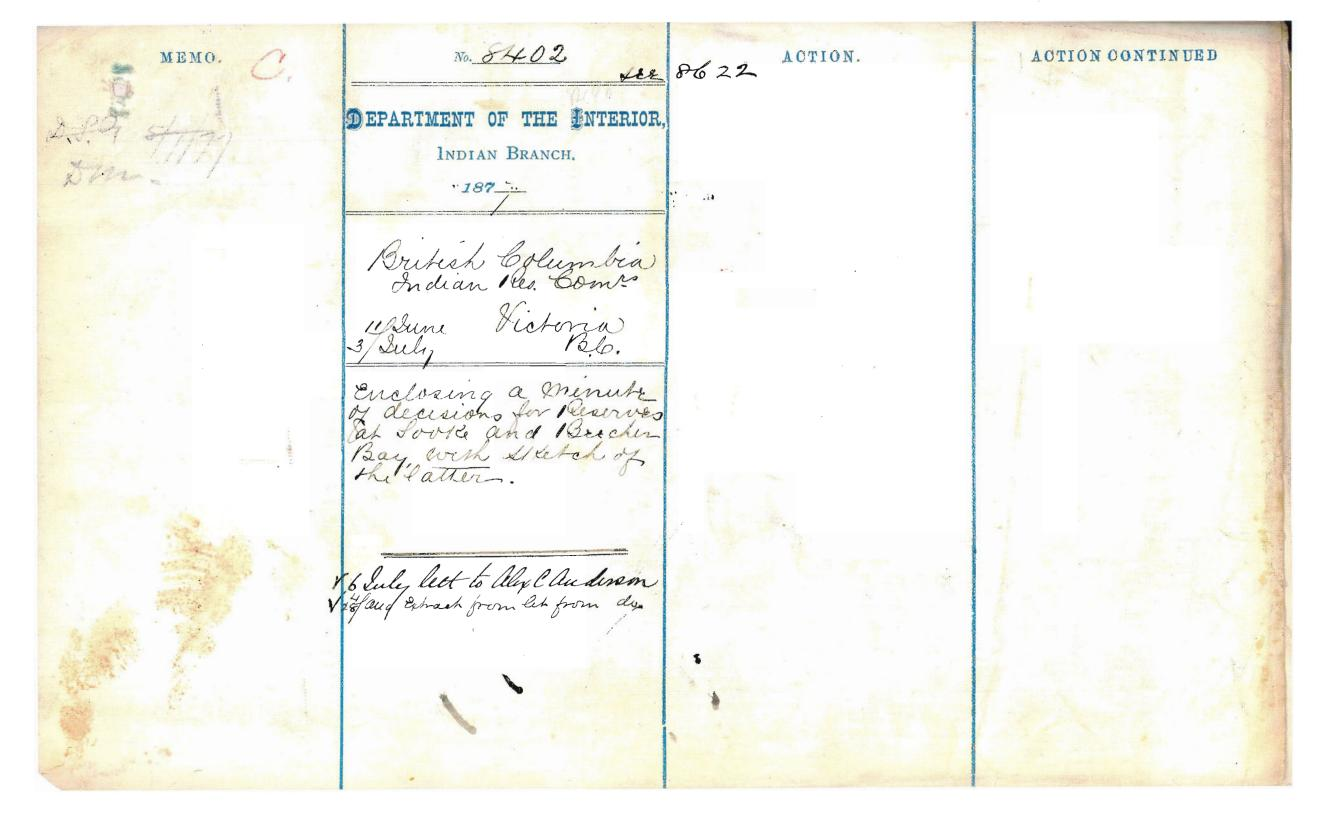
a Fishing Station to Contain about of acres on the Government Reserve S.CX at albert Head

XLVI. Reserves for Beecher Bay Instans Alex Thederson XLIX. Aroho motivilas Sur Shroat Berher Bay. Sout fommissioner Edward Mohum C.S. Surveyor to Ind. Res. Comm

M. 8496 018 26/hely/yy Alex 10. Audereou Eegh Donn Bornmesioner Puctoria Myer Sob. I have the honor to ack the receipt of a letter signed by gourself & Im G. M. Sproat, under date the 27 Welt, covering mintes of the decisions of the Commissioners at Misqueau & Burrarde Vulet with Map shewing the Ansgueeau & Squamish Suddans at Burrard Sulet & elsewhere. your lett will be She brought under the notice of the Super General on his return to the Seat of Loverment when the  $\mathcal{A}M$ question of Inverying the huite of the Reserves assigned by the Courts to the Sudiane will beceive Consideration Retur Amphin

Don't copy In howe. ash & say that the question of Surveying the linits of the Reserves assigned by the farmasioners to the Indians will be submitted to the Superintendent feneral for Considera on les return. Hanhondhuel Dog &

Googh



# **MARGINAL NOTATION PAGE 136**

Query only one map rec<sup>d</sup>

LV

[In the original, this notation has been crossed out in red pencil]

Antist Columbia 136 Indian Pederre Commi Camp Chamborps Bli June 27th 1877 The ferring to a letter, explanation of our movements, to be written Subsequently to this, but by equal mail, we have to That that, while detained at hew Westmentter on our way up to this place, we the Provincial Commissioner, of the opportunity to re-visit Burned Inlet - there to arrange cutainguesting Connected with our addinament of land in hovember last, which, in the face of an unrecorded military front, had interfered with our decisions. The now enclose minutes of one Decisions at musqueeam and Burrando white with maps, after afwhich live alway hen sufficion to her Cheficientendent Sinihan. The mass show the assignments made for the Musqueram, and Sgulwnich Luciay, in Burand Inlit and elsewhere, and may The Sonowble The Sonorable
The Superintendent General
Of Indian Coffairs
Ottown There

be regarded as our final decision. except only as regards the family of Supple Jack, a Squawmich Indian ( of eforce Sound ) now residing in Thinando Intit, and an alleged intuder, afreent date whom the Point At the Entrance afthe Harbours - a Sovernment Reserve, apprently for Imperiol his family the land they man and from home at the period of one that the period of one to hasty visit) we were confelled to postfone: meanwhile having elecured to them the annolist Eight of occupation pending Weth other minon differ Cutters in the Same veently ve me were enabled to deal Satisfactorily with to the Ludia and their white neighbour that, whitever may be done about anaying the Received generally, it is our decided opinion that, in Such places as Burnard Sulet, and indeed elsewhere, no time should be lall

lost in defining, by account Ouver the precise limites the Theres assigned, an endicating the Same by durable forthe of (Edar (when promult) We day Cedar, for we notice that in many cases, when the ordinary prine of the Country had been employed the posts have rotted, and, the lines having beene oblibioled, all tice former Juney his dient.

Planton Cedar posts, on the
other tand, of a dequate dinien.

Sind, are profamilt deeps
for a very long, period. We have The In Shoat Sout Journe

139 Ketim A

Minute of Decisioned (2) In virtue of Commissions and instructions issued by the governments of Panada and British Columbia, empowering us to fix and determine the number extent and locality of the reserve or reserves to be allowed to the Indiano of British folumlia. Me the undersigned having in each Case made full inquiry on the shot into all matters affecting the question Hereby Declare the following to be the! resures for the undermentioned Indian tribes respectively Muskweam Muskweam tribe Inginal reserve as per official map Confirmed and an addition made of lots eight and nine north west corner of Dea Valand. V

# **MARGINAL NOTATION PAGE 142**

[First notation in green pencil in original]

Now FL > 167-4(17)7)31)

[Second notation, in pencil in the original]

See F. 88078 for amended Minute of Decision of Capilano Creek Reerve - Ref. 102646

False Creek 142 (Thawmish tribe) Original reserve confirmed and increased by) running true north from the north west post to sea thence following shore line to north east post of original reserve. Addition Subject to rights of timber lessee." Jew Boll of the Company of the Comment of a tract of I by the addition of a tract of land bounded as follows From the northwest Corner of lot 264 by a line running true north to its intersection with Kah-pil-lah-no breekt thence down the left bank of Creek to northern boundary of original reserve Munce eastorly along sail boundary to its intersection with the western boundary of lat 264 Thence north up said boundary to initial fromt. mission

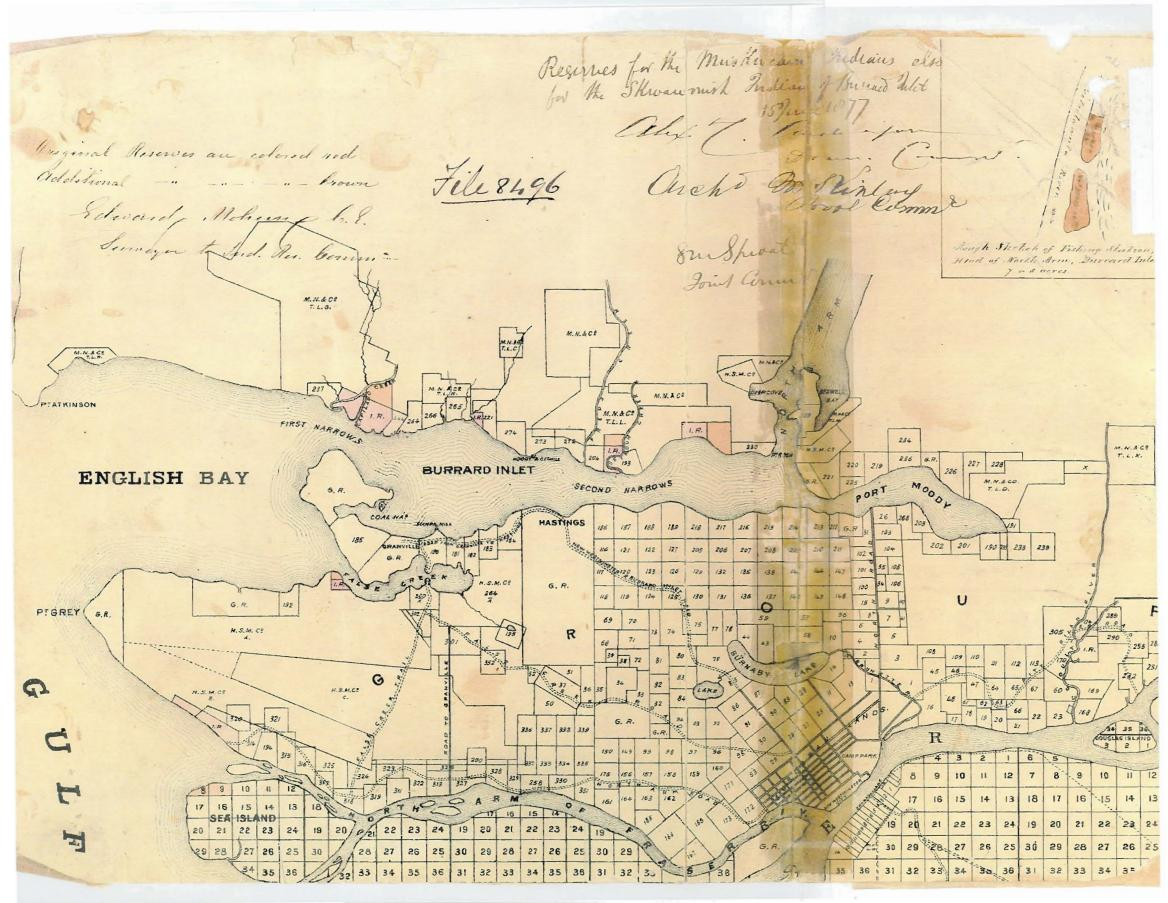
Mission Reserve Qurrard Inlet (Thwawmish Tribe) Original reserve as per official map Confirmed Teymour bree 18'
Burrend Inlet (Thwawmish Tribe) Original reserve confirmed and increased to by running from the north west corner true north twenty chains thence true east to Seymour breeks thence down creek to north east post of present reserve. Addition Subject to rights ftimber lessee. Near North arm Burrard Chlet (Monomish Trike) Original reserve confirmed and increased by Sunning from the

Near North Arm (Continued) north last corner post true east to the eastern boundary of Messel Moody helson & Co's timber lease Thence South to the north west Corner post of lot 230 thence along the western boundary of said lot to the shore Thence westerly, along shore line to the South east Corner of original reserve subject to rights of timber lessee. Fishing Station at head of Morth

Arm Burrard Inlet

(Jse-laila-watash) (Skwawmish and Mus Rweam Tribes) Tituated on the left bank at the mouth of the river and estimated to contain about eight acres. This being a new reserve, we give a rough skitch of it and the following particular description. From

1480 From a large hemlock marked ! about two chains above an Indian house on left bank of river true east to base of mountain thence following base southerly to end of flat thence up stream along shore line to point of common cement and in addition to the above the smill grassy) island at the mouth of the river and on the eastern side of the main channel. Aly January on million arch? Motherlay 8m Sproat Sout Commissione ! New Westminster Sutish Columbia 15 h June 1877



Indian Reserve Commission:
Ogribish Columbia
Vietenii (2) May 9 1870 We have now to endose herewith, the Commissioners Minutes of Occision as to Indian Reserves allatted to several tribes on the latter hart of 1877 together with thether of The Netches do notinclude certain matter, which The Minutes will show are left open. Me un . Lu. Jun oled Sewants alf ander The How The Superintendently event J Indian affins Stawa Sufficient



Indian Teserve Commission-Fraser Suformtendency 1844

Afinuts of Asecisions -

instructions is such by the Governments of Ganada and Butish Columbia empowering us to fix and determine the number extent and locality of the Reserve or Jesures to be allowed both Indians of Butish Columbia. The the indians of Butish Columbia. We the indians of Butish Columbia.

into all matters affecting the question Hereby Weclare the following to he the Reserves for the undermentioned Indian tribes respectively. The date of our decision in each case is stated in the following pages Morth Thompson Tiner \_\_\_\_\_ With Thompson and Cance Sake Indians, which tribes agreed tohave reserves in Common A Specence situated upon the Motto Thompson Jener bounded as fallows, not . On the south

East by the base of the mountains, and on the west by the Morth.

Thompson Times as far south as the initial point.

South

If piece a flund fortif chains square, adjuming the above Reserve, at the <u>New Mand the New Mand the New Mand the Mew Mand the Mew Mand the Centre at the coal outer of on the bank of the acek, where a small tree is marked with a broad arrow.</u>

The following feature stations for the above Indians and in so far as the Garners Price and Sein's breek fisheries are concerned also for the Nambooks Indians. Vist. Fruit acres on the left bank of the Moth Thimpson Piner, near the little Host, Andready

appasite the moult afetie Mehalliston

breek, also fine acres on the left bunkafthe Garriero Tener and about

four hundred youds from its mouth, also fine acres on the left bank and

at the mouth of Sevis Check.

A Reserve is also made of the old Indian settlement at Canal Sake but the precise boundaries must be hereafter defined, as the formula owners have not been able this season to visit lance Fake

Hamloops Indians A Feserve as fallows right. From the south east comer of township 109 two north, seven miles, thence time west about six and a half miles to the left bunk of the Moth Thompson Hener, thence down its left bank to its junction with the South Thompson Times, thence up the right bank of the latter river to the south west past of Sat 443, thence up the west bound - anj afsaid lat to its north west comer there smountly to the southern boundary

aftownship 109, thence true east to instead

The reserve to include

- Kamloops -

all

all the land within the above foundances with the exception of a preceoust Saul's Greek, one hundred and sixty chains by trainty chains, Known as the Schiedam Hanch A fishing station at Bartlett Newman's pre emption on the Hamloops neisla road, also a teach of wood land on the North Thompson Hiver as may be breafter marked out by the Indian Heserne Commission, as the undersigned were this season unable to visit the place. Note. These Indians urgently desired H " a small hay mendow to the north each af their reserve before the Commissioners were unable to weit the place this secreon they promised that the Indian

The forcer right afthe Indians as the ablest owners or occupies afthe soil to all the water which they require or many require for anytion and other purposes from It Dauls levelt and to sources and northern tributary is, so far as the Commissioners have authority in the matter, declared and confirmed to them.

Meadman's Creek -Meadman's Greek Indians The boundaries afthe Pesence are as fallows, out. Commencing on the right bunk of the Thompson Timer at the mouth of a gulley, which passes a little to the nestward of the ruins af an ald house at Sates Hat, theme up the gully about three miles and a half, theme ne a north westerly direction parallel to the general course

af the bleadman's breck valley tatte

right funk of the western branch of

A Ceadman's breek, themo down the right bank of said branch to its intersectific with

the sestion boundary of me Soffmaker's

hreempless

fre emption claim, theres southerly to. south west past of said claim, theree along the southern line af claim and its continuations for a distance of fortif chains easterly from main creek, thence south easterly, parallel to the general course of the Weadman's breck valley, to the right bank of the Thompson Piner, thereo down the right bank of Einer to metial fromt.

The prior right of these Indians to all water their require or may require for verigation and other purposes from Aleadman's breek and ets tributaries and from such adjacent sources of water supply as may be described by the Indian Reserve Commission on a further

examination is, so face as the Commis = seeners have authority in the matter, declared and confirmed to them

174

South Thompson Spiner and \_\_\_ Salmon Arm, Great Shuswaf Sake-South Thompson or Niskahnith Indians Old Hesence on right bunk of

South Thompson at Nickalimeth Greek, confirmed as fallows. Commencing at the south east comer stake marked II I No I situated at the junction of the north bunch of Wiskulmilth Creek

with Thompson Piner fallow the meanderings of the stream to four

large cottonwood trees, one af which is

broken affhalf way up, blazed and

marked & IR not, cross to south

branch of Wiskahmillto breek n sif w,

taking in the Indian palates patches

boulder

boulder fifteen feet square stands minionallo, from this point fallow the meandernys of the stream to S. E. comer stake at the mouth of niskahnelthe breck In addition a stup of land separated by the South Thompson Spice from the Old Reserve and on the left bunto, parallel to the general course of the hiner, commencing at a rocky bluff, immediately opposite mrsrahames develling house, and recurring north easterly to the southern boundary of mo m Bryan's claim with a width afabout a mile, from the bank of the river. This addition take subject to such provision as the Indian Partice Commission on fulter examination may

make to enable neighbouring eabils.

Settlers to abtain timber fee of east

for use on their farms for farm buildings,

fences and fuel and for these purposes only

In addition a resume on Balmon

Orm, Great Bhuswaf Sake, hereafter

described in this minute is quien to the

Mistahneth Indians in common with

the Settle Bhuswaf Indians and the

Medams Sake Indians

The free right of the Medialmetto. Indians as the aldest owners or occupiers af the soil to all the water cabult their require or may require, for verigation and other furposes from Medialmeth Sake and breit is, so far as the formationers have authority in the matter, delared and

and conformed to them, subject only he the water requirements af the adams Sake Indiano on their adjacent reserve: and as regards the abovementioned addition tathe ald Hesence, the Miskahulth Indians are taliane what they require af the water from the breck which flows into the South Thompson Piner near the house of mulchase, subject to the water requirements of white settlers who have recorded water from said onch.

Adams Sake and South Thompson Mines and Salmon Arm. Great\_ Thuswaf Sake Adams Sake Indians\_\_\_ Old Resone conformed and take bounded as fallous. Commencing at the north west comer stake marked as. IR, situated on the east shore af Adams Take, minely seven chains from the outlet of Adams Pines, fallow the meanderings of sake and Adams Rinco to mouth of small week, at which from a large cottonwood tree is blazed and marked A.S. IR, follow the meanderings of creek on smyle and a quarter to where it facks. The east

koundar

boundary runs along the west fork of stream to its rise and arrows face of mountain until it outs the Morth boundary line. From this from the boundary runs to intent from on the Take. Spesiles the above the Adams Sake tribe have fifteen chains square affected on the west shore of Sake about twelve miles from the outlet af Adams Spines. An addition of festeen acres for a fishing station as shown on sketch is given, to include the point formed by the Sake and Adams River. at the commencement of the right bank In addition a tract offand

bounded on the east by the South Thompson Tiver, on the south by the Miskahnith Reserve, on the west by the creek falling into Niskahnilth Sake, and on the north by Settle Thuswap Fake and a straight line from the south western come of take to the above ereck. To include the enhale of the land bounded as above, with the exception of a piece of land Of containing three hundred find twenty acres said take owned by m. I Worker. Also a strip of timber land commencing at the north east corner of the Sittle Dhuswaf Sake and extending from the portion of Sittle Thusing Sake Indian's Reserve (now occupied by Jim)

Southerly, along the eastern show of lake a distance of two miles with an average width of a quarter of a mile Un addition a Nevence ou Salmon Arm, Great Thusway Sake, hereafter described in this elfinite, is given to the Adems bake Indiano in common with the Miskahmilth Indians, and the Tittle Chuswap Sake Indiano. The right of the Adums Sake Indians to all the water which they Require, or many require, for irrigation and aller purposes from the oreck forming the western boundary of their Peserve lying adjacent to the nickahnilthe Reserve

und from Miskahmilthe Sake is, safar as the Commissioners have authority in

Deiser 14 Magust 1844

Thurway Sake and Salmon Arm -Sittle Thurway Sake Indians A reserve bounded as fallows. From the mouth of Adams breek southward along the shows of the Great Thusway Sake, down the right bank of the South Thompson Times to the Fittle Sake, along the Mothern and Western shores af the Sittle Sake to a rocky from about half a mile be good the south each post of the ald Reserve, thener westerly about a mile to include the points of two grassif ridges, theree northerly to the north west post af the ald Revence, thence fallowing base of hill (to include heart) to adams

Tittle Thurwaf Sake, Great -

Creek, thence down right bank aflewerk

Homall reserve at the north eastern comer af sittle sake, and bounded on the west by the left bank af the South Thompson Jiver, on the south by the shore of sittle bake and a strought line running from the north east come of Sake through a rocket bluf, and on the north east side by a straight line across the valley of a small creck ( Jun's breck) and by the base af the mountaines le include a small frairie and all the flat land at the mouth of

the orcet.

Also a teach of about twenty
acres about three and a half miles up

the

the last mentioned oreth where there is

a meadow.

A truck at Scatth Creek, bounded as fallows, from the mouth of Scotile breek earled one mile along shore of lake, thence mortherly to a Evely bluff, near which the stream leaves the mountains, thence westerly across the sally of the creek, a sufficient distance up and arrass the oreck to include the horse ford and patatos patities, thence southerly along the hill side to a point in a line with mouth of onet, and hend in show of lake, thence easterly to mouth of areck.

A Reserve on Salmon And, , Great Thuswaf Take, henafter Hescubed

The prior right of these Indians (the Sittle Thusway Sake Indians) as the aldest revners or occupiers af the soil, to all the water which they require or must require for irrigation and other propases from Adams Cuete, Scotch breet, Jims breck, and also from a lake on the high land at the South mest portion of the reserve on mest side af Sittle Shuswap Sakefis, so far as the Commissioners housfauthor= -ity in tho matter, confirmed and quien tothem

Select Shuswaf Sake

South Bhomfson or Miskahnillto
Inclians, Adams Sake Indians
und Sittle Shuswaf Sake Indians

in Common

A Heserve at the mouth of the Salmon Truer, commencing at a bluff on the right bunk of the river, thence easterly across the valley af the rues to have af mountains thence southerly along base of mountains to lake, so us to includes a flat point, thence westerless and northuly along shore afthe lake to a point half a mile keyond the

mouth of Salmor Tines, thence northerly to the abovementioned bluff. Dhould however the mouth of the Chiet takkt cheen breek not be with-- in half a mile of the mouth of Valmon Siner, a separato, additional reserve, not to exceed twenty acres is assigned to them at the mouth of the Chick tahkt cheen breek as a fishing station. A Jesewe distant by the shore line about seven miles from the mouth of Salmon Rever in the but on the eastern side of salmon Arm, amoisting of a strip fre mile deep, across the head of the bay, and its entire width, to be extended Southward

206 southward, so as to include a strip on the southern shore af the hay, twenty Chams wills, and Eeaching to a conspicuous tocky bluff on shore The right of the Miskahmilth, Adams take, and Sittle Thusway sake Indeans, in common, to all the water which they require or many require for irrigation and other purposes from Salmon Hener and from the two creeks as shown on sketch, flowing through the reserve ento the Western hay on the eastern side of Salmon Hem, is, as far as the Commissioners have authority in the tratter declaring Dellamcheen and Melson Valley -Spellumcheen Indians The fallowing lands out 134, west half sile, sig, portion of sig east of Balmon Hive 8 30 west half and south east quarter & 21, south half 822, 529, portion of \$30 east of Dalmon Tiver 7135, West half 827,828, east half s'29, 834, except that portion occupied by Mr Sumbys claim, east half 5 32, 833, 535, mest af creek as far south as the north east comer of mil Sembyo land 1138,82, west of the creek and Wer Holune's claim, and with of

## **MARGINAL NOTATION PAGE 210**

This part
of the Minute
has been
cancelled and
the Indians have
been allotted a
Reserve in place
of this one at
Sicamous.

<u>S.B.</u> 24 Jun 1902

"S.B.", Sam Bray, Chief Surveyor, Indian Affairs

the Spellumcheen Times 88,84, east half \$5, \$10, east af Spellumcheen Twier, including peninsula and island s'11 north of the Ener and a narrow strip along tho right bank af the river, running, through s'12. and extending about two miles about a point appasite Mr Joutune's house to include hay meadous. Also a hurial ground containing

This will and seventy five acres on the Great

At Many Throway Sake at Eagle Paso to include

with the latter place the fishery, house;

with and improvements

Okanagan Sake, Northern fart

Indians head of Okanagan Sake

Reserves as fallows. From a point
on the right bank of Salmon Spices
intersected by the southern boundary

sig 134, two east to north east comer

sis 15 154, thence two south three miles

thence two east, half a mile, thence

two south less miles and a half, thence true south

two miles and a half, theme true east

three quarters of a mile, thence time

south three quarters af a mile, thefice

time each a quarter of a mile, thence

two south a quarter of a mile, thence

luce

true cast to Meadow Creek, themes following down the creek to part, the worth west corner af elf O' Keefes purchase claim of four hundred and eighty acres, thereo true east huenty six chains, thence true south about a mile and three quarters to small lake, thence along western show aflake to its southern extremity thence true south to past 18815, 14,21 + 9.9, thene 845 W (true) to shore of Okanagun Sake, thence following round the shore of the Morthern Som of that lake, and pout of the west side of that lake, so as to include the flat near the mouth of Such Spiner to a point on the western show of the lake interpreteel by the southern boundary of 13, thence

two west to the south east come of 86 T13, theme two north six miles, thence M45° & (two) about seven miles to the south east comer of 5'36. 7'12, theree buo north sex miles, thence n 45 n true, about two miles and a half, thence down thought bank of Salmon Hence to initial point. My all that portion of the south west quarter of 89.3 lying east and south of meadow breck and Spellember Sake, also the south west quarter of 513 18 A small piece of land bounded as fallows. From the north west comes of s'al, two each, thirty five chairs, thence true north twenty change, then, two east, ten chains, thence true south to lake, thence along shore aflake,

westerly and southerly, to the southern boundary of northern half of the north mest quarter of 824, thence true mest to section line, thence two north, twenty chains to initial point T'g a portion of \$3,2 on the shore of song sake, and on the right hank of the Coldstream, to include all the Indian houses, fences and granes, together with a contiguous portion of \$ 2.3 T'q a portion of 830 from the shore af tho south arm of Okanayan Sake at the mouth of the stream which runs through Presto Valley up the right bank of said stream to its intersection by the northern boundary of At 62. thence east along such boundary

thence time north towards the hills, and truce west to the lake so as to include the Indian fishenes and about 'fifty acres of land including the ald cultivated patch.

weet and south west quarters of & 2

and existens halves of the north east and

south east quarters of 8 3

T'93 Castern halfaftho north east quarter 834, the north weet quarter 835 and a strip extending northwardly asshown on sketch.

the south east comer of Sat 138, there south fine chames, thence trud east about thirty two chames, there of the true and the

north to north east corner of sot 133 theme south westerly along eastern boundary of said lat to unitial point. A perpetual right of parturage so far as the Commissioners have authoritifen thomatter, is given to these Inchans upon the unoccupied tract of land hjing between on one side Chanayan sake and on the other vile Song sake and the umamed lake from which Song Sake is separated by the natural consevery known locally as the Hailway tho said track to have its southorn boundary at tho narrowest part of it between the lakes and to have its northern boundary adjacent tothe lands at Priesto Valley and head of Song

## MARGINAL NOTATION PAGE 224

Decided by M<sup>r</sup> Sproat File 7571 13 S<u>ept. 187</u>8

Sake occupied by white vettlers as may hodetermined by the Indian Neverne Commission on further information, but the above partiroags right of the Inchering on the said beach is to be argujus by them in common with those white settless owning nat less than three hundred and twenty acres, actually resident on their farms or represented hef actually resident agents not Indian nor Chinamen, carrying on as such agents the business of farming bona fide on the fanns af their employers whose lands to the extent afnat less than fifty acres are or may be within ce radies of thirty miles from the post at the notto west boundary of the Pries to

Friest Valley Indian fishery reserve which is a poetion of \$30 mg. If the Trouncial Government our take the steps necessary to every out this arrangement or a similar aveangement with the consent of the Indian blepartment and if further it can be arranged between the Provincial Government and the Indian heepartment that this track of common land is to lear he grazed in winter only the Commis= sioners believe that the arrangement will herefit both the white settlers and the Indians. If the arrangement Gommissioners or cannot be carried out, the said tract afland take Indian

228

The provinght afthese Indians as tho aldest owners or occupies of the soil, to all the water which they require or may require for ivrigation and ather purpases from Meadow Creek, Sack Rines, Priest Valley Rines, Mission Tiver, and the other streams flowing through or partly through, the Okenagan Indian Reserve or Jesewes into Okanagan Sake or into Spellemcheen Sake, Swan Sake, Song Sake, and from the two streams flowing Eespectively into and out of thoumamed lake in the northern part of Township 23 is, so far as the Commissioners have authority in the matter, declored and conformed tathen

to them, but so that no use shall be made of the water of Meadow Creek that shall have the effect of flooding the meadows said take owned by " Greenhow and & O Keefe, and so that in respect of the water flowing through Meserues in Township 20, sections two and three, and in Downship 23, vections 34 and 35, the water right of the Indiano except as connected with the Indian fisheries there, and cultivation of secunty fuie acres afetie land, shall rank in priority next after the water require-= ments of white settlers who have recorded water at these places and so that at the small reserve at the month of the Caldstream which flows

If he has a title to et the Promeceal Government will be under an abligation af ablanmy the land for the Indians as they require it to make up a reasonable area of anable land for their use, and there is no other such suitable land adjaining their resemb.

## MISSING PAGES 236 - 238 (Part)

## M.O.D. PENTICTON 1, PENTICTON 2 PENTICTON INDIANS

[See "Third Copy" #3 at end of this volume, ILR #1023-1, pp. 46-47]

Also three hundred and hunty acres at Needa Prairie near the erassing of the creek. a portion of which has already been enclosed and cultivated by the Indians.

thoo miles long summing from the north east come of blog Sake about not, there is a carrie of stones at the north west comes. From the cain the north west comes. From the cain the northern boundary hears about 850 W

to a soldary tue on a bare hill. This last named fice of land is given as a timber reserve The wood now growing or to grow is to belong to the Indians. The soil is not to belong to them. The object of this arrangement is to afford them a supply of wood without their having an inducement to locate on the spot of the arrangement is not within the powers afthe Commissioners or cannal be carried out, then the piece of land take Indian Seserve A perfectual right of fasturage so favas the Commissioners have authority in the mafter is given to these Indians upon the unoccupied track of land lying between Tepannaed

Tener and Trout Timer which flow into the west side of Olamagan Sake and extending from the shore of Okana= -gan fake to the old Brigade trail and for two miles herfored it fallowing its sommasities, but the above pasturage right of the Indians on the said truck is take enjoyed by them in common with those white settlers owning not less than three hundred and twenty acres, actually resident on their farms or represented by actually resident agents, nat Indians nor Chinamen, carefing on as such agents, the business of farming bona fide on the familes of their employers whose lands to the extent afnatless than fifty acres are or

may be within the district extending twenty miles westward from the general direction of the west shows of Okanagan and Wood Sakes, and afthe right bunk of Olamagan Tener and bounded on the north by Sear Timer, and on the south by a line drawn mestivard as a prolongation of the northern boundary of township 50, or whose lands to the above extent are, or may be on the eastern side of Managan and blog sakes and Olanagan Herier, not more than fowe miles from the mouth of Snake News which flows through the Indian Rescription to the Okanagan Piner. If this arrangement which in the apinion of the Commissioners

would benefit the white settlers and Indians alike, is beyond the powers of the Commissioners or curnot be carried out, the said track of common land take Indian Hoverel. The prior right of these Indians as the older formers or occupies of the soil to all the water which they require or may require for vingation or other purposes from the stream at nicalaprairie, Front, Snake, and Maron Thiers or other water courses within or flowing through or touching their reserves, is, so feve as the Commission-= ers have authority in the matter, declared, and conformed to them.

- Osooyas

All the vacant land in Townships

5 and 6 hing east of the Akaragan

Piner and Osonjas Sake, also a

ship bounded on the south west by

Coorjas Sake, on the north east by

the mountains, on the north west

ly the southern boundary of Downship

& and on the south east by M'Sburgers

free emption

Also a fishing station at the foot of Alog fake, about humby frams wide, aftending from the foot of the lake so as to include bath sides afthe Chanagan Piner as far south

as the creek, the northern boundary of Me Keagan's preemption claim. The prior right of these Indians as the aldest owners or occupiers of the soil to all the water which they require or may require for irrigation or other purposes from all the water courses or streams, within or flowing through, or touching their reserves, is, so far as the Commissioners have authority in the matter, declared and confirmed to them. Mats. It is understood that as the Indians expressed a strong desure to have a more extended frontage on the Chanagem Refer, the Indian Reserve

Commission, on leturing need section

to Proofas from Victoria, may alter the above decision, if they find it passible to effect this object, but made such alteration must be with the and

Confirma

Victoria Dusprintendencej -

Songish Indians

The band reserve afthese Indians in the harbour of tichnice appears to he the private property of the tribe hef a witten agreement made on 30 to April 1850, between the Chief, and people and the agent of the Hudson's Baylos, acting on behalf of the Cocon and by the land having been formally set apart for their perpetual is and benefit, but the learning orgins so far as they have authority in the matter

Confirm the reserve as surreyed to the Songish Indians to together with Afeadmans Saland in Victoria Harbour and also the northern part of bliscovery Island and the whole of Chatham Island and afthe Island immediately mest of same, which three latter were rescuced for these Indians by Sourmon Moughus on 10 June 1863 It was partafetto above agreement that these Incliens should be permitted to every on their fisheries as formerly.

X



Coquimalt Wistrict -

Esquinalt Predians

The land reseme of these Indians in the harbour of Esquinall appears tako tho private praperty af the hile befa witten agreement made on 30 th April 1850 hetween the Chiefs and people and the agent of the Hudson's Buffer, acting on behalf of the Crown and by the land having been formally

set apout for their for fetual use and henefet, but the Commissioners so fare as they have any authority in the matter, confirm this reserve de

sweefed, tathe Equinal t Michails

It was front of the above

agreement

agreement that these Indians should he permitted to carry on their. fisheries as formerly. The lesernes mentioned in this minute are shown on the \_\_\_ accompanying sketches, weekt the Victoria and Esquimalt Neserves which not having been changed, and having abreach fleon surveyed, do not require take delineated, and except the common pastivoland intended for the Chunagen and Pontietor Indians and portions of the reserves for the Kambooks Indians the boundaries of which have not get keen finally decided upon.

with

With respect to the water rights Confirmed or assigned to the Indians by the foregoing decisions the Gommis= - seiners respectfully upress an a pinion that the Moninion Soverment should inform the Provincial --Novemment assoon as fracticable what quantity of water the Indians will require at the reserves, so that the surplus of water available for record by settlers, may be known. One Stockinland Sur Sport

Futonii They 8 1878

Fale will

DEPARTMENT OF THE INTERIOR

INDIAN BRANCH.

1877

27 Sum Kambooks
27 Sum Kambooks
27 Suly
27 Suly

Enclosing Britishes
If decisions at Prusquesam,
End Burrard's Intot lesses
make for the Musquesam
y Lands for the Musquesam
Warrard's Intet and

V26 Suly lett to Mr Auderson

1197 2004

24/7/39

MEMO.

British Columbia 95.Gr. agreeably to my request, M? Sproat the Reserve Commissioner has furnished me with his Muncles of decision for the work done by hun at Micola in 18/8, a Copy of which Suow have the house to forward to your address herewith These documents melude, with the Munites of decision, plans in connection therewith unibered Hold with a reference Maji. Shave The Right Stone The Supt dt General of Endean Offairs.

Thave also to acquaint you, that duplicates of the above, logether with copies of 15 field books, duly attested, are furnished, this date, to the Provincial Government.

A copy of Mr Sproak's letter upon the subject is enclosed herein.

Thave the house to be

Your Obd! Servais., Il Mowell Sudian Enperailendent,

Copy 20.242 268  Dritish Columbia
Dritish Columbia
Indian Reserve Commission
Minutes of Decisions  Minutes of Decisions
Minutes of Decisions
In virtue of powers and instructions from the Governments of Canadas
and British Columbias, authorising me to fix and determines the number, extent and
locality of the Reserve, or Reserves, to be allowed
to the Indians of British Columbia I, they undersigned, having) in each case made full
enquiry on the shot into all matters affecting. The question Hereby Declare the following
to be the Keserves for the undermentioned.  Indian tribes respectively:
Short

#### PAGES 270 - 362

#### Plans Identified in margin notations

	,
Plan No. 1	CLSRBC 204
Plan No. 2	CLSRBC 205
Plan No. 3	CLSRBC 206
Plan No. 4	CLSRBC 215
Plan No. 5	CLSRBC 207
Plan No. 6	CLSRBC 208
Plan No. 7	CLSRBC 209
	also CLSRBC 7128
Plan No. 8	CLSRBC 210
Plan No. 9	CLSRBC 211
	also CLSRBC 7072
Plan No. 10	CLSRBC 212
Reference Plan	CLSRBC 266a

The date of my decision is statedy in each casep.

Douglas and Nicola Lakes\_

Upper Micola Indians\_\_\_\_\_

A Meserve in Townships xcv11, and XCVI; bounded as follows, the Courses being from true meridian.

From a post on eastern shore of Micola Lake at South Mest corner of Lot. 215, 91, east 19,166 links; thence north. 4000 links; thence west 8012 links; thence South 88° 27' west 1937 links, thence north 93, 35 Hest 8'104 links; thence east 1428 links; thence north 4000 links; thence east 4000 links, thence north 12,049 links; thence west 51169 links; thence Southerly along eastern shore of Micolage Take to initial point

IN THE ORIGINAL, ALTHOUGH THE LOWER PORTION OF THESE PAGES IS MISSING, NO TEXT IS MISSING. THE LOWER PORTION OF EACH PAGE WAS BLANK.



## Upper Nicola Indians

#### (Chillaheetsa's tribe)

### Douglas Lake Reserve

See Man Sept 878

A Reserve at Douglas Lake, bounded as follows, the Courses being from the true meridian.

From a post on north shore of Douglas Lake, north 48,75% links; thence stest 20,000 links; thence South 10,000 links; thence Mest 8,000 links; thence South 13,000 links; thence Mest 4,000 links; (1/4 & 13 8,14, T XCVI.) Thence South 31,000 links; thence east 5,000 links; thence South 5,000 links; thence east 4,000 links; thence South 16,000 links; thence east 3,000 links; thence north 15,573 links to post on South show

of Douglas Lake; thence thesterly along South shore of Douglas Lake to its outlet; thence easterly along north shore of Douglas Lake to initial point.

\* \* \* ° ?

0 7 0 0 0 0 0

278



\_\_\_Upper Nicola Indians\_\_\_\_

(Chillaheetsa's tribe)

\_\_Spāh ŏ min Creek Reserve

Jeo Man Jehlie 1878

Acserve on Spāh-ö-min

Oreek, (which flows from South east into \_\_\_\_\_


Douglas Lake near its foot) bounded as follows,

all Courses being from the New meridian .
From a post on right bank

of Spāh-ö-min Creek, north 4,000 links; thence

last \$000 links; thence South 4,000 links; thence

Hest \$000 links to initial points.-




### Upper Nicola Indians (Chillahutsa's tribe)

\_\_Chapperon Lake Reserve/\_\_\_

Jeo Plan Jehn 1878

Sounded as follows, the Courses being from the two meridian.

Apon a post at north end of Take north Sof links; thence Mest 9343 links; thence South 9471 links; thence last 1000 links; thence South 519 links; thence last 3834 links to post on Mest shore of Chapperon Lake; thence northerly along thestern shore of Chapperon Lake to initial points.



### Upper Nicola Indians\_

#### (Chillaheetsa's tribe)

Chapperon Lake Fishery

See Han 18:18
28: Sept 18:18

Meserve on Upper Chapperon Creek (about 3/4 of a mile easterly) from Chapperon Lake, ) bounded as follows, the Courses being from the hur meridian.

From a post near the left bank of the creek, West 1500 links; thence South 1,000 links; thence east 1,500 links; thence north 1000 links to initial points.



Salmon Lake Reserve\_

Neserve at Salmon Lake Sounded as follows, the Courses being from the hue meridian.

" From a post on the north shore of Palmon Take north 5,200 links; thence east 1,600 links; thence north 5,100 links; thence east 1,360 links to left bank of Jalmon Kiver; thence Southerly up left bank of Jalmon Kiver to outlet of Lake; thence Southerly and Hesterly along shore of Lake to initial pointy .-

(Chillaheetsa's tribe)

= The Commonage Reserve\_

Douglas Lake/\_

See Man 103 Sold for the sundermentioned boundaries, except Lot 360, Upon the tract of land within group 1, a right of pastwage for cattle is given for for the Indians, but so as not to exclude the Law 100. No cattle of white Settlers unless in the the Indian Department, the land is being over --grazede and likely to suffer permanent deteriora. tion as Minter pasture . The Mord cattle " shall extend to and include horses, mares, fillies, Joals, geldings, colls, bulls, bullocks, cows, heifers, steers, calves, mules, and asses, but shall not include sheep, goats, où hogs.

If this arrangement, which appears to be the best, for both the white Settlers and the Indians, Cannot be carried out, this tract of land except Lot 360, Group I, to be Indian Reserve. \_
The courses are from the true meridian.

. . . .

\* " " "

. . . . . .

Douglas Lake north 48, 132 links; thence last
58,891 links; thence South 19,471 links; thence
Mest 5, 188 links; thence South 19,95 links; thence
Mest 1996 links; thence South 4,000 links; thence
Mest 2871 links; thence South 4,000 links; thence
Mest 36,807 links; thence South 9,227 links; to the
boundary of Lot 362, Group 1; thence South testerly
along the boundary of Lot 362, Group 1, to the north
shore of Douglas Lake; thence Mesterly along north
shore of Douglas Lake to initial points



\_\_\_Nicola and Mameet Rivers\_\_\_

Jeo Plano 1878

The New meridian .
D'hom the north east corner of Lot

128, Group 1, north 6275 links; thence east 1,550

links; thence north 1,000 links; thence last 2,000

links; thence north 56,000 links; thence Mest 3,000

links; thence south 2,000 links; thence Mest 4,000

links; thence south 2,000 links; thence Mest 4,000

links; thence south 1,000 links; thence Mest 1,000

links; thence south 10,000 links; thence Mest 1,000

292 links to post on left bank of Mancet Kiver; thence Southerly along left bank of Mancet River to north thest corner of Lot 131 Group 1; thence east 4383 links to north east corner of Fot 131, Group 1; thence South 6287 links to South east Corner of Lot 131, Group 1, on right bank of Nicola River, thence up right bank of Nicola Kiver to a point opposite the north east-Corner of Lot 130, Group 1; thence Southerly across River to the morth east Corner of Lot 130, Group 1; thence South 140 15' west, 1966 links to South Mest Corner of Lot 128, Group 1; thence South 1/3° 33' last 1,175 links to South east Corner of Tot 128, Group 1; thence north 46° 50' east, 6,923 links to initial point

# \_\_\_\_Lower Nicola Indians\_\_\_\_

(Naweesistikun's tribe)

\_Joeyaska's Reserve in Su Igi\_

See Men 1818

Meserve near the function of the Nicola and Coldwater Rivers, bounded as follows. The Courses from the hur meridian.

Thom the north last Coiner of Section 10, Downship XCI, South 1000 links, thence east 1000 links; thence north 3000 links; thence last 1000 links; thence morth 1000 links; thence west 5000 links to initial point.

296 20.242

\_\_\_Nouver Nicola Indians\_

(Naweesistikun's tribe)

\_\_\_Tepseul Reserve\_\_\_\_

See Man 105

See John 1878)

McReserve at the forks of the Manneet River, about twenty five miles from the Nicola River, bounded as follows. The Courses from the true meridian.

The Mameet Rivery Hest 4000 links; thence north 5,500 links; thence east 4000 links; thence South 5,500 links to initial point

### (Nawcesistikun's tribe)

10/h /h/ 18/8)

Meserve) near foot of
Nicolae, Lake, bounded as follows, the Courses
being from the true mendian.

Thom the north east corner of Section
5, Downship XCIV; north 12,500 links; thence east
1000 links; thence South 12,500 links; thence west
1000 links to initial point

THIS MINUTE OF DECISION WAS NOT INCLUDED IN THE PROVINCIAL SET OF MINUTES OF DECISION.

### \_\_\_Lower Nicola Indians\_\_\_\_

(Naweesistikuns tribe)

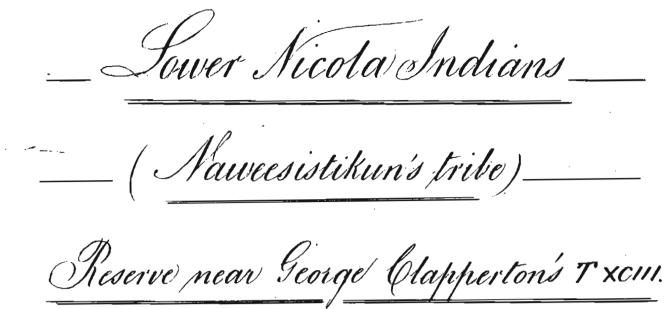
\_\_\_\_ Tart of Lot 115, Group 1\_\_\_\_

The following Reserve, to be Conveyed to Superin. Nendent General, by Paul Johnstone Gillie, see Memorandum, dated the 10th September 1878.—

(corner of Lot 115, Group 1, bounded as follows; the Courses from the two meridian.

From a post on right bank of Nicola River north along west boundary of Lot 115, Group 1, 2000 links; thence east \$00 links; thence South 2,100 links to right bank of Nicola River, thence

# Mence down right bank of River to initial point.



See Plan 11:5 10/h Sept: 1578

Steeler'd near the foot of Nicola Lake, bounded as follows, The courses are from the hue meridian.

From quarter section post, sections ?q and 32, Township XCIII, north 3000 links; thence east 1000 links; thence north 1000 links; thence east 1000 links; thence north 2000 links; thence east 3000 links; thence south 2000 links; thence test 1000 links; thence south 1000 links; thence test 1000 links; thence south 1000 links; thence test 1000 links; thence south 1000 links; thence test 1000 links; thence south 2000 links; thence test 1000 links; thence test 1000 links; thence south 2000 links; thence

20

20.242 306

Sower Nicola Indians\_

(Naweesistikun's tribe)

Sogar's Reserve

plan 105 12 h dept 1878 Meserve on Hamilton's, otherwise called McGonald's Creek (at its bend) bounded as follows. The Courses from the Truep meridian.

Thom a post on steep bank above Hamilton's Greek, east 1,500 links; thence north 3,000 links; thence west 1500 links; thence South 3,000 links to initial point

## Lower Nicola Indians\_\_\_\_

(Nawcesistikun's tribe)

The Flains Reservel

Relevence Mall Micola Lake, as follows, vigt:
The north east and Journshit. Meserve near the foot of The north east quarter of Section 25, Township XCI, and the Southtest quarter of Section 31, Township XCIII.

> This land is not to be enclosed, Cultivated, or occupied by the Indians, until the other agricultural lands of the Nicola-Mameet Indians are found by the Indian Department to be insufficient in areas, and if this fees not take place within ten years from the 10 th Scpt. 1878, the above portions of land are to revert to the Province



\_\_/Hamilton's Creek Reserve/\_\_

Jew John 1878

otherwise called M. Porrald's Greek, bounded as follows: - The courses are from the true meridian.

Jrom a post on left bank of

Hamilton's Greek Mest 16000 links; thence south

14,000 links; thence Mest 15,000 links; thence south

16,000 links; thence east 15,000 links; thence north

16,000 links; thence east 2,000 links; thence north

16,000 links; thence east 3,000 links; thence north

16,000 links; thence east 3,000 links; thence north

Nicola River\_ Lower Nicola Indians

Speous Reserve

A Reserve near the Second Apeous Rivers and part of the latter, bounded to Courses and from the true meridian . -From a post east 14,000 links; thence north 2000 links; thence west 14,000 links; thence South 2000 links to initial point

# \_Lower Nicola Indians\_\_\_\_

# Novaitch Grass Reserve\_\_\_\_

A Reserve about one and a half how wiles east of the Nicola River, and about twenty five miles from Spence's Bridge, bounded as follows:

Thon a post near the stream running Hesterly, and falling into the Nicolag Kiver east 2000 links; thence north 12,000 links; thence east 5,000 links; thence south 11,000 links; thence east 5,000 links; thence South 16,000 links; thence west 12,000 links; thence north 8000 links to initial point.

#### \_\_\_\_\_Lower Nicola Indians\_\_\_

#### Nooaitch Reserve\_\_\_

Swer More Micola Steered on the Micola Swerty Micola miles from Spence's Bridge, bounded - 111 by Bridge, bounded as follows. The Courses from the hue meridian ...

> From a post on the right bank of the Sicola River, east 1378 links; thence South 3000 links; thence east 3000 links; thena South 6000 links; thence east 1000 links; thence South 4000 links; thence east 1000 links; thence South 1000 links; thence east 1000 links; thence South 2000 links; thence last 2000 links; thence South 1000 links; thence east 2000 links; thence South 2000 links; thence east 1000 links; thence South 1000 links; thence east 3000 links; thepe South


6,000 links; thence west 1,000 links; thence south 3,000 links; thence east 1,000 links; thence south 10,700 links to post on left bank of Nicolag River, Thence up left bank of Nicola River South easterly about 1000 links; thence South 5880 links; thence West 11000 links; thence north 5,000 links; thence Mest 1000 links; thence north 1000 links; thence Hest 1000 links; thence north 1,000 links; thence Mest 1,000 links; thence north 1,000 links; thence Hest 1000 links; thence north 1000 links; thence West 3,000 links; thereed north 2,000 links; thence Hest 6,000 links; thence north 3,000 links; thence last 5,000 links; thence north 3,000 links; thence Hest 1000 links; thence north 9,000 links; thence Hest 1000 links; thence north 1000 links; thence Mest 2000 links; thence north 1000 links; thence Mest 1,000 links; thence north 1,000 links; thence Mest 3000 links; thence north 3,000 links; thence Hest 1,000 links; thence north 2,000 links; thence Hest 3,000 links; thence north 6,000 links; thence Hest 1,000 links; thence north 5,000 links thence

Mest 1,000 links; thence north 3,000 links; thence Mest 2,000 links; thence north 3,9112 links, to left bank of the Nicola River; thence south easterly up the left bank of the Nicola River about 5000 links; to a point opposite the initial post; thence east 138 links to initial point on the right bank of the Nicola River.

#### MISSING PAGES 322 - 324

#### M.O.D. SHACKAN 11 LOWER NICOLA INDIANS (Currently SHACKAN)

[See "Third Copy" #4 at end of this volume, pp. 68-70]



#### Lower Nicola Indians\_\_\_

#### \_\_\_Soldatquo Reserve\_\_\_

Jee Mari Jos 20 1 Dug 1878 Meserve near the Potatoe Gardens, Nicola Pattey, bounded as follows: The Courses from the true meridian.

I'som a post on bank of a deep Navine, South 10,000 links; Thence east 3,000 links; Thence east 14,000 links; Thence east 14,000 links; Thence north 16,000 links; Thence Hest 16,000 links to initial point

## Lower Nicola Indians\_\_\_\_

\_\_\_\_Tapsilqua Reserve\_\_\_\_

Jee Jan 10 8

Meserve near the Totatoep Gardens' Nicolas Halley, bounded as follows: The Courses are from the true meridian.

Jon a post east 4,000 links; thence last 5,000 links; thence South 1,000 links; thence west 4,000 links; thence South 1,000 links; thence west 5,000 links; thence north 13,000 links to initial point.



Sie 12/an, 109
- 10/10/18/8

Meserve on the left bank of the Nicolar River, about 10/2 miles from Cook's Herry, bounded as follows: The Courses are from the true meridian.

The Nicola River Hest 3,000 links; thence north 5,000 links; thence north 3,000 links; thence north 3,000 links; thence east 887 links to left bank of Nicola River; thence up left bank of Nicola River to initial point.

#### Micomin Indians\_\_\_\_

#### \_\_! Skay+na-neichts Reserve\_\_

Jee Mari Jog 1818 131. July 1818

Meserve on the Nicomin Cook's Ferry hail, about twelve miles from the junction of the Thompson and Nicomin Rivers, bounded as follows: - The Courses are from the hud meridian.

From a post north 5,000 links; thence last 4000 links; thence South 5000 links; thence West 4000 links to initial point



### 

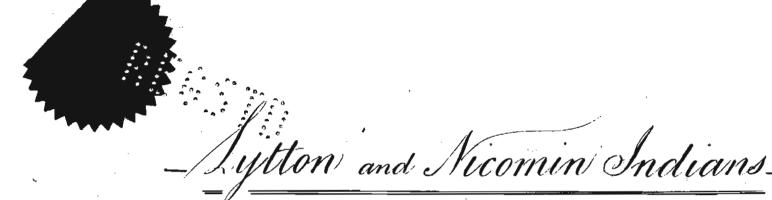
Meserve on the Second Nicola hail, about I miles from the function of the Thompson and Nicomin Kivers, bounded as .... follows: - The courses are from the true meridian . From a post near a small lake, north 3000 links; thence east 11000 links; thence South 1000 links; thence east 1000 links; thence South 1000 links; thence east 5000 links; thence South 3000 links; thence Hest 3000 links; thepeo South 2000 links; thence Hest 2000 links; thereo north 1000 links; thence Mest 1000 links; Thence north 1000 links; thered West 1000 links; Thered north

1000 links; thence West 1,000 links; thence north
1,000 links; thence Mest 1,000 links to initial point.

### \_Lytton and Nicomin Indians\_

## \_\_\_\_Enhalts Reserve\_\_\_\_

Reserve on the mountain for 1818 above the "Mudslide" bounded as follows: The Bull Courses are from the kno meridian. From a post West 4000 links; thence South 3000 links; thence east 2000 links; thence South 1000 links; thence east 3000 links; thence north 11000 links to initial point



#### Squianny) Reserve\_\_\_\_\_

Lee Man 109 1878)

above the Mudstide, bounded as follows: The Tourses are from the hue meridian.

From a post on the Hest bank of the 'White Lake' Most 8000 links; thence north 8000 links; thence north 2000 links; thence east 12,000 links; thence south 12,000 links; thence south 12,000 links; thence south 2,000 links; thence mosth 2,000 links to initial point.

#### Micomin Indians\_\_\_

## Kykinalko Reserve/\_\_\_

River, immediately, above the Mater fall, bounded from the huc meridian.

The courses are from the huc meridian. mountain on the Mest Side of the Secomin Kiver, north 1000 links; Thence West 2000 links; thence north 1000 links; thence West 1000 links; thence north 1,000 links; thence Hest 1000 links; thence north 1000 links; thence Hest 1000 links; thence north 1000 links; thence east 3000 links; thence South 1000 links; thence east 1000 links; thence South 1000 links; thence east 2000 links; thefice South

344 1000 links; thence east 1000 links; then South 2000 links; thence Hest 1000 links to initial point.

#### Micomin Indians\_\_\_\_

Nicomin Reserve

13. July 1878

A Reserve, on the left bank of the Thompson River, near the bs mile posts from Yale, bounded as follows. The Courses are from the true meridian.

Show a post on the South Side of the wagger road South 9°52' east 1628 links; thence north 80°, 8' east, 4045 links; thence north 9°, 57' Mest '100 links; thence east 2000 links; thence north 3000 links; thence thest 3,000 links; thence South 80°, 8' frest 562 links, to post by waggon road; thence South 80°, 8' frest 562 links, waggon road; thence Southwesterly along waggon road to initial point.

#### Nicomin Indians\_

#### Unpuk pulguatum Reservel\_

Jee plan 109

Me Keserve on the right bank Je of the Thompson River, nearly opposite the bot mile post from Gale !-Courses are from the time meridian.

> From a post on the right bank of Thompson River north 518 links; thence west 1000 links; thence South 777 links to right bank of Thompson Kiver; thence up right bank of Thompson River to initial point




#### Micomin Indians\_\_\_\_

## \_\_Shoskhost Reserve/\_\_\_\_\_\_

Jeo Jan July 1878

Meserve on the right bank of the Thompson River, opposite the 6'1 mile post from Vale, bounded as follows: The Courses are from the time meridian.

From a post on the right bank of the Thompson River north 867 links; thence Mest 2,000 links; thence South 1,000 links; thence last 1,340 links to right bank of Thompson - River; thence up the right bank of Thompson River to initial point



#### \_\_\_Micomin Indians\_\_\_\_

## 

John July 1818

Meserve on the rightbank of the Thompson River, nearly opposited the 11 mile post from Tale, bounded as follows: -The Courses and from the true meridian.

Thom a post on the right bank of the Thompson River South 2000 links; thence east 1000 links; thence north 805 links to right bank of the Thompson River; thence up the right, bank of the Thompson River to initial point.

## Nicomin Indians\_\_\_\_

## Sackum Reserve

A Reserve on the left bank of the The Thompson River, near the "I mile portfrom Yale, bounded as follows: The Courses are

Thom a post near the right bank

of Sachum Creek north 2000 links; thence west1000 links; thence South 2000 links; thence east-

1000 links; Thence South 2000 links 1000 links to initial point

#### \_\_\_\_\_Niconin Indians\_\_\_\_

### \_\_\_Klahhowit Reserve/\_\_\_

Jew 1878

MCSERVE) on the right bank of the Thompson River, nearly opposite the 72 mile post from Galo bounded as follows: The Courses are from the hue meridian. -

The Thompson River west 1,956 links; thence north 1000 links; thence Mest 1000 links; thence north 1000 links; thence north 1000 links; thence north 1000 links; thence north 1000 links; thence east 1000 links; thence north 1000 links; thence east 903 links to the right; bank of the Thompson River; thence down the right bank of the Thompson River; thence to initial

.

point



#### Micomin Indians.

Sleetsis Reserve

Meserve on the right bank of the Thompson River nearly opposite the 74 mile post from Tale, bounded as follows: - The Courses and from the how .... Meserve on the right bank From a post on the right bank of the Thompson River West 455 links; thence South 2000 links; thence last 1339 links; thence up the right bank of the Thompson River to initial

froint-

#### MISSING PAGE 362

#### M.O.D. KLOKLOWUCK 7 COOK'S FERRY INDIANS

[See "Third Copy" #4 at end of this volume, p. 102]

The prior right of the Indians, inespectively) of record, to take, divert and use all the Mater which they require from lakes, rivers Streams, springs and other Sources of water supply for the furpose of irrigating, their reserves, and for milling, and mining purposes, and for domestic purposes at their respective villages, houses and places of resort, and for other purposes, is declared and Confirmed so fow as the undersigned has an -Mority in the matter, together With all necessary rights of Way for ditches and flumes and Conveyance of the said water; and the undersigned hereby fixes and determines the following quantities of water as the quantities required from the undermentioned Sources of Supply for the undermentioned Indians for irrigation, milling, mining, demestic and other purposes; the word Inch' to mean the quantity of water that will pass through

inches in length, with a constant head of six inches in length, with a constant head of six inches above the centre of the orifice, equivalent to 2112 Cubic feet her day of twenty four hours; and in case of waste or damage being occasioned to the land of persons being now Indians by the right of entry and conveyance of the Hater on and through their lands for Indian purposes, the compensation to Such persons is to be ascertained in case of dispute in Inch manner as the Chief Commissioner of Lands to Works, and the Superintendent General of Indian Offairs or his agent may agree when.

\_\_\_\_Upper Nicola Indians\_\_\_\_

#### (Chillaheetsa's tribe)

	Inches	Sources of Supply
18 th Sept 1878	2.3.5	Upper Nicola River, that is Nicola River above Nicola Lake f

Inches	Sources of Supply,
800	Spāh-ö-min Creck
200	Muray Creek
10	Two Springs near the Hestern
	boundary of the reserve at foot of Douglas Lake, as shown on the Plan.

# Tower Nicola Indians\_

(Naweesistikun's tribe)

	Inches	Sources of Supply
5th Sch 1: 1878	800	Mamcet River
3. Sep. 1/1: 1878	225	Lower Micola River), that is Nicola River below Nicola Lake.
10: 1 dept. 1878	₹00	Dalley's Creck, otherwise called Clapperton's Creck.
11/2 Sept 1878	20	A little mountain stream known as journaska's Creek flowing towards the Coldwater.
13: 1 Sept. 18:18	10	/Hamilton's or M. Donald's Creck/.

	Inches	Lources of Supply
13 Met 1. 1878	10	A little Sheam flowing from The Stest into Plannition's Creek, through Logan's Reserve.

### \_\_\_\_Lytton Indians.\_\_\_\_

	Inches	Sources of Supply
2 1 Sept 1 1818	7/5	Hamilton's Creek
	20	Two little streams flowing from the Mest towards Hamilton's Creek, about 5 miles from Nicola Lake.

#### Lower Nicola Indians\_

( From the Speaus, down the Nicola)

33/d July 1879

Inches Sources of Supply

120

From a stream about a mile east from the reserve (near the function of the hicola and specus Rivers, and east of the latter) running northerly to the Lower Nicola River, also from two small water-courses heading from the South of the reserve, also from all water south is the reserve.

90

From all springs or water-sources within the grafs reserve about the miles cast-from the Lower Nicola River, and about 55 miles from Spence's Bridge, also from the two streams which flow westerly to the Lowers

16:10mg: 1878

	Inches	Sources of Supply
		Lower Nicola River, through the reserve on its right bank, about twenty three miles from Spence's Bridge.
This angiles	175	From a stream flowing, easterly into the Speous River, about 3/2 miles from its function with the Lower Sicolar River.
101/2009 1878	200	From the Monitch River, and its hibutaries.
76 1 (mg 1878	60	Thom a stream flowing through the Reserve easterly to the Lower Micola River.
76 1009 1878	30	From a stream in the mountain,

Sources of Supply) Inches back from the left bank of the Lower Nicola River, and west from Montrose's form on its right bank ... From the Sapsilgua stream 150 76 1 mg 1818 which flows through the reserves southwesterly into the Lower Nicola River, and from a tributary of the Papsilqua stream immediately east of the Papsilqua Reserve, and from all springs and watersources within the Reserves. From the Lower Sicola River. 76:hang: 1878 From Snackun Stream which flows 701 Aug 1878 into the Lower Nicola River, nearly opposite the Polatoe Gardens .-

	Inches	Sources of Supply
70: lang 1878	20	From a stream flowing into the Lower Nicola River near the lower end of M: John Duball's farm.
20. Raig. 1878	20	From the West of the Reserve, and passes through the Reserve which is about 11 miles from Spence's Bridge up the Lower Sicola
		River.

	Inches	Sources of Supply
M. haug. 1878	30	Trom a stream known as the
		Nay kik-outh, flowing through the Reserve on the left bank of the Lower Nicola River
•		about 9's miles from Spence's Bridge.
	,	
13 1 July 1878	75	Thom a stream called Skay na- neichts which flows from Squianny easterly
3		into the Lower Nicola River, also from spring
		within the Reserve on the Nicomin Cook's Perry hail, about 12 miles from the function
	(	of the Thompson and Nicomin Rivers

Inches	Sources of Supply
50	From a small take at Enhalt's Reserve, and from a stream flowing South- casterly to Skeikut now used by "Trank" and Indian.
100	From three lakes, about three miles south from Skeikut, and from a sheam which flows from these lakes to Skeikut.
30	From the Nicomin River.
50	From a Stream, which it is proposed to dam, which flows through the Reserve at the &S mile post from Vale into the Thompson River.
	50

	Inches	Sources of Supply)
1878 July 1878	20	From a small stream called Showk host, which flows into the Thompson River, opposite the 67 miles from Gale.
131 July 1878	20	Inpah pulquahum, which flows into the Thompson River mearly opposite the by mile post from Falo.
3.1 July 1878	20	Prom a small stream called  Mich powty, which flows into the Mompson  Rwice, nearly opposite the Hmile post from  Yale.

	Inches	Dources of Supply
13th haly 18 18	20	From the stream called Sackum, which flows into the Thompson River close to the "I mile post from Male, and from the Cahall's or other lake in which it heads.
13 1. huly 1878	20	From a stream called Niva-lul lat, which runs in an easterly direction nearly up to the west boundary line of the High kowit Reserve, which is nearly opposite the 12 mile post from Jale.
13/h. huly 1878	100	From a stream called Sects is which flows into the Thompson River, nearly opposite the 14 mile post from Vale.

# Look's TerryIndians\_

	Inches	Sources of Supply)
6 1 aug 1 18/8	30	Trom' a stream called
		Hoklowich, which flows South westerly Through the Hokhowich Reserve into
		the Lower Nicola River, about 7 miles above Spence's Bridge.
6 dag! 1878	10	Prom a stream which
	·	Tuns westerly through a high bench at 5 The Southern end of the Klokhownich
		THEORUGE

611

394

All the water in the lakes, fonds, springs, swamps and streams within or faithy within or flowing through the Squianny Reserve, above the Mudslide on the left bank of the Thompson River is reserved for the use of the Indians in urigation and other purposes, and to afford durking water for their stock, but so as not to exclude the Cattle of Settlers from using that portion of the water of lakes and fends which can be used by such cattle from the banks of the portion of such lakes and fends that is outside the Squianny Reserve.

13.1. July 18:18

396

The Indians are to have accept to, and to be at liberty to carry on, as formerly, their fisheries for the various kinds of fish, at their accustomed fishing places, and more particularly, in Salmon Lake, Salmon Kiver, and the creck falling into Salmon Kiver, a little below the lake, Trout Lake, Upper Chapperon Greek falling into Chapperon Lake, Lower Chapperon Creek annecling Chapperon Lake with the Upper Sicola River, Spah o-min Creek, Minnie Rake, the Upper and Lower Nicola Rivers, Hamilton's or M. Donald's Creek, Gold. . Water River, Mameet Lake, Manuet River, Sipseul stream and the Thompson River, but the undersigned informed the Indians that with respect to the fish of; the Salmow hind, their capture out of Season should be discouraged unless required urgently for food, and that the Indians should not at any time destroy Salmon row or take it for use or sale . The Indians were also informed in answer to their enquiries as to their position in reference to hunding on fround Lands, that it was not the practice of the Grown

398

To forbid or place any obstacles in the way of its dubjects whether Indians or new Indians in that; matter, but this facil permission of the Groun did not extend to lands which had been acquired by individuals or corporations or for Indian purposes, nor to districts in which the legislature had made requilations in the Common interest of Indians and non-Indians he prevent the destruction of game at improper deasons.

The Reserves mentioned in this minute and shown on the accompanying Plans, numbered 1 to 10, and Reference Nap.

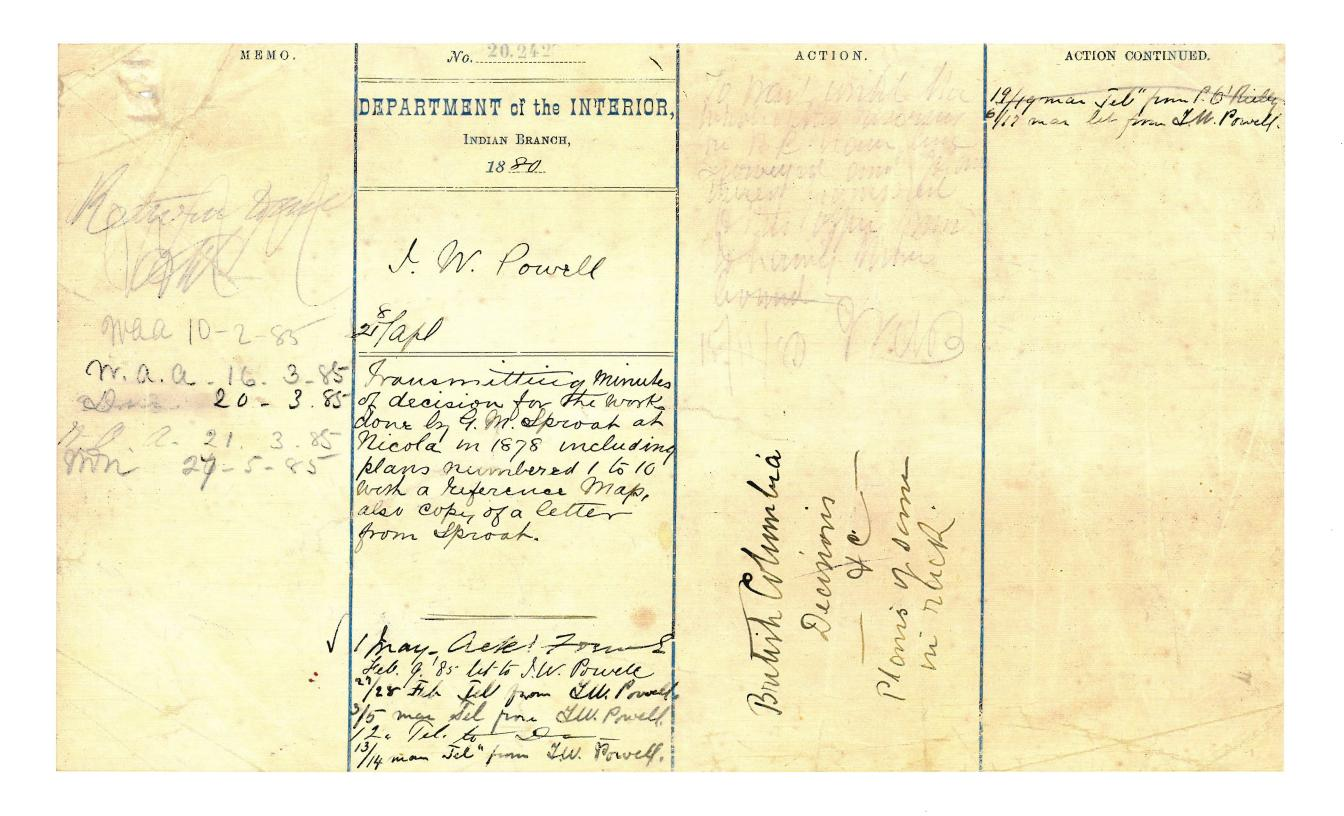
(Signed) Gjilbert Malcolm Sproat

THESE PAGES APPEAR TO BE MISNUMBERED. THIS IS UNDOUBTEDLY A COPY OF THE LETTER POWELL STATES HE IS ENCLOSING. IT APPEARS TO BELONG AT THE END OF THE VOLUME AS THE ORIGINAL FILE COVER IS ATTACHED TO IT. HOW IT CAME TO BE NUMBERED "340" to "343" IS NOT KNOWN.

Copy 20.242 British Columbia. Sudian Reserve Commission Victoria 25th March 1880 Ser, Sterewith I beg to hand you the Minutes of Clecisions for the proction of the work of the Commission down in 1878 which has suce been surveyed, and I also hand you survey plans, unmbered 1 ho 10, also a Reference Map for the same and the Surveyors Field Holes (duplicated) duly attested on oath by them. These documents have been. prepared in accordance with the requirewents of the Provincial Land Quendwent ach 1879, and the Resolution of the Stone of assembly withe last Session with respect to the gazetting of Ludian Reserves, and they are sent to you, unslead of being sent direct by the Commission to the roomeral Government, in accordance with our conversation on that subject. for the frist time in the history of Ludian land allotwents in this Produce, a detailed statement of water required for irrigating Ludian lands I. W. Powell Esq. Sudian Superintendent

941 lands is contained in these decisions. It may be necessary to consider whether some Provincial legislation is not required with respect to virigation water for Ludians. Mot being persons exhilled to hold land under the Land acks, they would seem to be precluded from recording water under clause 48 of the Land Act 1875, and, as against the legal record of a white settler. I do not Know what could be set up except. a supposed prior equitable right on the part of the Sudians similar to the right which they may have to land for their sustenance and use within the roomed - water being necessary in cultivation over a great extent of the country. The subject is not specifically mentioned in the agreement as to the Ludian Land question between the two Governments 6th Lanuary 1876, and the Commission has not been able to obtain any governmental declaration or action thereupon, but there is no reason to doubt that the Provincial Government is at least morally bound by that agreewent to do what is necessary to becure effectually to the Endeans the water necessary for their agricultural and other reasonable uses - otherwise

the assignment of arable lands for the Indian's would have no meaning (It) Gilbert Halcolm Sproat Comme.



# INDEX "THIRD COPIES"

			Page No. In Original
1.	ILR #15135	Copy of Minutes of decision, JIRC, Howe Sound, Vancouver Island	60 - 119
2.	ILR #13329	Copy of Minutes of decision, JIRC, Beecher Bay, Sooke, Esquimalt.	126 - 130
3a)	ILR #1023-1	Copy of Minutes of decision, JIRC, Interior of B.C.	152 - 262
3b)		Additional copy of above material	
4		Copy of Sproat's Minutes of decision	268 - 394

Cohemainis.

(Halalt Indians.)

The original Reserves Consisting of an island at the mouth of the Chemanis River Containing 139 acres and Section & Range VII (100 acres | Confirmed.

In addition Sections 3 and 4 19. VII Containing

200 acres have been granted.

Chemaines /dyacksun Indians

Jan 18. 18. 17

### Schemainis.

### (Lyacksun Indians /

These Indians live on Walder Island which has not up to the present-time been surveyed, and in consequence no reserves have been laid out.

The following Reserves have been decided upon, viz:-

as follows - on the north by bapt Wake's military frant, on the west by Gylades Channel, on the east by the Gulf of Georgia, and on the South by a true east line from a market fir, which bears about N 30 E from the Southern point of the De Courcy Group.

One at Shingle Soint for village site: to include fraveyard and gardens and estimated to Contain about 40 acres.

and one

4

And one at the southernmost end of Island for fishing station, consisting of a rocky point, and estimated to contain about 3/2 acres.

Chemainis/YonKulahs

Sent 20", 1879

May 20"

Chemainis.

Drergram

(YonKulahs and Lamalchas

Cowihar (and Denela Kuts Tribe)

Janson 6

Original fishing station on Somenos breek

Consisting of the eastern portion of Section 6 RVIII

Ala Son amole

Cohemainis District reserved confirmed.

KUPER ISLAND In addition all Kuper I sland with the exception of M. W. Conn's claim of lov acres.

Also Gent Island and a fishing station at \_\_\_\_\_\_

of bowichan gap, at the north end of Galiano Island 28#9

Chemainis (Chemainis Bay

Jan 18.1877

### Chemainis.

(Chemainis Bay and SecRameens Tribe)

Fishing station on river being portions of dections S and 9 R VII, VIII, Confirmed.

In addition portion of Section 11, AVII lying

west of river, - reserve to contain about 300 acres at the

Head of Oyster Harbour and reserve Containing about

2040 acres extending from Chemainis Bay to Dyster

Harbour, but not to include any of the land drained

by mess shotter and macnaughton, and subject to the

rights (if any) of Mr. R. Mughes. (See letter of fon Chief Comm! Lands Hark, Hack, He afriel 1850 uspectures elle Haiher Claim,)

Hugher allowed new perent has been have seen 187 4/11. Det leekan 187 4/11.

Cowichan Indians

#### ILR ITEM #15135 (Pages 60 - 118 in Original Book)

THE ORIGINAL PAGES OF THIS COPY HAVE BEEN LAMINATED. IN THE COPY, THE NUMBERS AT THE CENTRE TOP OF THE PAGE ARE WRITTEN IN GREEN; THE ORIGINAL NUMBERS ARE/WERE IN THE RIGHT HAND CORNER.

# Indian Reserve Commission British Columbia.

## Minute of Decisions.

In writine of commissions and instruction issued by the Governments of Canada and British Columbia, empowering us to fix and determine the number, eftent and locality of the Reserve or Reserves to be allowed to the Indians of British Columbia. We, the undersigned, having in each Case made full enguing on the spot into all matters affecting the question hereby declare the following to be the reserves for the undermentione Indian tribes respectively, within the Victoria, Superintendency. (The SKwawmish Tribes have a Reserves within the Fraser Superintendency, The date of our decision in each case, is stated in following hages. The followin

# The following reserves are at the Skwawnish river Howe Sound and in Howe Sound.

Decision 18/19

Skowishin.

(Skwawmish Tribe)

hez

25 miles up the Skwawmish river on its left bank. The reserve has a width of about twenty chains and extends earlward to the base of the mountains: it is estimated to contain about

forty acres.

Chuck-chuck.
(Skwawmish Tribe!)

Decresion 18 16

Village abandoned - Indians did not

wish to retain

wish to relain it; reserved the graveyard. It is about.

Three miles above Attowishin on right bank of river.

geeraion lo nov. 27. 1876

## Yoyam. (SKwawmish Tribe.

About seven miles above skowishin on left bank of the Skwawmish river. Village abandoned Indians did not wish to retain it; reserved the graveyard.

Skowishin graveyard - on left bank about two miles below Skowishin.

10

lohe-ah-Ka-mist. - X

Decision 1876

(Skwawmish Gribe.)

An extensive reserve between Chemi and the Che-ah-Ka-mist-river, including all the land lying between the Skiwawmish river and the base of the mountains, and also including a small

a small block in the bend of the Che-ah. Ha-mistliver extending half a mile westward along the base
of the mountains from a marked alder near the grave
yard at Che-ah. Ha-mist-village, and northwards
to the right bank of the Che-a. Ha-mist-river, so
as to include the point of land on which the village
of Che ah. Ka-mist is situated.

decres 27 1876

Yookwits. (Skwawmish Gribe.)

On the right bank of the Skwawmish liver,

12 nearly opposite to the mouth of the Che ah Ka mist

river, forming a strip about three chains wide and

sifteen long to include vellage and graveyard,

Deceason 27.1876

Wai - wa-Kum. (SKwawmish Pribe.)

Yen acres on each side of the Swawnish

Sings

Juver, a little below the mouth of the Che-ah-Ka-mist river.

Decision gra. 27. 1876 Sohkwiosin and Ska-main.

(SKwawmish Tribe.

On left bank of the Skwawnish river, near the mouth of the Che ah Ka-mist river to form one reserve containing about one hundred acres. The above three reserves subject to any existing

rights of timber lessees.

De-aich-em.

(SKwawmish Gribe!)

nov. 27, 1874 On an island, near left bank of the Skivawmuch river, about three and a half oniles below The mouth of the Che-ah. Ka-mist fiver! The present village on The island being in danger of inundation, a reserve of twenty acres has

been granted, in addition, for a new site.

This is to Contain the old graveyard, and may be twenty chains on the river and ten chains deep.

nov. 27, 1846

## Kow-tain ( Skwawmish Iribe )

On an island on the left bank of the Stwaw. Much river. The present village being in danger of inundation, a reserve of thirty acres has been granted for a new site. This is to be on the main-land close to the island and is to commence at the north west corner of the graveyard, thence east four chains, thence south and west, so as to give the above acreage.

Decrais 1876

Ye-Kwaup-sum. (Skwawmish Tribe)

This reserve

This peserve is also on the left bank of the Skwawmish river. It is to contain a hundred acres and is to be laid out so as to include the point of land to an old Indian post a little below the head. of the big island and to include a strip in the bind of the slough.

Macron 21 1876

Ye-Kwarep-Sum /Burial Ground! /
On the right bank of the Skwawmish river,
nearly opposite the village.

Small Island.

how 27 1876

(Skwawmish Tribe)

Situated on the eastern branch of the Skwawmish manny river, formed by the larger island of Staw a onus.

decision 1846 nov 27. 1846 Staw-a-mus Asland. amof Skwawmish Asland. | Sml

All that portion of the island lying north

of the

of the land applied for by M. Van Bremer, who wishe. to purchase it from the Provincial Government.

never 27 1876

# Schwel wailen Asland.

The whole of this island which is formed by the main and western channels of the oftwawmish river. Also the land opposite to, and of about the same length as the island, eftending from the right bank of the of the wawmish river to the base of the mountains.

grevarion 18 16

staw-a-mus.

(Skwawmish Gribe!

Situated at and outside the mouth of the

right bank of a small river flowing from the east

word

Ha-Ka

..9\_

<u>Ka-Ka-la-hun</u>.

(Skwawmish Tribe.

Situated on the western shore of Howe Sound, opposite to Woolredge Island. To contain about twenty acres including the burial ground.

Chekwelp.

(Skwawmish Gribe /

25

Situated on the western shore of Howe Sound, opposite the northern end of Heat's Island. To contain about twenty acres.

Ohekwelp. (Bwial ground!)

27 Istuated on the western dide of Keat's Island

Reserve opposite White I sland, Trail Bay

(De Shell Fribe)

Situated at the mouth of a small creek at point nearly opposite white Island. To contain twenty acres or thereabouts and include both sides

of the creek.

pecision

Trail Bay.
(Se Shell Tribe)

O'reserve of about 500 acres. Containing the Village, Church, Burying ground, &c. from the douth 2 east corner of Lot 303 east and south to small fir (marked Indian Reserve) on rocky point thence true east twenty-five chains, Thence true morth one hun-

dred and twenty chains, thence true west to Sorpoise Bay, thence along shore line to the north east post of dot 304, thence true south to initial point.

decision

decision

Dee 7.187le

Kut-way-win. (Se Shell Tribe)

a small placerue of about 10 acres on the west

of Porpoise Bay, Vervis Island Inlet.

Oalth-Ki-yim.

(Se Shell Tribe)

a small reserve of about 10 acres on the west side

of Porpoise Bay, Dervis Inlet.

(Burying ground)

Reserved on east side of Porpoise Bay, dervis Inlet

Klay-e-gum

Klay-e-quim.

(Ne Shell. Tribe!)

at the head of the narrows Som. Dervis Inlet:

To include the flat at the mouth of the river

as far up as the Rapids, about 45 acres; a small

patch on the south eastern side with house and

potatoe patches about 2/2 acres; and a small tim-

bered valley on the opposite shore estimated to contain.

about 35 acres.

Chick - wat.

( Se Shell Tribe!

a fishing station about three oniles above

Klay-e-quim, Dervis Inlet, on the right bank of the

river, not to exceed to acres.

Ychah - che - laith - tenum!

(Se-shell Tribe/

Opposite

Dec. Tille nº 6 . /g

decision

Decision Ded. J. 1876

decisión, per 7. 1876 Opposite Boulder Island, Le Shell Inlet, Vervis Nº 18 Inlet contains probably about twelve acres.

Decraion de J. 18 y le

Hun-nae-chin.

(de-Shele Tribe!

Head of Queen's Reach, Servis Inlet.

Is bounded on the morth by a true peast and left sank of Sm amst west line from a marked fir on western branch of N-11

river, on the south by the salt water and on the east and west by the base of the mountains, and is estimated to contain about 320 acres.

Decreron Decreson

Sway-we-lat.

On the northern side of the entrance to Princess.

Soursa, Inlet, Jervis Inlet, Containing about one acres

Decraismo la

Che-loh-sin (de Shell Gribe)

On north

On north shore of Queen's Beach, Gervis Inlet contains about two acres.

precion

/3

Pey-Külk-hum or [Klae-Kulk-hum.]

(Se. Shele Tribe! Jervis'
On north shore of Queen's Beach, Inlet contains about three acres. Ma frus Words

Soo-ah-di.

(Deserted Bay Gervis Inlet / / (Se shell Tribe)

and los Timber Lease subject to rights of Timber

Dee 7.1876 To include the valley from base to base of mountains from the mouth to a marked tree about one onile up the liver on the right bank, and also a strip of land about twenty chains wide extending along the shore to a creek southern boundary of mess moody

dessee.

Ila-a-Thlum

Decision Dec. 7. 1876

16

Decision

Dee 7. 1876

Sla-à-thlum (Se Shell Tribe)

On the west side of Inlet nearly opposite Moorsum Bluff, head of Prince of Wales Reach Tervis Inlet

About 1/2 acres on north side of Millage site. small island, and patch of land for hay on South side of stream opposite wland.

Hwaw-que-ahm.

(Vancouver Bay, Vervis Inlet. /

(Se-Shell Tribe)

a small reserve not to exceed twenty aires

at the mouth of the stream.

Sme-shallum (de Shell Tribe!

a small reserve about two acres at the

Decision per 1.1896

いたも

north east corner of Gender Harbor, Sewis Intet.

Decravon 1. 18 yle

Sii-ah-bin. (Se shell Tribe.)

A stmall reserve of about Three acres at the south east corner of Sender Harbor.

Dec J. 1876

Sal-la-loose.

(Se Shele Tribe.

a small reserve of about three acres on the point opposite Gerran's Bay, Vervis Inlet

Comox District

pecision le pecision de la pecision

Comox District

Original Reserve Section IV Confirmed.

In addition a tract of land, situated opposite sections XVI and XVII and bounded on the west by a line from a post onarRed Indian Reserve opposite the south west corner of Section XVII and of the same course as the western boundary of that dection, said line to be 80 chains long thence at right angles easterly to the main river, thence down its left bank to its function with the Isolum thence up the right bank of the latter to the initial forms. Should however the western boundary strike the fiver in a less distance than 80 chains the river will from such point be adopted as the boundary.

The old Burying Ground on Goode Spit is also allotted as an Indian Reserve, and is to include all the graves.

Qualicum

ز

Dec. 13.1876

Qualicum.

(Qualicum Indians.)

a reserve to comprise about 200 acres has been

decided upon, to include both sides of the river at

The mouth

hanoose

Decision 1876

hanoose.

(Shnonowus)

(hanvose Indians.)

Reserve estimated at 140 acres.

From a marked bedar tree south 20 Chains, thence true east yo Chains, thence true north to shore, Thence westerly along shore line to initial point.

There is a small alder swamp in the morth east corner and a small hatch of good though timbered land in the morth west. The marked Cedar is a little west of an old rolling tree.

Note: Entrance rocks bear about NS°E from marked bedar.

hanaimo

Dec. 20, 187 le

#### hanaimo-

(Manaimo Indians)

The three existing Reserves Confirmed.

In addition 200 acres \$18 and 19. RVIII Cranberry

District.

### Frohing Station!

Setuated on the western side of and at entrance to Decision 18 Bay, in Section 1 Gabriola Island estimated to contain Ded 23 acres of which about 1/2 an acre is cleared.

From a point distant 150 or thereabouts and about May green amount Sis W from south east corner of Indian Nouses, about N 35 W 3,00 to marked stump Thence about N 65 W 6.00 to marked fir, Thence about N 30 E to marked balsam on whore thence following shore line of Bay to hoint on whore line opposite initial post.

Small Acky Island in Bay has also been allotted for Grave yard.

Chemainis (Malalt Indians)

Plant Work 1879 Summer 20 th 1879

Cohemainis.

(Halalt Indians.)

The original Reserves Consisting of an island at the month of the Chemanis River Containing 139 acres and Section & Range VII (100 acres | Confirmed.

In addition Sections 3 and 4 P. VII Containing 200 acres have been granted:

Chemainis /dyacRsun Indians

2

0

Decision 18.1877

## lohemainis.

## (Lype Koun Indians /

These, Indians live on Valdez Island which has not up to the present time been surveyed, and in consequence no reserves have been laid out.

The following Reserves have been decided upon, viz:-

One estimated to Contain about 1700 acres and bounded.

as follows - on the north by bapt Ware's military Grant,

on the west by Sylades Channel, on the east by the Gulf of

Georgia, and on the south by a true east line from a market

fir, which bears about N 30 E from the southern point of

the De Courcy Group.

One at Shingle Soint for willage site to include fraveyard and gardens and estimated to Contain about 40 acres.

and one

And one at the southernmost end of Island for fishing station, consisting of a rocky point, and estimated to contain about 3/2 acres

Chemainis/Yonkulahs

Deans by 11 V

Chemainis

Decaron Jan. 18, 1877

/YonKulahs and Lamalchas

Cowihor and Senela Kuts Tribe

Original fishing station on Somenos breek Consisting of the eastern portion of Section 6 AVIII -Ma Sun Amol Confirmed.

KUPER ISLAND On addition all Kuper I sland with the exception

of Mr. W. Conn's claim of 100 acres.

also Gent Island and a fishing station at

Cowichan Gap, at the north end of Galiano Island 28#9

Phemainis (Chemainis Bay)

Jan 18.1877

## Chemainis.

( Chemainis Bay and Sichameens Tribe )

Sand 9 R VII, VIII, Confirmed.

In addition portion of Section 11, A VII lying

2 west of river, reserve to Contain about 300 acres at the

Head of Oyster Harbour and reserve Containing about

2040 acres extending from Chemainis Bay to Byster

Harbour, but not to include any of the land drained

by mess shotter and macnaughton, and subject to the

Ron Chief Comm' Lands Hark, 26th afreil 1850 respecting Mr Hayher Claim

JA.D.

Hugher allowed respective has been have been been son the series of the

Cowichan Indians

decision 1817

#### Cowichan Indians.

The original seserves consisting of the following sections

are confirmed viz

get 17. 1877

Juamichan Destrict

( AV S. 15,16

R VI. S. 15, 16

/ RYII n.e. hart S 10. - e part S. 11. - S. 14.

AVIII. n/2 8.10 . -8.11, 13, 14, 15, 16, 14

40 17. 1877

### Cowichan District.

R 1 S 11.12, 13, 14, 18, 16, 14 V

R 11. S. 12,13,14,15,16.

R. 111. S. 7. 14 part of 15 part of 16.

R V S. 6.

In addition to the above the undermentioned lands

are granted.

# Job 17, 1877

#### Quamichan District

× R11. S. 12, 13, 14 × R111. S. 12, 13, 14, 15, 16.

A IV.S. 12,13,14,15,16 XAVS. 12,13,14, E/2 14, E/2 18.

RYII

L,y

8 WI W. part S. 10 west part S. 11. A. VIII. W/2 S. 8. W/2.

S. 9. S. e. 1/4 S. 10. A. V. S. 19. Muy a.m. K

Decision 1877

## Courichan District.

RIVS.15. RV.E /2 11. E /2 12. E/2 13. S. 14.15.

R. VI.S. 11,12,13 W/2 14, W. 1/2 15

R. VII.S. 8.9:10.11.12.13.14.15. R. VIII.S. 8.9.10.15.

Also a Graveyard to Contain about half an acre, near the S.W. corner of S. 16. R VII Guamichan District, and five fishing stations to contain not more. Than twenty acres each situated on the Powichan River between Isartlam and Scutze

march 3 1877

Shawnigan District R.V.S. 19.

Saanich Indians

March 3, 18 17

#### Saanich Indians.

The original Reserves Consisting of the undermentioned Sections are Confirmed, viz:

Saanich District.

South

north.

RIW. S. Y, 8 and 9, S. R.I.W. S. 4, 5 and 15, N. M. J. M. J.

RIVE S. 6, 4, 8, S.

no2 : RYES 6, y, 8, s.

R VIE S. 6, 4, 8. S

In addition to the above the undermentioned

tands are granted; viz: Saltspring Island Fulford

Harbour South part of S. E. and S. W. /4 s of S. 53.

6 mayne Island S XIII A at Helen Soint.

7 Saturna Island West hart of & XIII East part of SXII.

Sender Island. 10 acres at Hay Soint to include Indian Houses, potato palches &c., but not to interfere with

In Jod's wharf-

M. Tod's wharf or houses.

Bare Island, miner's channel; senanus Island Saanick 10 Mistrict Inlet. Sur, almit

Saanich District

March 3, 1877

R / W S. 2.3. N

R // W S. 2.3. N

The Malahut Reserve situated on the western short of the Saanich Inlet. From Village Soint 20.00 southerly along whore of Inlet Thence true west about 40.00 Thence true morth about 160.00 to a point, (at a not less distance than half a onile southerly along - shore from the south east corner of Shawnigan District thence southerty along whore to initial point.

march 3, 1877

Shownigan District

Reserve to include two small streams with beach between . It is presumed that the eastern for tions of S. 10, 11 and 12 R. X Showing an District will include

include, the land required.

Meeralow 1877

Goldstream.
(Gishing Station)

at the head of the Samuch Inlet.

13

From a point on right bank of Goldstream live. last through a large fir marked Ind Res. 15.00 thence true west to shore, thence up

right bank of river to initial point.

These Reserves are shown in the accompanying Charts and Sketches and are more particularly desirabled in our instructions for surveyors." They are given subject to existing rights under leases or otherwise.

Sominion Commissed ancho Brothinley Orol Com.

Victoria British Columbia April 26 1844

Sm Sproat Sour Jonniem C

#### ILR #13329 (Pages 126 - 130 in Original Book)

TWO COPIES OF THESE MINUTES WERE LOCATED.
THE ORIGINAL VERSION IS INCOMPLETE, ALL THE
ORIGINAL PAGES WERE NOT LOCATED. THIS COPY
IS COMPLETE, BUT IS A COPY FROM THE ORIGINAL.
THIS VERSION WAS REGISTERED IN THE INDIAN
LAND REGISTRY.

ADDITIONAL INFORMATION RELATED TO ESQUIMALT, WHICH WAS NOT PART OF THE ORIGINAL OR COPY OF THIS SET OF MINUTES OF DECISION, WAS INCLUDED AS DOCUMENTATION REGISTERED IN THE ILR UNDER THIS NUMBER.



# Indian Reserve Commission

## British Columbia

## Minute of Decisions.

In virtue of Commissions and instructions issued by the Governments of Canada and British bolumbia, empowering us to fix and determine the number extent and locality of the Reserve or Reserves to be allowed to the Indians of British Columbia We the undersigned, having in each case made full enquire on the spot into all matters affecting the question Alereby declare the following to be the reserves for the undermentioned Indian tribes peopectively, within the Victoria Superintendency Indians

## Indians of Sooke

Original Reserve Sec. VIII Confirmed in addition & XVI, and two grave yards one setuated in S. VII and the other in SLXXIII.

Indian's of Becher Bay. The following lands are reserved for the

use of these Indians

Metchosin District

R.M. 1

S. XLV, XLVI, XLIX, LXIV and a tract containing about 220 acres to the west of and adjoining SXLIX. The Burial Grounds at CreyRe Point, the Rocky Islets in Becher Bay and opposites

Esquimalt District

A Fishing Station to Contain about

5 acres on the Government Reserve S.CX.

at Albert Head.

The negociations with the Esquimall and Songish Indians are at present in-

Shuin Commin

Encho Bonkinlay
South Commissioner

South Commissioner

Victoria

June 11, 1847

#### **ESQUIMALT MINUTE OF DECISION**

THE COPY OF THIS MINUTE OF DECISION WAS NOT ORIGINALLY PART OF THIS SET OF MINUTES OF DECISION; IT IS UNRELATED TO THE OTHER MINUTES IN THIS ILR ITEM. THIS COPY ORIGINATES FROM A DIFFERENT COLLECTION OF MINUTES (found at pp. 258-62 in the original volume). IT IS INCLUDED HERE AS IT WAS MADE PART OF THIS ILR ITEM.

# Esquimalt Poistrict\_\_\_\_

The land reserve of these Indians on the harbour of Esquimalt appears to be the private property the tribe by a mutten agreement made on 30th april 1850 between the Chiefs and people and the agent of the Budson's Boy Co, acting on behalf of the Crown and by the land having been formally let apart for their perpetual use and benefit, but the Commissioners so far as they have any authority in the matter; confirm this reserve as surveyed, to the Esquencalt

Indians.

It was part of the above agreement that these Indians should be permitted to carry on their fisheries as formerly.

The reserve mentioned in this minute are shown on the accompanying sketches except the Victoria and Esquimalt heserves which not having been changed, and having already been surveyed, do not require to be delineated, and except the Common pasture land intended for the Okanagan and .... Penticton Indians and portions of the seserves for the Kamlooks Indians

Indians the boundaries of which have not yet been finally decided upon.

•

.

with respect to the water rights confirmed or assigned to the Indians by the foregoing\_ decisions the Commissioners sespectfully express an opinion that the Rominion Government Should inform the Knowingial Gover ment as soon as practicable what quantity of water the. Indians will require at the reserves so that the surplus of. water available for woord by settlers, may be known Signed aley. C. anderson arche Me Kinly Grov. Commes G. M. Sproat Je Domnissioner bietoria may 8th 1848

#### **AUTHORITY**

THE FIRST PAGE OF THIS AUTHORITY WAS LOCATED IN MISCELLANEOUS MATERIALS. ALTHOUGH THE PAGE IS PARTIALLY DAMAGED, THE HANDWRITING SUGGESTS THAT IT BELONGS WITH THIS SET. THE DATE STAMP AT THE TOP INDICATES THAT IT WAS USED BY THE McKENNA-McBRIDE COMMISSION.

PROVENANCE OF THE MARGINAL NOTES IS UNCERTAIN. THEY APPEAR TO BE CONTEMPORARY NOTATIONS, POSSIBLY MADE BY A SURVEYOR.

## ILR ITEM #1023-1 & COPY (Pages 152-262 in Original Book)

TWO COPIES OF THIS MATERIAL HAVE BEEN LOCATED: THE FIRST COPY WAS REGISTERED IN THE ILR; THE SECOND WAS PART OF B.C. CABINET MATERIALS. ALTHOUGH THE TWO COPIES ARE WRITTEN IN THE SAME HAND, THERE ARE PAGE DIFFERENCES IN THE TWO VERSIONS.

Julion Heserve Commen Florer Superietteria Le Vertee of Phunissivis and histructions usical by the Government of Canada and British Edunbia Empowering us to fix and determine the mucher Esteut and bolality of the Reserve or Reserves to be allowed the Iledians of British Columbia Me the undersigned having in Each Case made full ruquiry outter Epo

lite all matters affecting the question Hereby Declare the following to be the Reserves for the undermentioned Sudiain tribes respectively. The date of our decision in Each Case is stated in the following bages. - North Thompson River and Canol Lake With Thompson and Canos Lake Sudeaies, Which tribes agree to have a Meserve lituated upon the North Showbson River brunded as follows, bigt- On the South

by a true east and west line, tunning from the left-bank of the houte Thoupson River, through and twenty Chains beyond a marked kine tree wear the trail about forty three miles from Hamloops / thende in a northerly direction (20 as to make the steep Eschy masses on the face of the moun-- Laide the Eastern Doundary of this Nº 1 NORTH THOMPSON Sortion of the Pleserve I to the Spot about twenty Chains worth of the Church Where the trail strikes the hill side Lo as to wichede all the low land. theuce along trail to the hew by Eval Stone Creeks to willude the whole of the low bound bounded su the wette by the Mich-Cluck-Choo-wan breek of the

last by the base of the mountains, and on the west by the horth Thompson River as far South as Mil the liteal brief. A piece of land forty chains square, adjoining the above Meserve at the here he Roul stone Creek having its centre at the coal outerop on the bank of the creek, where a small tree is marked will a broad arrow. The following feitures Stations. for the about Sudiais and in la far as the Buriling Miner and Sewer Bell riberies are Concerned also for the Rambooks Indians. Diff. Fire acres On the left-bank of the north Moupes Revier, hear the little Forl-and hearly Mposile

opposite the mouth of the Schalliston Bours 3 of the Barriere Revir and about four Sundred Cards from its mouth also five acres ou the left-bank and Pour ent at the mouth of Sewis Creek.
A Greserve is also made of the Het Sudian Settlement at Canol Lake but the precise boundaries mustbe hereafter défined, as the Commis-- Storiers have not-blen able to buit Caux Lake. this season.

Haceloops\_\_\_\_ Hamloops Sudiaies A Keserve as follows vigl- From no i the South last Corner of townshiping true north, Seven miles, thence true West about lix miles and a half to the left-bank of the houth Thompson Never, thence Nown its left-bank to its Junction with the South Shoupson Mier, thence up the right-bank of the latter river to the Solth best bost of Lot-243, thence up the west boundary of Said bol- to its worth west corner, theace true worth to the Southern box Adary of township og, theree true Earl-lo initeal point. The Keserve to tichele

all the land within the above boundaries with the Exception of a piece on It hal's Creek, one hundred and listy Chains by twenty Chairis, bruown as the Ochiedane Ranch. In Jump Inter le fesheig tation at Bartlett

Jump 19: 87 Alwerales fre Eurption outte Haulogs

hiera wad also a track-of wood land

hiera wad houte Thompson hier as may

he hereafter marked out by the Sudian. Meserve Commission, as the undersigned with what the besit-the place. Where the Shall sudeaus urgently desired a small hay meadow to the with fall of their reserve, but as the Commissioners were mustle their season to bisil-the place they promised that the Sudian Reserve

Meserve Commissione would on the first-opportunity Examine and Accide upon their request. The prior right of the Sudeairs as the Adult owners or occupiers the Soil to all the water which they lequire de may require for brigation and other purposes Juhn It Tauls Creeke and its Lources and northern tributary is, 20 far as the Commissioners have authority in the matter declared

and confermed to them.

9

Headman's Creek-Deadenaus Creek Indiaies The boundaries of the Meserve are as follows, vije- Commencing on the right-bank of the Thompson River at the mouth of a gully, which passes a little to the westward of the ruis of an old house at Bates Flat thence up the July about three miles and à half Etituce in a north Westerly direction parallel to the general course of the Deldensus Creek balley to the right-bank of the Westerte branch of Deadman's Creek, thence down the right-bank of said branch to its entersection with the western boundary of

IN Tumpmatrers fire Emption Clasine, thence Southerly to Touth west post of Said Clavie, Cheice along the Southern level of clasice and its continuation for a Clistauce of forty Chains Easterly from. main creek thence South Easterly, par--allel to the general course of the Deadman's Creek valley, to the right-bank of the Moupson river theuse down the right-bank of river to uniteal point. The prior right of these Suchaiis to all water they require or may require for cirigation and other purposes from Deadulaus Creek and its tributaries and from such adjacent sources of water Supply as may be described by the Sudian Pleserve Commission on a further Examination

Examinatione is, so far as thee Commissioners have authority in the matter, declared and Confirmed to them.

Stutte Thompson Hivir and -Faluvu aru Great Eluswap Lake-South Thompson, a Mishahnittle Hedraiis. Ald Heserve on right-bank of South Inoupson at his Rabinth Greek forfined as follows. Commencing at the South. last Corner state marked SIR no 1 situated at the function of the north brauch of Histralwittle Creek with Thompson Rever, follow the meandernigo of the Stream to four large cottonwood trees, one of which is broken of half way up, Played and marked SIRmol Cross South brauch of hiskahuitte Creeknown taking in the Lucleair Stato Chatches

to two large cottonwood trees, one of Which is marked & I mo , follow the meandernies of the creek to its buttel. from a large lake, at which print two large fix trees are blaged, and the marked 80 Dom for S. M. Corner Continue along the meandernies of the East Shore of lake to a Small creek which feeds il-at its northern End follow along creek to a tree blaged on its bank form corner, From this printthe withere buildary runs 30° E to bank of Thompson River, two hund-- Led and hineteen Chains, where a Stake is placed and marked somme. forme. Corner, on the Edge of the Eiser linewediately below this State a large Coulder

Bro Jose

×256.68

Avilder fifteen feet Square Stands lumovable, from this soul-follow the meauderings of the Stream tos is Corner Stake at the mouth of nishahiille Breek Su addition a Strip of land Separated by the South Thompson Kiver Jeouthe Ald Heserve and outle left-bank, barallel to the general course of the tiver, commencing al-a rocky Ruff Univediately opposite not grahamis Moelling house, and tunning north Easterly to the southern boundary of Mr. Me Begans Claine, with a vialle de about a mile, from the bank of the swifted. to such provision as the Sudian Kenrae Oblumission on further trammation may make

neskainlit

make to mable neighbouring white Lettlers to oblacie timber feel of cost for use on their fareus for faren brildenzo, Jeuces, and fuel, and for these surposes. July. In addition an ou falmon arm, Great Thuswap Lake hereafter described in this minute is given to the Histochielthe Lucleais lie Common with the Little Shuswap Lake Ludeaus and the adams Lake Ludeaus. She prior right-of the Historhuilte Sucleais, as the oldest owners or occupiers of the soil to all the water which they require or may require for brigation Lake and Creek is so far as the Commes Leouirs have authority withe matter declared

and Confirmed to theme, Subject-only to the water requirements of the adams Lake Sudiais on their adjacent reserve and as regards the abovementioned addition to the old Meserol, the dishabilithe Lucleaus are to have bleat they require of the water from the Creek Which flows wito the South Thompson Kevir hear the house of M. Chase, Subfiel-Andy to the Elquirements of White Letters Who have Elevaled water from Said Creek.

Adams Lake and South Thompson River and Salmon aren. Thuswap Lake adams Lake Sudianis Ald Reserve Confermed and & be bounded as follows, Commencing at-the worlt west-corner stated marked ass. R. Lituated on the East Shore of adams Lake, hinety Leven Chains from the outlet- of adams kiver, Adams River to hubite of the Creek, at Which point a large Cottonwood tree no 1 is Played and marked, as IR, follow the meandering of Creek one mile and a quarter to where it-forks. The East boundary

Tuestaler

Arudary runs along the west fork of Stream to its rise and across face of mountain until it buts the worth Hudary line From this Sout the Joursday runs to initial bring on the lake. Besides the above the adams Lake tribe have fifteen chains square of land situated on the west shore of lake about twelve miles from the outlet- & adam's Heirer. - Au addition of fifteen scres for a fishing Station as Thower on Shelch is given to wichede the point formed by the Lake and adams Kiner at the commencement of the right bauk of the latter. In addition a trail of land

bounded on the east by the Louth Thompson River on the South by the Rishabuilth Pleserve on the Westby the creek falling wito hishabiilthe Lake and on the north by Little Muswap Lake and a Straight line from the South western Evener of lake to the above creek. Is include the whole of the land bunded as above with the Exception of a piece of land containing three hundred and twenty acres, said to be owned by M-I Walker. also a strip of tuber land commencing at-the house East-Corner of the Little Thuswap Lake and Extending from the portion of Little Shusway Labre Indians Reserve

( now occupied by Line) Loutherly, along the rastern shore of lake a distance of tut miles with an average width of a quarter of a mile In addition a Meserol du Valmon Arm Meat Thusion parke, hereafter described in this minute is given to the adams Lake Guideaus in Common with the Mishalmilth Judians and the Little Muswap Lake Judiaiis. The right-of the adams Lake Sudiais to all the water which they require or may burkeses brown the creek forencing the western brundary of their Reserve luig adjacent to the hiskahnilth Mederve and from Mis hahwith Lake

authority in the matter, declared and first possessed by the histamilth tribe, and subject to the water requirements of white settlers who have recorded from these sources of Lupply.

Little Muswap Lake, Great Thuswap Lake and Jalmon arm-Little Muswap Lake Sudiains a Reserve bounded as follows. From the mouth of adam's Prech Southward along the Shores of the Great Thuswap Lake down the right bank of the South Thompson River to the Little Lake along the northern and western Shores a Little Lake to a rocky brint about half a mile beyoud the South East post of the all Reserve, thence Westerly about a mile to wichede the points of two grassy ridges thence hours erly to the north west post of the old Reserve, theuce following base of hill (to wielucle beuch) to blowns

Creek, theuce down right bank of. Creek to initial point. a small reserve at the north Eastern corner of Little Lake and bounded on the west by the left-Chum aux bauk of the South Thoughton Kiver, on the South by the Shore of Sittle Lake and a straight-line running from the north East Corner of Lake through a welly bluff, and on the north failside by a straight-line across the Valley of a Small creek (Siiis Creek) and by the base of the mountains to melude a small prairie and all the flat-land at the mouth of the Creek. Also a track-of about twenty

acres about three auch a half miles up the last mentioned creek where there is a meadow. + a brack-at Scotch breek, bounded as Jollows, from the mouth of Scotch of lake thence northerly & a worky Wester Court bluff, near arcicle the Stream Claves the mountains, thence westerly across the valley of the creek, a Sufficient distance up and across the creek. to viclude the horse-ford and botato patches, thence Southerly along the hill side to a possible a like with the mouth of creek. and bench lie Shore a lake, thence Easterly to mouth of creek. a Reserve

A Preserve on Salemon arm, Great Muswap Lake, hereafter described lie this minte, is given to the Sittle north Bay \* Muswap Lake Gudeaus lie Common with the kiskahuilte and adams Lake Gudeaus. The prior right-of these Suchaiis (the Little Muswap Lake Sudiais) as the Halest owners and occupiers of the Soil, to all the water which they require or may require for irrigation and other purposes from adams, Creek, olottele Creek, Sein's Creek, and also from a lake on the high land at the South west portion of the reserve on west side of

Little Olmswap Lake is, lo far as the Commissioners have Authority in the matter, confirmed and Jivin to them.

Valuon arin of the - Great Musuap Lake -South Thompson or niskalwilte Indeais, Adams Lake Gudeaus and Little Thuswap Lake Sichais lii Common a Reserve at the mouth of the Palmon Revier, commencing at a bluff on the right-bank of the Ever, thence rasterly across the valley of the river to base of me mountains thence Southerly along base of mountains to lake, It as to luchace a flat brink-, thence westerty and northerly along shore of the lake. to a point-half a mile beyoud the mouth of Salmon Rever,

thence northerly to the abovementioned Huff. Should however the mouth of the Chick tahkt-cheen Creek not be within half a mile of the mouth of Saleuon Kiver, a Separate additional reserve, not-to Exceed twenty acres is assigned to them at the mouth of the Chick tahkt-cheen Creek as & Jishuig Station. a Reserve distant by the

A Pleserve distant by the

Shore live about sever miles from

the mouth of Salmon Rever in

the bay on the rastern side of

Salmon arm, consistency of a

Strep one mile deep, across the

head of the bay, and its tutere

width,

widte to be Extended Southward, Is as to include a strep on the Southern Those of the bay, twenty Chains will and reaching to a conspicuous Yorky Sluff on Shore. The right of the Hiskalwilth, Adams Lake and Little Shuswap Lake Sudiais, in Common to tell the water Which they require or hisy Lequire for virigation and Other purposes from Salmon Kiner auch from the two creeks as thown on Sketch, flowing through the reserve wito the bay on the Eastern Sièle of Vallenon Mun 10, as far asthe Commissioners have authority liethe matter declared and given to them.

30

Phellem Cheen and Kelson Valleys Gellemchem Sudiaus. The following lands Bigl-T34, Westhalf siesing bottom of siglast of Valeum Revir 520 West half and South rast quarter sa, South half Saa Sag portion of 530 East of Palulon Rever No 2 735, Mest-half Say Sas, East half Sag Say Except-that-portion occupied by Mu Lumby's Claure, East half 532 Sis, Sis, west of Creek as far South as the north East Corner of Participa [marked] T385'a West-of the Creek and Mr. Fortunes Claure and houth of

31

the Apelleuncheen River 53, 54, East half 55, 510, East of Mulleuncheen Mirer wicheding pennisula and Island so north of the river and a harrow this along the light back of the river, running through sin and Extending about two miles above a pouil-opposite het fortunes house to wichede hay meadows. also a brivial ground containing about 3/4 acre in Me Freture o field and Seventy five acres on the Great Muswap Lake at Eagle Pass to include at the latter place the feihery, house, and lingerodements.

Managan Lake Jorthern Gart-Sudiais head of Managan Lake Meserves as follows. From a bouit-on the right-bank of Jalush River Ilus 1 litersected by the Stathern Studery Sig Tay true East to houth East Corner S'18, T3 4 therice true South three miles thence true East half a mile, thence true South to miles and a half, thence true East half a mile, thence true South to wiles and a half thence true East three quarters of a mile thence true South three quarters of a mile

thence true last-a quarter of a mile,

thence true South a quarter of a-

mile there true rut to headow Creek theuce following down the Creek to bost the South arst-corner of M. O. Steepe & purchase Claim of Hour hundred and righty acres there true last houty six chains, thence true south about a mile and three quarters & Small lake thence along Western Shore of Lake to its Southerin extremely thence the South to ? Post-T8 S15,16,21,22 thence suson (true) to Shore of Managan Lake, thence following round the Shore of the northere drew of that-lake, and barl-of the west-side of that lake, so as to wichede the flat hear the mouth of Pack Heirer to a point-

on the western Shore of the lake tutersected by the Southern bound ary of I'm, Cheuce true west-to the South Past Corner of 54 Tr3, thence brue north lix miles, thence N 450 akanagan E (true) about Seven miles to the South East-Corner of 536 I'm, thence true houth six miles, thence N 450 where about two miles and a half theuce down the right-bank of dalmon River to writeal point. Ty, all that portion of the South West-quarter of sastquing fast and . Other Pike South of Meadow Prech and Spell uncheen Lakefalso, Statte West-Harris No 3 quarlet of 513, lwar Like I's a Small price of land

Poursell as follows. I som the houth West corner of saftrue last, therty

five Chauis, thence true worth thenty Chains thence true wate len Chains thence true South to lake theuce, along shore of lake, Westerly and Ioutherly, to the Southern boundary & horthern half of the hortet west quarter of 15 24, thence true west-to lection live theuce true worth, twenty Chavis to initial point. Iga portion of saa on the Shore Rong Kalke of Long Lake, and on the right-M.5 bank of the Coldstream to wellen all the Sudeau houses, bluces, and graves, together with a Contiguous

Contiguous portion of 5 23 I'g a portion of sofrom the Production of the South arm of Than not be the Stream Which Euros through Priesto Valley up the Eight-bank of Said Stream, to its untersection by the northern boundary of Lot 62, theuce East along Such boundary theuce true horte towards the hills, and true welto the lake so as to willude the Judian Jisheries and about fifty acres of land including the old cuttionted fatch. Bobestern halves of the horth he west-and south west-quarters of

52 and Eastern halves of the worth 10.7 East-and South East-quarters \$53. Bolastern half of the horte Duch Rake East quarter say the north best-Mr. 7. quarter 535, and a Strip estending northwardly as Shown on Metch. Hun Taball that-portion from the South East Corner of Lol-133 true South five Chains theuce moon and true East about theirly two Cleanis, 8 thence true worth to worth East Corner of Lol-133 thence South Westerly along Eastern boundary of Shill bot Intial point! I herpetual right-of busturage So far as the Commissioners have **>** authority in the matter, is given to these Sudeaux upon the

between on one Side Phanahan Lake and on the other! Side Loughake and the hunamed lake from Which Long Lake is Separateel by the hatural Chuseway Known locally as the Mailway the Said track-to have ilt Southern boundary alal-the narrowest-bart-of ilbetween the lakes and to have its hortheree boundary adjacentto the lands at Triesto Valley and head of Long Lake occupied by their letters as may be determined by the Suchair Reserve Commission on further . luformation

information but-the above Gusturage right-of the Sudiais on the Said tract-is to be Enjoyeel by them lie Common with those White Letters Owning not-less than three hundred and twenty acres actually resident-buttuir forms or represented by actually resident-agents, not-Sudiais For Cheriamen Carrying on as such defuts the buisness of farming bour file on the farms of their Employers whose lands to the extent of wel-less than fifty acres, are, or may be withele a taduis of thirty miles from the post-al-the north hert-Vouedary.

boundary of the diests Valley Judean Jeshery Esseral Westell is a boution of S30 Ig. If the Moreiceal Government can late the Steps necessary to Carry butthes arrangement or a Similar arrangement with the consentof the Sudian Department and if further il-Can be arranged between the Romanic Government and the Suchair Department that-this trackof Common land is to be grazed lu weiter Ouly the Chunissioner Velieve that the arrangementwill benefit both the white Settlers and the Sudiais. If the

## PAGE 41

THIS COPY IS MISNUMBERED - THE PAGINATION OMITS PAGE 41. THE TEXT IS COMPLETE. NOTHING IS MISSING.
(See p. 266 in Original Book; p. 38 in additional copy)

of the arrangement is not within the Convers of the Commissioners or Camolbe carried out, the Said track-gland to be Sudiain Meserse. -She prior right-of these Suchairs as the Raest Towners, or occupier's of the Soil, to all the water which they require or may require for erkigation and other purposes from Meddow Creek Tack Kiver Riest Mly Miser, and Mission Miver, and other Streams flowing by Sartly flowing through the Maulgan Judgale Heserve de Meserves lits Managan Lake by litto Thelling -Cheen Lake, I wan Like, Long Lake and from the Sur Streams flowing Uspectively!

43

respectively entrance out of the humaned Lake in the northern Jant of Goviship 23 is, So Par astil Commissioners have ant-Swriter in the matter declared and Consissed to them, but cottal- no use shall be made of the water of Meadow Creek that - Shall have the Effect-of flooding the meadows Idid to be owned by I Greekow, and C B Helfe and Sotteal-in respect-of the water flowing through Muserves la Sovuship 20 Lections tuo and three and in Township 23 Section 3 yand 35 the water right of the Sudians except as Connected with the Indian Gideau Jisheries

Sudian fisheries there, and cuttivation of Seventy five acres of that land, Shall Lauk in priority next after the water requirements of white lettlers who have recorded water at these places and so that at the Small leserve at the mouth of the Coldstream which flows pastand not-through the Heseroe the water right-of the Sudian's Shall except-as connected with their fishing Extend only & agricultural abel residential purposes. Wite. Mr Cornelius a'Reife althe head of Managan Lakehas; since the decision of the Couniessioners

as to the above lands made a claure to 320 acres of them under a pre-reuption record of his dated 29 April 1873. The Commission. is of opinion that the land is au old Ludeau Settlement, Which Could not be legally fire. Supted or Merchaseel and moreover that he B'Reefe has not-lougheid with the pre-Euption law as to this land. If he has a title to it-the Provincial Morningent will be weder the obligation A Maining the land for the Sudicius as they Edquire it-to make up a teamable area of arable land for their dest, and there is no other such suitable land adpining their reserve.

Managan Lake, Managan-River and Dog Lake \_\_\_\_ Penticton Gudeaus. From a kouil-on the western Shore of Doy Lake marked by his Ellis' Cattle fence arstward and Southerly about one mile and half thence in a South westerly derection to an Maron Kevir to a Sout-a little above the crossing, thence up harrow. Revier to a Surall prairie about a mile above the brossing of the bregade trail es as lo melude the prairie theuce north across the Shoulder of the Insultain to

the bregide trail theree wette. rely like brigade trail & Hout River theuse down the highl-bank of Stout Hiver to Phanagan Lake, thence Southerly about the western Shore of Managan Lake to Managan River thence Mowe the right-bank of Managen Giver to Dog Lake theree down the Western Shore of Dog Lake to luiteal Societ. Also three hundred and twenty acres at Ricola Mairie hear the Crosseig of the creek, a fortion and cultivated by the Sudeaus. a strip about one mile wide

and the miles long running from the north East Corner of Dog Lake. about No. E. there is a cairie of stones at the west west Corner, From the Cairie the northern boundary bears abouts'soon to a bolltary tree on a bare hill. Hus last hand puèle of land is queix as a timber reserve. The wood now allowing or to grow is to belong to the Sudiaus! The Soil is not to belong to them. The Object-of this arrangement is to afford their having are inducement to locate ou the Spol- If the arrangement

arrangement is not-wither the Bowers of the Commissioners or Caucial- be carried out, there the piece of land to be Suchen A pasturage so far as the Commissioners have Authority lu the matter is given la thèse Sudeais upon the hurceupied tract-of land liquing between Stepannier Herik and Strul-River which flow wito the West-lide of Managan Lake and Extending from the Shore A Managan Lake to the All Bregade trail and for tus miles beyond it following

its sumosities, but the above pasturage right-of the Sudiais on the Said brack- is to be Enjoyed by there in Common with those While Settlers orming not-less than three hundred and twenty scres, Actually resident-on their farms or represented by actually residentagents, not-Sucheais not Chiciamen Earrysie on as euch agents, the busiels of farming bona fide On the farms of their Elaplayers. whose lands of the Estent of not-less than fifty acres are or may be within the district Esteuding twenty miles States Westward from the Grueral Mirection

Ramor

direction of the west shores of Managan and Dog Lakes, and Herir and bounded on the worth by Blax Revier and on the South Oy a levie drawer westward as a prolongation of the northern boundary of township so or whose lands to the above Estent are, or may be on the Eastern lide of Managan and Dog Lakes, and Skanagan Kirier not-have there four miles from the mouth of Inake Kiner Win flows through the Sudian Meseroe lito the Managan River. If this arrangement-which in

the specieon of the Commissioners would huefil-the white letters and Juleaus alike, is beyond the sowers of the Commissioners or cannol-be Corried out, the said track-of Common land to be Sudicie Heserve. X The prior right-of these Suchaiis as the oldest owners or occupiers of the Coil to all the water which they require or may require for Prigation or Alter purposes from the Stream at hicola Prairie Stout Shake, and Maron Mivers On other water courses within or Moreing therough or touching their Elserbes, is so far as the Commissioners

Commissioners have authority in the matter, declared auch Confermed to theme.

571

all the vacant land in Sanships 5 and 6 bying that of the Phanagan Miser and Osvoyos Lake also a Strip Obrusted on the South west by Osooyos Lake, on the houte the hourtains, on the north west-by the Southern bound Are Emplion. fre Emplion. also a feiting station at the Gool-of Dog Lake, about twenty Chains wide Extending from the Gool-of the lake so as to luce

Atte lides of the Managan River as far south as the breek the northern brundary of M. Heagans fore ruption claime. The prior right-of these Suchesies as the ddelt owners or occupiers of the soil to all the water which they require or may require for iveigation or other purposes from all the water Courses or Streams, Within or flowing through su Touching their Meserols, is so far as the Commissioners have auth - Deity in the matter, declared and confirmed to them. Itte. It-is understood that - as the Indiais & spressed

Strong assire to have a more Estended frontage on the Managan River, the Sudiain Meserol Commission, ou teturing met season to Osogas from actoria, may alter the above decision, if they find il-passible to Effect-this Afrel- but Such atteration must be made with the full consent of the Sudians.

Vietoria Superintendency Victoria District Sugish Endians The land reserve of these Sudians ui the harbour of Victoria appears to be the private property of the tribe by a written agreement made On 30 april, 1850. Vetween the Chiefs and people and the agent Atte Audson's Bay Co, acting on behalf of the Crown and by the land having been formally selaparl-for their perpetual use and bluefit, but the Commissioner

Is far asther have authoritis in the matter continue this keserve as surveyed to the Junih Sudiain trattur with Deadman's Slaved ly Victoria Garbour and also the northern bart of Discovery Island and the whole of Chatham. Island and the sland linen-- Adiately west of Same, which three latter were reserved for these Ludians by Johnway Douglas ou 10th June 1863 It was barel- of the above almeenent that these Sudians Ithould be hermitted to carre On their fisheries as formerly.

Esqueriall-District-Esquinall-Sucleaus. The land reserve of these Sudians on the harbour of Esquinallappears to be the private property of the tribe by a written agreementmade on sold april 1850 between the Chee's and people and the appulof the Gudson's Bay Co, acting on behalf of the Crown and by the land having been formally Selaparl-for their perpetual use and bluefil-, but the Commissioners lo for as they have any authority in the nather, Conferin this reserve as surveyed, to the Esquinall-

Sudiais. Il-was bart- of the above agreement that-these Surious should be permitted to carry on their fisheries as formerly. The reserves mentioned in this mercule are shown on the accompanying Sketches Esceptthe Victoria and Esquimall-Reserves which not-having been Changed, and having already been lurveyed do hot-teglire to be delicested, and Escept-the Common hasture land withurted for the Managan and Pluticton Sudiais and fortions of the reserves for the Hameloops

Sudiais the bruidances of, blick have hol-fel-been Juilly decided upon

•

42

With respect-to the water rights confirmed or assigned to the Sucleans by the foregoing Accesiones, the Commissioners Les pectfully Express an opinion that-the Dominion formula Should inform the Provincial Movement as Isou as practicable What quantity & water the Endeaies will require at the Leserves so that the Curplus I water available for record by Settlers, may be drewn

Van Reserve Commission birtue of lowerisseous and instruc tions lisued by the Governments Cauada and British Colinabia len to fix and determine the humber, stent and locality Perserve or Reserves to be allowed "- Eudiaus of British Columbia. Te undersigned havere du la

Gereby Declare the Arlbowing to be the Reserves for the hudermentioned Indian tribes despectively. The date of our decision in each case is stated in the following bages. north Thompson River Pring Lake North Morupson and Canoe Sake Indeaus, which tribes agreed to have Elserves in Common. a Reserve Lituated whom the horth Thompson River Vounded as follows, Will- on the South by a true East and west-live running from the left-bank of the north Thompson River through

3

and twenty Chains beyond a marked Seile tree I near the trail about forty. three miles from Hambooks! thence in a northerly direction, Is as to make the Steep Every masses on the face of the mountation the Easteren Douedary of this portion of the Pleserve to the Shot-about twenty Chains north of the Church, where the trail Strikes the hill side, so as to enclude all the low land, thence along trail to the hew hy hund ston Creek to include the whole of the low land bruiled on the north by the Chuck-Cluck-choo-wah Creek on the east by the base of the mountains and on the west-by the houth Thompson

River as far south as the cintial forcista fice of land forty chacies

Square, adjoining the above Pleseroe

and at-the hew-hy-kwel-ston Creek

having its centrel at the coal outerop

on the bank of the creek, where a

small tree is marked with a broad

The following fishing Stations for the above Sudiais and in so far as the Barriere Theore and Swis Creek. Gishereis are concerned also for the Plantoops Incleais. Vige Five acres on the left-bank of the horth Thompson Thiser, near the little Forl-and hearly opposite the mouth of the Schallistic

Creek, also five acres on the left-Jack of the Barriere River and about four hundred gards from its mouth, also five acres on the leftbluk and at-the mouth of Lewis Creek. a Preserve is also made of the old Sudian settlement at Canol Lake but the precise boundaries must be hereafter defended as the Commissioners have not been able this leason to visit

Cause Lake

Haceloops\_ Hamloops Ludeaiis. A Keserve as follows vijl-From the South Past Corner of township 109 true northe seven miles, thence true west about lix and a half miles to the left-bank of the north Thompson Theore, theuce down & its left-bank to its huction with the South Thompson River, theuce up the right-bank of the latter river to the South west Bost of Sol-243, thence up west boundary of Said lot-to its north west corner, thence true worth to the Suthern doundary of Toweship 109, theuse true East Post uiteal point. The Keserve to tuchede

all the land within the above boundaries with the Exception of a piece on It- Pauls Ereck, one hundred and listy Chains by twenty Chains, Known as the Thiedam Hauch. A Gishing Station at Bartlett Revouants pre-tention on the Francops Ricola wand also a track-of wood land on the horth Thompson River as may be hereafter marked out by the Sudiane Pleserve Commission as the undersigned were this Leason unable to visil-the place. Note-These Sudeaus wrigently desired a small hay meadow to the horth East of their reserve but as the Commissioners were unable to visil-the blace this Season they promised that-the Judian Preserve Estunission

Commission would on the first-opportunity Examine and decide upon their remest. The prior right-of the Sudians as the oldest owners or occupiers of the Soil to all the water which they require or may require for virigation and other purposes from It hall breek and its Isurces and northern tributary is, Is for as the Commissioners have f authority in the matter, declared and Confermed to theme

Deadman's Creek. Hadwaiis Creek Sudicies The Joundaries of the Reserve are as follows, vigl- Commencing on the realit- bank of the Thompson Rever at the mouth of a gully which passes a little to the westward of the ruins of an old house at Bates Flat theute up the cully about three bieles and a half, theree in a north westerly direction parallel to the general course of the Deadensu's Creek Valley to the Veight-bank of the western branch of Deadenais Creek, thence down the rightbank of said branch to its intersection with the western boundary of his laupmaker's pre- Emplions

pre- Emplion Claim thence Loutherly to South west post of Said Claure, thence along the Southern line of Claime and its continuation for a distance of forty Chains Easterly from main creek theuce South Easterly Garallel to the Queral Course of the Deadwars Creek balley to the right-bank of the Thompson River, thence down the right-bank of river to untial bouil-The brior right-of these Sudiais to all water their require or man require for irrigation and other burposes from Dladenalis Preek and its tributaries and from such adjacent Sources of water Supply as man It described by the Indean Reserve Commission on a. further Elamination

Estimissioners have authority lie the matter, declared and Confermed to their.

South Thompson River and Salmon Uru, Great Mustrap Lake South Showpoon or his Kahnilth Judiais Old Reserve on right-bank of South Thompson at niskahnill Creek Conference as follows. Commenceing at the South East Corner State marked. I. S. no I situated at the Junction of the north brauch of hiskahnitth Creek with Thompson River, follow the meanderings of the Stream to four large cottonwood trees, one of which is broken of half way up, Blazed and marked S. A. no! cross to South brouch of histrahuilth Creek 2812 taking authe Indean botato batches,

to two large cottonwood trees, one of which is marked S. I.R. no 1. follow the meandereigs of the creek to its buttet from a large lake at which bout two large fir trees are Hazeel and one marked S.I. A. no 1 for S. W. Corner Continue along the meanderings of the East-Thore of the Lake to a small creek Which feeds it at its northern End, follow along creek to a tree blazed on conner its back for h. W. Everte. From their point-the northern boundary runs o 30.2. to bank of Thompson River tuo hundred and hineteen Chains Where a State is placed and marked SIR hop for I. E. Corner; on the Edge of the river limmediately below this State a large boulder

Boulder fifteen feel-square Stands Cumookble, from this point-follow the meanderings of the Stream to of E. Corner Stake at the mouth of Riskahnitth Creek In addition a Strip of land Separated On the South Mourson River from the Old Preserve and on the left bank, parallel to the general course of the river, commencing at a rocky bluff, uninediately deposite M. Graham's dwelling house, and running horth Easterly to the Southern Orundary M- M. Breaus Claine with a with of about a mile from the bank of the river. This addition to be subject to such Brovision as the Sudian Preserve Humission on Jurther Mamination

make to enable neighbouring white Letters to obtacel timber free of cost for use on their farms for firm buildens Lences and fuel and for these burbales Only. In Addition a reserve on Salenon arm, Great Amenap Lake, hereafter described in this minute is given to the Hiskahnilth Judians in Common with the Sittle Muswap Judians and the adams Lake Indiais

The prior right-of the hiskahuith.

Sudians as the placet owners or occupies of the soil to all the water which they require or may require for irrigation and other burposes from hiskahuitte. Lake and Creek is, so far as the Louisn issoners have authority in the matter, declared.

and confirmed to them, Infect-only to the water requirements of the Maus Lake Indians on their adjacent reserve. and as regards the abovementioned addition to the old Reserve the nikahuilth Judiaus are to have whalthey require of the water from the Creek which flows with the South Thompson Priver near the house of hit Chase subject to the water requirements of White Settlers Who have recorded water from Said Creek.

Adams Lake and South Thompson River and Salmon Arm. Great. Muswap Lake adams Lake Sudians Old Reserve Conferenced and to be Jounded as follows. Prumucing at the north west corner stake marken a. L. S. M., situated on the East Shore of adams Lake ninety Leven chains from the outlet- of adams River. follow the meanderings of Lake and adams River to mouth of Small Creek, at which point-a larg cottonwood tree is blazed and marked a. L. I. R follow the meandering of the creek me mile and a quarter to where it- forks, The East Vouedary.

Brudary runs along the aret lork Stream to its rise and across face a mountain until il cuts the houth Joundary level. From this print the Jourdans runs & initial Societ on the Lake. Besides the above the adams Lake tribe have fifteen Chain squar of land situated on the west Thore A Lake about twelve miles from the rullet of adams Priver. au addition of fifteen acres for a fishing Station as shown on Sketch is given to include the boint formed by the Lake and adams River at the commencement of the right-bank of the latter. In addition a track of land bunded

Areuard on the east by the Porth Thompson River on the South by the niskahnieth Reserve, on the west by the creek falling wito hiskalmilthe Lake on the north by Little Shuswap Lake and a Straight-level from the South Western Corner & Lake to the above creek. Is willude the Whole of the land bounded as above with the Exception of a piece of land containing three hundred and twenty acres said to be owned by ht Walker. Also a strip of timber land Commenceing at the north East Corner of the Little Shuswap Lake and Extending from the Gortion of Little Thuswap Lake Indians Pelserve (how occupied by fine I Southerly

Southerly, along the lasterer Shore of lake a distance of two miles with an average width of a quarter of a Inile In addition a Reserve on Salmon arm, Great Shuswap Lake, hereafter described in this minute is given to the adams Lake Indeais lie Common with the his kahnieth Judiais and the Little Shuswap Lake Sudiaiis. The right-of the adams Lake Indians & all the water which they require, or may require, for cirigation and other purposes from the creek forming the western buildary of their Userve lying adjacent to the hiskahielle Reserve auch from Riskahuitth Lake is Is far as the Commissioners have authority in

the matter declared and given to them, subject-to the water rights possessed by the hiskabilithe tribe, and subject-to the water requirements of while settlers who have recorded water from these Sources of supply.

Little Auswap Lake, Great Thuswap Lake and Salmon aren Little Shuswap Lake Sudians a reserve bounded as follows. From the mouth of adams Creek Southward along the shores of the Great Shuswap Lake down the right-bank of the Louth Thompson River to the Little Lake along the northern and Western Shores of the Little Lake to a rocky briefabout half a mile beyond the South East post-of the old Reserve, thence westerly about a mile to viclude the points of two Grassy ridges, thence northerly to the north west bost of the old Preserve thence following base of hill ( to include beuch ) to adams

Ereck, theuce down right-bank of Creek to initial point. a small reserve at the horth rastern Corner & Little Lake, and Sounded on the west by the left-bank of the South Thompson River, on the South by the Shore of Little Lake and a straight line running from the north East Corner of Lake through a rocky bluff, and on the north East Side by a straight-line across the balley of a Small creek (Seins Creek) and by the base of the nountains to lichade a small prairie and all the flat land at the mouth of the creek. Also a trace-of about twenty acres about three and a halfmiles up

the last mentioned creek Where there is a trace- at Scotch Creek, bounded as follows, from the mouth of Scotch Creek rasterly me mile along Thore of lake theuel northerly & a rocky bluff, near which the Stream leaves the mountains, thence westerly across the Valley of the creek, a Sufficient distance up and across the creek & wichede the horse-ford and potato batches, theuce Southerly along the hill Side to a point in a line with mouth of creek and bend in shore of lake, thence Easterly to mouth of creek. a Reserve on Talmon three Great-Shuswap Lake, hereafter rescribed

Lie this minte is given to the Lettle Thuswap Lake Sucheaus in Common with the hiskabuitth and Adems Lake Suleaus.

The prior right- of these Sudiais (The Little Luswap Lake Encleaus) as the Adest owners or occupiers of the Soil to all the water which they Elquire or may require for strigation and other purposes from adams Creek, Scotch Creek Juis Creek and also from a lake on the righ land at the South west portion of the reserve on west lide & Little Thuswap Lake is, Lo far as the Commusioners have authority in the matter, confirmed. and given to them.

Valuon arm of the Just Shuswap Lake-South Thompson or his Kahnitth Judeais, adams Lake Sudeaus, and Little Shuswap Lake Indeans, of the same of the lie lommon a Reserve at the mouth of the Talmon Rever, Commencering ala bluff on the right-bank of the river thence Easterly across the Valley of the river & base of mountains theree Loutherly along base of mountains to lake, es as to include a flat point-thence westerly and hortherly along the shore of the lake to be pocul-half a mile beyond the

mouth of Saluon Priver, theuce northerly to the above mentioned Aluff. Should however the mouth of the Chick takkt-cheen creek not-be wither half a mile of the mouth of Salmon Revier, a Seperate additional reserve not-to Exceed twenty acres, is assigned to their al-the mouth of the Chick tahkl-cheen Creek as a fishing Station a Reserve distant by the Shore leve about leven miles from the mouth of Saleum Prever in the bay on the Eastern Side of Falum, aren, consistering of a strip one mile deep, across the head of the bay and its Entire with to be Esteeded

Southward , 20 as to include a Strip on the Southern Shore of the bay, Twenty Chains wide and reaching to a conspicuous rocky bluff on Those The right-of the riskahniette, allans Lake, and Little Amswap Lake Sucleais, in Common, to all the water which they require of may require for irrigation and Other purposes from Salmon River and from the two creeks, as Shown On Sketch, flowing through the reserve wito the day on the Eastern Side of Salmon arm is, as far as the Commessioners have authority lutte matter, declared and given to them.

Spelleuncheen and Kelson Valley-

Geeinin 34 September 1844

Spellemechem Grelains

The following lands vige- 734, west
half \$10,514, portion of \$19 last of
clauson River, \$20, west half and

South last quarter \$21, South half
Salmon Prever.

29, 5° 34, except that fortion orluped by Mr. Lumbys Clacine, East half of South as far South as the north East corner of Mr. Lumbys land, T38, 5° 2, west of the Creek as far buth as the north East corner of the creek, and mt fortunes clacine, and north of

the Spellemelieu River 53,54, Essl-half S'5, S'10 East of Spelleuncheen Revir including peninsula and Island S'11 north of the river and a narrow Strip along the right-bank of the Liver, running through & 12 and Extending about this miles above a point-opposite Int fortune's house to wichude hay meadows. Also a bureal ground containing about 3/4 acre lie Int Portune's the and Seventy five acres on the Meal-Musicap Lake at tagle Tass to enclude at the latter place the Jeshery, house and

Managan Lake-northern bart-

Indians head of Managan Lake. Reserves as follows. From a point On the right-bank of Lalmon River uitersected by the Southern bundary 819 734, true East to worth East Corner 5'18 I 34, thence true South three Juiles thence true East, half a mile, thence true South two suiles and a half, thence true east half a mile, thence true South tus miles and a half, thence true East three quarters of a mile theuse true South three quarters of a mile, thence true last a quarter of a mile theuse true south a quarter of a mile theuse

32

true East to neadow breek, thence following down the Creek to post, the South west Corner of Mr. a Reepes surchase Claim of four Sundred and Eighty acres, thence true East twenty Lix Chains thence true South about a mile and three quarters to small lake, thence along western Thore of lake to its coultierer Extremety theuch true South to post 18.015.16. 21. 22, thence \$45 W/true) to shore of Managan Lake, Ethence following Evend the More of Northern arm of that lake, and part-of the west lide of that lake, so as to licelude the flat hear the mouth of Tack River to a point ou the Western Shore of the lake intersected by the bouters breudary of T'13, thence

true west to the south east lorner of 56 I's thence true worth like hills, thence N 45 E (true) about Ilou miles to the South Past Corner of 596. 17/2, thence true horthe Six miles, thence n 45 w true, about two miles and a half thence down the light-Værk of Salmon River to initial print. I'y, all that portion of the South west We 2th be an quarter of \$23 lying East and Stath of Meadow Creek and Spelleuncheen Lake, also the South West quarter of 5 18. I's a small price of land bruded as follows. From the north West Corner. of \$26, true East, thirty five chains, thence there north twenty Chains, thence true Part, leu Chains, theuce true South to lake theuce along Those of lake,

Westerly and Southerly, to the Southern boundary of northern half athe horthe west quarter & 526, theuch true west to Lection line, thence true horth, twenty Chains to initial point. I'a a portion of sad on the Shore of Long Lake and outte rightbank of the Paldetream, to include all the Judian houses, fences, and graves. together with a Contiguous bortion 2523. I'9 a portion of \$30 from the Shore of the South arm of Ohanagan Lake at the mouth of the Itream which was through Riests Valley up the rightbank of said stream to its cuttisection by the northern boundary of Lot- 62 theuce last along such boundary theuse true north towards the hills, and

true west totte lake, to as to include the Sudian fisheries and about fifty acres of land including the Ad Cultivated batch. To bestern halves of the worth West and South west quarters of 52 and Eastern halves of the north East-and South East quarters 10 53. 723 Eastern half of the botthe East quarter 534, the worth west quarter 535 and a Strip sixthesting Extending northerly as shown on Sketch. 126 all that portion from the South East-Corner of Lot-193, true South five Chains thence true Eastabout therty tuo Chains, thence true

north to horth East-Corner of Lot-133 theree South westerly along Eastern boundary of faid lot- to initial brint. a kerpetual right of busturage so far as the Commissioners have authority in the matter is given to these Sudians upon the unoccupied track- of land lying between on one Lide Managan Lake and on the other Lide Long Lake and the unamed lake from which Long Lake is deperated by the natural downstary Causeway Kuran Escally as the "Railway", the Said trackto have its southern boundary at the narrowest bart-of it- between the lake and to have its northern boundary adjace, to the lands at Priests Valley and head of Long Lake

Lake occupied by white letters as may De determined by the Sudian Reserve Commission ou further diformation, but the above pasturage right of the Sudeaus ou the said tract-is & be Eupoined by them in Common with thate white Lettlers owning not-less than three hundred and twenty acres actually resident-on their farms or represented by actually resident-agents not-Indeans nor Chichamen, Carrying on as Luch agents the busiess of farming bonafide on the farms of their Employers shore lands to the Extent of hot-less than fifty acres one or may be within a radecis of thirty miles from the post at the north weel boundary of the

Priest-Valley Sudian fishery reserve which is a bortion of 530 49. It the Provincial Government Pan Lake the Sleps recessary to carry out this array. -Geneut or a Similar Manaucut with the consent of the Sudian Department and it hurther it-can be arranged between the Provincial Govermuent and the Sudian Department that this track-of common land is to De grazed in wenter only the Councies-String believe that the arrangement will benefit- both the white Detters and the Sudians. If the arrangementis not-within the powers of the min Commissioners or Cannol- be Carried out, the said track-of land to be Sudiair

Gudeau Reserve. The prior right of these Sucheais as the oldest owners or occupiers of the Soil, to all the water which they Lequire or may require for wrightion and other purposes from meadow Creek Pack Rever, Riest Callengliver Mission Meser and the other Streams flowing through or bartly through the Managan Subleau Reserve or Meserves uits Managan Lake or wito Shellunchen Lake, owan Lake, Long Lake and from the two streams flowing respectively luto and out of the unrailed Lake hi the northern part of Township 23 is so far as the Couniessioners have authority in the matter, declared and Confermed to there

them, but so that no use shall be made of the water of meadow Execk that Shall have the Effect-of flooding the meadows said to be sured by I Theenhow, and & Heefe, and so that in respect of water flowing through Meserves in Yourship 20 Getteris tus and three and in Touship 23, Sections 34 and 35, the water right-of the Sudiais Except as connected with the Endrain Jesheries there, and Cuttion of Seventy five acres of the land, Shall round in priority next after the water Elquereinents & White Settlers who have recorded water at these places and es that al-the Small reserve althe mouth of Coldstream which Hows

flows past and not-through the Reserve, the water right of the Sudiais Shall Except- as Connected with their fishing, Extend only to agricultural and residential kurposes. hole- W. Counties O Heepe at-the head of Managan Lake has, duice the decision of the commusioners as to the above lands made a clause to 320 acres of them under a pre-Eustion record of his datect agh April 18/3. The Commession is Specieon that the land is an All Sudian Sittlement Which Could not be legally fire-Empled. De purchased

De Jurchasiel and moreover that-Mr. A Heefe has not-complied with the fire reuption law as to this land. If he has a title to it-the Provincial Government Will be weder du Megation of Atteining the Earch for the Sudians as they require it to make up a reksonable area of arable land for their use and there is no other such suitable land adjoining their teserve.

OKanagan Lake Managan

Ellin 24 Moember 1847

Mirer and Dog Lake Pluticton Indeaus. From a point-on the western Those of Dog Lake marked by his Ellis Cattle Reuce westward and Southerly along the Pase of precipitous Pluff about bue mile and a hay, theuce in a South westerly direction to Maron River, to a point-a little above the Crossing thence up Maron River to a Small Prairie about a mile above the Crossing, of the brigade trail so as to include the prairie theuce north across the Shoulder of the mountain of the brigade trail theuce northerly up the brigade trail to Front River, thence down the right-bank

of Front River to Olamagan Lake, thence Southerly down the western Shore of Managan Lake & Planagan Kiver theuse down the right-bank of Managan Revier to Dog Lake, theuse down the Western Shore of Dog Lake to initial. alsothere hundred and twenty acres al-Ricola Prairie near the Crossing of the Creek a portion of Which has already been Enclosed and Cultivated by the Indeaies. a thip about One mile wide and two miles long Eumning from the worth East Corner of Dog Lake about - n 10.2; there is a caire of Stones al-the northwest-Corner. From the Caire the northern boundary bears about 580% to a Solitary tree on a bare hill. This

This last hamed pièce of land is given. as a timber reserve. The wood now growing or to Grow is to belong to the Endeaus. The Soil is not to belong to them. The Hiet- of this arrangement is to afford them a supply of wood without their having an inducement to escate on the Spol. If the arrangement is notwithin the powers of the Estunisioners or cannot be carried out then the piece of land to be Indeain Reserve. A perpetual right- of fasturage es far as the Commissioners have authority. en the matter is given to these Suchains upon the unoecupied track-of land Egging between Preparmier River and Front Revier Which flow wito the Wal-side of Managan Lake and

46

and Extending from the Shore of Managan Lake to the old Brigade trail and for tus miles beyond il-following its Lin = - ussities, but the above pasturage rightof the Sulians on the said track-is to be Eujoyed by them in Common with those while settlers owning not-less than three hundred and twenty acres actually resident on their farms or represented by actually resident agents, not Judiais hor Chinamien Carrying on as such agents, the buisnfarus of their ruployers whose lands to the Extent of not-less than fifty acres are or may be within the district Extending twenty miles westward from the general direction

direction of the west-Thores of Okanagan and Dog Lakes and of the right-bank of Managan Miser and bounded on north by Bear River, and on the south by a leve drawer westward as a prolongation of the northern boundary of township 50, or whose lands to the above Extent-are or may be on the Lastern Lide of A Ranagan and Dog Lakes and Okanagher River holmore than four miles from the mouth of Inake River which flows through the Luclian Person uito Managan River. Ithis arrangement-which in the Opinion of the Commissioners

would benefit the white latters and Indians alike is beyond the powers of the Commissioners or cannotbe carried out the said trackof lommon land to be Indian Reserve.

The prior right of these Sudiais as the older - owners and occupiers of the Soil to all the water which they Elquire or may require for irrigation or other purposes from the stream al-nicola prairie, Front, Inake, and maron Rivers or other water Courses attheir or flowing through or touching their reserves is, It far as the Commissioners have authority in the matter declared and . Confirmed to them.

- Osvoejos

Heminital Monthly 1817

all the vacant land in Someships 5 and 6 living East of Phanagani River and Asoryos Lake also a Strip bounded on the South westby Asbyry Lake on the north East by the mountains, butter worth West by the Southern boundary. of Township 4 and on the Isutte East by Mir Gugers fore Emption. also a feiling Station out the Gool-a Dog dake about twenty Chains wide, Extending from the fortof the lake to as to cuclude both Lides of the Managan Gever as far South as the creek the northern boundary
of Mr. Reagons fre Emption Classic
The frior right-Attess Indians
as the oldest owners or occupiers
of the soil to all the water which
they require or may require for
irrigation or other purposes
from all water Courses or Streams

from all water Courses or Streams within or flowing through or touching their reserves, is so far as the Commissioners have buthouty in

the matter, declared and Confirmed

Note: It-is understood that as the Indians repressed a strong desire to have a more returded frontage on the Okanagan River, the Indian Pleseroe Orumeission on leturning next leason

aller the above decision if they find it-possible to effecttheir object- but such alterations must-be made with the field Consent-of the Indeans.

Arherinte The land reserve of these Sudians in the harbour of Victoria appears to be the prevale property of the tribe by a written agreement made On 30 April 1850 between the Chiefs and people and the agent of the Audsons Bay Co acting on behalf Atte Grown and by the land having been foundally let-apair or their perpetual use and the Esternissister.

Is far as they have authority in the matter confirme their Esserve as surveyed to the Souvish Sudiaus, together With Deadman's Gland we Victoria Harbour and also the worthern barl-of Discovery Island and the whole of Chatteau Sland and f the Island immediately westa Same, Which three Rather Were Esserved for these Sudiaiis by Governor Douglas on 10 Mule 1863 It-was barel- of the above agreement that these Sudiais Should be permitted & carry on their Jesteries as Jouwerly

Muinall-Districk-Esqueriall-Sudians The land reserve of these Sudiais en the harbour of Esquiruallappears to be the private property Atte tribe by a written agree --meul-made ou sollpril 1850 between the Chiefs and reple and agent of the Gudson's May Co, acting on behalf of the Crown and by the land having petual use and benefit but-the commissioners so far as they have any authority in the Autter, Confirme this reserve

as surveyed, & the Esqueiall-Il-was parl-of the above algement-that-there Sudiais Thould be permitted to carry de their feiheries as fouderly. The reserves mentioned uit this minute are shown on the accompanying Sketches, Exceptthe Victoria and Esqueinall-Reserves Which not-having been changed, and having already been surveyed do hotrequire to be delineated and Escept-the Common Casture land withuded for the Managan and Partictore Elideanis

Aud porturis of the reserves for the Ramboops Sudiaiis ttel boundaries of Which have not-fel-been finally decided. upon.

•

with

With respect to the water rights confirmed or assigned to the Indeais by the Congring derisions the Commissioners Uspectfully rapress an opinion tical-the Dominion Government Mould inform the Provincial Mornment as love as kracticable what quantity of water the Ludian Will require at the reserves so that-the Surplus of water avail - able for record by Letters man Victoria (May 8. 1070

## PAGES 268 - 394 in Original Book

THIS COPY OF THESE MINUTES OF DECISION WAS LOCATED AMONGST THE MISCELLANEOUS MATERIALS. THIS COPY IS INCOMPLETE. THE FINAL PAGES RELATING TO HUNTING & FISHING PRIVILEGES AND SPROAT'S SIGNATURE ARE MISSING. THESE CAN BE FOUND IN THE ORIGINAL AT PAGES 396-98.

IT IS NOT KNOWN WHY THIS COPY BEGINS NUMBERING AT PAGE 22. THE VERSION OF THIS SET OF MINUTES OF DECISION FOUND IN THE ORIGINAL VOLUME BEGINS WITH THE SAME MINUTE OF DECISION.

British Columbia Indian Reserve Commission Minutes of Decisions In Virtue of powers and Instructions from the Governments of Canada and British Columbia, authorising me to fix and deter. mine the number, extent, and locality of the Reserve, or Reserves to be allowed to the Indians of British Columbia. I, the undersigned, having in each case head full inquiry on the Spot into all matters affecting the guestion Hereby Declare the following to be the Reserves for

The undermentioned Ludian tribes respectively. The date of my decision is stated in ench case.

•

IT IS NOT KNOWN WHY THIS COPY BEGINS AT PAGE 22. NEITHER IS IT KNOWN WHAT WOULD HAVE BEEN ON THE PRECEDING 20 PAGES. THE VERSION OF THIS SET OF MINUTES OF DECISION FOUND IN THE ORIGINAL VOLUME BEGINS AT THIS POINT.

Douglas & Nievla Lakes

Upper Nicola Sudians A Reserve in Lownships XCVII and XCVI; bounded as follows the Courses being from the true Meridian From a post on eastern Shore of Ricola Lake, at Southwest Carner of Lot- 215 Group/east 19, 166 links; there worth 4,000 links, thence west 8,012 links; thence South, n 1937 the thence north 23° 35' west 88° 27' West 7 8,707 links; thence east 1,428 luks; thence north 4,000 links; thence east 4,000 links; thence north 12,079 links; thence west 5,469 links; thener southerly along eastern Shore of Theola take to unitian

ns his

point.

A Reserve at mouth of Namilton's or, M. Donalds Creek,
28 1817 Leng Lat III Group I Township XCVII.

A Reserve at Douglas Lake bounded as fallows, the Courses

Resident the true Meridian.

Droin a post-on harth Share of Douglas Lake, harth 48, 752 links; thenee West 20,000 links; thence South 16,000 links; thence west 8,000 links; thence South 12,000 links; Thence west 4,000 links; (1/4 & 13 x 14 TXCVI) thener South

31,000 links; thence east 5,000 links; thence

South 5,000 links; thence east 4,000 links;

thener South 16,000 links; thence east

31,000 links; thene north 25,573 links;

to post on South Share of Douglas Lake,

thence westerly along South Show af Douglas Lake to its outlet; thence enstirty

along worth Shore of Douglas lake to

builtal point

A Reserve on Spah & min

breek (which flows from South east

into Douglas Lake near its foot / bounded

as follows, all courses being from the

true Meridian.

From a post on right bank,

of Spah o min Creek North 4,000 links;

thener east 8,000 links; thener south

4,000 links; thence west 8,000 links to

mitial point.

25/8/2 25/8/2 Chalperin Rosmi

A Reserve at Chapperon Lake bounded as follows, the Courses being from the true Meridian. From a post at harth end of Lake north 869 links; thence west 9,343 links; thence south 9,471 links; thence east 1,000 links; theree South 529 links;. thence east 3,834 links; to post on West Share of Chapperon Lake; thence northerly along western share of Chapperon lake to mitial point.

28 Jet 6

Olonghan Brown

A Reserve on Alper
Chapperow Creek (about 3/4's of
a mile easterly from Chapperow
Lake) bounded as follows, the
Courses being from the true Meridian
From a post near the left
bank of the Creek, west 1,500 links; thence
South 1,000 links; thence east 1,500 links;
thence harth 1,000 links to initial point.

De leje

A Reserve at Salmon lake bounded as follows, the Courses being from the true Meridian. From a post ow the north share of Salmon Lake north 5,200 links; thence east 1,600 luks; thence north 5,100 luks; Thence east 1,380 luks to left bruk of Salmon River Salmon River Salmon River; No outlet of Lake; thence. southerly and westerly along share

of Lake to untial point.

· Upon the track of land with the undermentioned boundaries, except Lat 360 Group 1. a right of pasturag for cattle is given for the Sudians, be To as not to exclude the Cattle of while settlers unless in the opinion of the Ludian Department the land is being overgrazed and likely to suffer permanent deterioration as winter pastur. The word "Cattle" shall extend to and include horses, mares, fellies, foals, geldings, colts, bulls, bullocks, cows, heifers, steers, calves, mules and asses, but shall not melude sheep, goats, If this arrangement which appears to be the best for both the white

2 hel

white settlers, and the Sudians

Cannot be carried out, this tract of

land, except Lot 380. Group 1, to be

Indian Reserve. The Courses are from

the true Meridian.

From a post or

the barth share of Douglas Lake north 48,752 links; there east 58,89, links; thence South 19,471 links; thence west 5,788 links; theree south 1,995 links; theree west 1,996 links; theree south 4,814 links; thence west 2,871 links; there south 4,000 links; thence west 36,837 links; thence South 9,227 links; to the boundary of Lot 362 Group 1. Hence southwesterly along the boundary of Lot 362 Group 1. to the north share of Lauglas lake; thence westerly along the north Share of Douglas lake to initial point

Nicola & Mameet Rivers

Lower Nicola Ludians

A Reserve near the function of the Micola and Manuel Rivers, to include all the land within the undermentioned boundaries except Lot 129 Group 1. The Courses are from the true Meridian.

From the north east corner of Eal 128 Group 1. north 6,2 45 links; thence east 1,550 links; Thence worth 4,000 links; thence east 2,000 links, thence

North 56,000 links; thence west 3,000 links; thence

South 3,000 links; thence west 9,000 links; thence south

2.000 links; thence west 4,000 links; thence Douth 2,000 links;

thence west 2,000 links; thence 14,400 links; thence west

1,000 links; thence south 10,000 links; thence west 1,000 links;

thence pouth 18,000 links; thence west 1,000 links; thence

South 2,000 links; theree, 1,460 links to post on left

bank of Mameet River; thence southerly along left

bank of Manuel River to northwest Carner of

Lot 131 Group 1. Thence east 4,383 links to worth east corner of lot 131 Group 1. There south 6,287 links to south east Carner of Lat 131 Group I on right bunk of Micola River; thence up right bank of Micola River to a point opposite the north east carner of Lab 130 Group 1. Thence southerly across River to the north each corner of Lat 130 Group 1; thence South 14° 15' west 1,986 links to South west Corner of Lot 128 Group 1 thence south 73 33 east 7,725 links; to south east carner of Lot 128 Group! Thence north 46° 50' east 6,923 links to initial fromt.

## PAGE 42

THIS RESERVE ALLOTMENT DOES NOT APPEAR IN THE PROVINCIAL COLLECTION OF MATERIALS.

A Reserve near the firmation

of the Micolo and boldwater Rivers

founded as follows. The Courses from

the true Meridian.

From the north

1 10 Ja

Last Carner of Section 10 Township XCI

South 7,000 links; thence east 4,000 links;

thence north 3,000 links; thence east 1,000 links;

thence north 4,000 links; thence west 5,000 links to initial point.

Sold of the

13, 27

A Reserve at the forks of
the Manuel River, about twenty fine
miles from the Micola River, bounded
as follows. The Courses from the
true Meridian.

From a post on

the left bank of the Manuel River

west 4,000 links; there worth 5,500 links,

there east 4,000 links; there south

5,500 links to initial point.

THE NOTE AT THE TOP OF THIS COPY DOES NOT APPEAR IN THE VERSION FOUND IN THE ORIGINAL VOLUME.

The following is the 500 acre block to be transferred to My Gielie:

(por

A Reserve near foot of Micala Lake, bounded as follows the Courses being from the true Meridian. From

18/8)

The harth each Caruer of Section 5 Township XCIV; harth 12,500 links; thence east 4,000 links; thence south 12,500 links; thence west 4,000 links to unital point. The following Reserve - To be Conveyed to Superintendent General by Paul Johnstone Gielie. See Memoriandum dated the 10th September 1848. [od] Glu, I

De gran

Carner of Lot 115 Group 1. bounded as follows, the Courses from the true Aderidian. From a post-ow right bounk of Micola River harth along west boundary of Lot 115 Group 1. 2,000 links; thence each 500 links; thence south 2,100 links to right bank of Micola River to thence down right bank of River to initial point.

## PAGE 50

THE NOTATIONS FOUND ON THIS COPY DO NOT APPEAR IN THE VERSION FOUND IN THE ORIGINAL VOLUME.

Jus Exchange to the forther

A Reserve hear the foot of Micola Lake, bounded as follows the Courses are from the true Meridian.

1818/

Meridian Grown quarter Section foot, Sections 39 x 33, Yourship XCIII; harth 3,000 links; thener east 1,000 links; thence worth 1,000 links; thence east 1,000 links; thence east 1,000 links; thence west 1,000 links; thence west 1,000 links; thence west 1,000 links; thence west 1,000 links; thence south 1,000 links; thence west 1,000 links; thence South 2,000 links; thence west 1,000 links; thence south 2,000 links; thence west 2,000 links to initial point.

) John Carrier

A Reserve on Hamilton's otherwise called McDonald's Cuek, (at its bend) bounded as follows.

The Courses from the true Meridian.

From a post on steep bank above Namilton's Creek east 1,500 links; thence west-1,500 links; thence west-

A Reserve near the foot of Nicola Lake as follows, viz:

harth east quarter of Section 25 Township XCI, and the Southwest quarter of Section 31 Downship XCIII. This

10 1878

land is not to be enclosed, cultivated or occupied by the Sudians until the other agricultural lands of the Micola Mameet Sudians are found by the Sudians Department to be insufficient in area, and if this does not take place within ten years from the 10th Sept 1878 the above fortions of land are to revert to the Province.

THIS COPY IS MISNUMBERED - THE PAGINATION OMITS PAGE 56. THE TEXT IS COMPLETE. NOTHING IS MISSING.

## Hamilton's Creek, Mierla Lytton Indians

OReserve on Hamilton's otherwise called M. Donald's Creek, bounded as follows. The courses are

12 John.

from the true Meridian. From a post on left bank of Hamilton's Creek west 15,000 links; thence south 24,000 links; thence west 4,000 links; thence south 8,000 links; thence west 15,000 links; thence that 16,000 links; thence east 2,000 links; thence horth 8,000 links; thence east 3,000 links; thence horth 8,000 links; thence east 3,000 links; thence horth 8,000 links to withat point.

## Ponys Reserve Micola River Lower Micola Indians

A Reserve near the function of the Micola and Speons Rivers and east of the latter bounded as follows. The Courses are from the true Meridian.

From a post east 14,000 links; thence Marth 2,000 links; thence

thence south 2,000 links to initial points

no for

Sole Survey

A Reserve about one and a half miles east of the Mieda River, and about twenty five miles from Spences Bridge bounded as follows The Courses are from the true Meridian. From a fort near a stream running westerly and falling into the Micola River east 2,000 links; thence north 12,000 links; thence east 5,000 links; thence south 4,000 links; there east 5,000 links; there south 16,000 links; thence west 12,000 links; thence north 8,000 links to initial foint.

THE RESERVE DESCRIBED HERE IS CURRENTLY KNOWN AS NOOAITCH 10. THE NAMES "CHE AH PALSH AND CHES-TOAS RESERVES" HAVE BEEN WRITTEN AT THE TOP OF THE PAGE, IN PENCIL IN THE ORIGINAL. IT IS NOT KNOWN WHEN THIS NOTATION WAS MADE. THE SOURCE OF THESE ALTERNATE NAMES IS ALSO NOT KNOWN. IT SUGGESTS THAT THIS ALLOTMENT IS TWO RESERVES, BUT THIS IS ONLY ONE ALLOTMENT.

The ah palst and Chestas Reserve, 6 4.66.

A Reserve on the Miola River about twenty three miles from Spence's 13 ridge bounded as follows. The Courses from the true Meridian.

From the true Meridian.

26 aug

on the right bank of the Meeala River, east 1,348 links; thence south 3,000 links; thence east 3,000 links; thence south 6,000 links; thence east 1,000 links; thence south 4,000 links; thence east 1,000 links; thence South 1,000 links; thence east 1,000 links; thence South 2,000 links; thence east 2,000 links; thence South 1,000 links; thence east 2,000 links; thence South 2,000 links; thence east 1,000 links; thence south 1,000 links; thence east 3,000 links; thence south 6,000 links; thence west 1,000 links; thence south 3,000 links; thence east 2,000 links; thence

South

South 10,200 links; to post on left bank of Micola River; thence up lift bank of Micola River southeasterly about 4,000 links; thene north 5;000 links; thene west 4,000 links; there north 5;000 links; thence north links; thence north 1,000 links; thence west 1,000 links; thence north 1,000 links; thence west 1,000 links; thence north 1,000 links; there west 1000 links;

A thence must 2,000 links; there north 2,000 links;
thence north 1,000 links; A thence west 6,000 links; thence north 3,000 links; thence east 5,000 links; thence north 3,000 links; thence evest 1,000 links; thence north 9,000 links; thence west 1,000 links; thence north 1,000 links; thence west 2,000 links; thence north 1,000 links; thence west 1,000 links; thence north 1,000 links; thence west 3,000 links; thence north 3,000 links; thence west 1.000 links; thence north 2,000 links; thence west 3,000 links; there north 6,000 links; there west 1,000 links; thence harth 5,000 links; there west 1,000 links; thence north 3,000 links; thence west 2,000 links; thence north 3,942 links; to left bank of the Micola River; thence southeasterly up the left bank of the Micola River about 5,000 links to a point apposite the initial post; thence east 238 links to initial point on the right bank of the Micola River.

A Reserve on the Uniola River about eleven miles from Spence's Bridge bounded as follows. The Courses from the true Meridian.

20 18/2

true Meridian. From a port on the left bank of the Micala River west 10,000 luiks; thence South 18,000 links; thence east 12,000 links; thence South 6,000 links; thence east 9,000 links; thence south 4,000 links; thence east 15,000 links; thence north 7,580 links; to post on right bank of Micola River; thence Southeasterly up right bank of Micala River (including small Island about 12,000 links to a post on right bank of the Micola React; thence east 2,000 links; thence north 5,000 links; thence west 3,000 links; thence north 2,000 links; thence west 1,000 links; thence north 1,000 links; thence west 4,000 links; thence Morth 4,000 links; thence west thence west 3,000 links; thence north 2,000 links; thence west 4,000 links; thence morth 1,000 links; thence west 2,000 links; thence morth 1,000 links; thence west 3,000 links; thence morth 1,000 links; thence west 3,000 links; thence morth 1,000 links; thence west 3,000 links; thence morth 1,000 links; thence west 1,000 links; thence west 1,000 links; thence west 1,000 links; thence west 3,000 links; thence morth westerly down the left bank of the Micale River to suitial point.

Solder grea in

A Reserve mean the "Potatoe Gardens,"

Micala Valley, bounded as fallows. The

Courses from the true Meridian.

From a post on bank of a deep Ravino, South 10,000 links; thence east 2,000 links; thence south 6,000 links; thence east 14,000 links; thence North 16,000 links; thence the thence west 16,000 links to initial point.

Vo Les

A Reserve near the "Polalor Gardens",

Micola Calley, bounded as fallows. The

Courses are from the true Meridian.

From a port east 4,000 links; thence

South 8,000 links; thence east 5,000 links; thence

South 4,000 links; thence west 4,000 links; thence

South 1,000 links; thence west 5,000 links; thence

Month 13,000 links to initial point.

Mompson & Micola Rivers

Nicomin Indians

M

N.Pr

A Reserve on the left bank of the Micola River, about 10% miles from Cook's. Gerry, bounded as follows. The Courses are from the true Meridian.

le hale

Grow a post on the left bank of
the Micala River, west 3,000 links; thence
North 5,000 links; thence west 1,000 links; thence
harth 3,000 links; thence east 887 links; to
left bank of Micala River to initial
foint:

Skay na neichst 21

A Keserve on the Micomin

Cook's Ferry trail about twelve miles from the function of the Thompson and Micomin Rivers, bounded as follows. The Courses are from the true Meridian.

From a fort north 5,000 links; thence South 5,000 links; thence South 5,000 links; thence South 5,000 links; thence west 4,000 links to tintial point.

13 1878

A Reserve on the Micomin Micola trail, about I biles from the function of the Thompson and Micomin Rivers, bounded as follows. The Courses are from the true Meridian. From a post

hear a small Lake north 3,000 links; thence east 4,000 luks; thence South 2,000 links; thence east 1,000 links; thence south 1,000 links; thence east 5,000 links; theree south 3,000 lenks; there west 3,000 links; thence south 2,000 links; thence west 2,000 links; thence north 1,000 links; thence west 1,000 links; there morth 2,000 links; thence each 1,000 links; thence north 1,000 links; thence west 1,000 links; thence north 1,000 links; thence week 2,000 links to unitial point.

A Reserve on the mountain above
the "Mudslide" bounded as fallows. The
Courses are from the true Meridian.

From a post west 4,000 links; thence
South 3,000 links; thence east 2,000 links; thence
Louth 1,000 links; thence east 2,000 links; thence
howth 4,000 links to initial point.

Jan ounn

A Reserve on the mountain above
the "Mondslide", bounded as fallows. The
Courses are from the true Meridian.

From a post on the west bank of
the "White Lake" west 8,000 links; thence mark
8,000 links; thence east 12,000 links; thence mark
2,000 links; thence east 4,000 links; thence south
12,000 links; thence west 8,000 links; thence north
2,000 links to truitial point.

13 (18/6

A Reserve on the Meomin River, immediately above the Waterfall bounded as follows. The Pourses are from the true Meridian. From a

post at the foot of the mountain on the west side of the Mecomin Rever north 1000 links;

thence west 2,000 links; thence month 1000 links;

thence west 1,000 links; thence north 1,000 links;

thence event 2,000 links; theree morth. 1,000 links;

thence west 1,000 links; there north 1,000 links;

Thence east 3,000 links; there south 1,000 links;

Thence east 1,000 links; theree South 1,000 links;

thence east 2,000 links; thence south 1,000 links;

there east 1,000 links; there south 2,000 links;

thence west 1,000 links to initial point.

(hogun

Houpson River, near the 68 Mile post from Jale, bounded as follows. The Courses are from the true Meridian.

Jan 2 Color

From a post on the South side of

the waggen Road South 9° 52' east 1628

A thence north 9° 52' west 700 links;

thence east 2,000 links; thence north 3,000 links;

thence east 3,000 links; thence South 1591 links;

thence south 80° 8' west 502 links to post

by waggen road; thence Southwesterly

along waggen road to ruitial point.

A Reserve on the right bank of the Thompson River, apposite the by mile post-from Gale bounded as fallows. The Courses are from the true Meridian.

John Sign E

From a post on the right bank of the Thompson River to right bank of Thompson River to right bank of Thompson River; thence up the right bank of the Thompson Thompson River; to with bank of the Thompson Thompson River to within point.

A Resolve on the right bank of the Thompson River; nearly apposite the 68 bile post from Yale, bounded as follows. The Courses are from the true Meridian.

13/06/

From a post on the right bank of.

The Thompson River north 518 links; thence west 1000 links; thence south 777 links to right bank of Thompson River; thence up right bank of Thompson River; thence up right

A Reserve on the night bank of the Thompson River; nearly approve the 41 bill post from Male, bounded as follows. The Courses are from the true Meridian.

13/18/2°

From a post on the right bank of the Thompson River; thence east 1,000 links; thence north 805 links; to right bank of the Thompson River; thence up the right bank of the Thompson River; thence to initial point.

A Reserve on the left bank of 
the Showpson River near the 41 mile poet

from bale, bounded as follows. The

Courses are from the true Meridian
From a post near the right bank

of Sackum Creek north 2,000 links; theree

west 1,000 links; thence south 2,000 links; theree

east 1,000 links to willial formit.

of the co

MESERVE on the right bank of the Thompson River, nearly opposite the 72 this post from Yale, bounded as follows. The Courses are from the true Meridian.

From a post on the right bank

of the Showpson River west 1,956 links;

thence north 2,000 links; thence west 1,000 links;

thence north 2,000 links; thence west 1,000 links;

thence north 2,000 links; thence east 1,000 links;

thence north 2,000 links; thence east 1,000 links;

thence north 2,000 links; thence east 903 links

to the right bank of the Showpson River;

thence down the right bank of the Showpson

River to lintial point.

13 /8/8 18/8 A Reserve on the right bank of the Thompson River nearly apposite the 14 Mile post from Gale, bounded as follows. The Courses are from the true Meridian. From a post on

13/18/8

the right bank of the Showpson River west 455 links; thence worth 2,000 links; thence east 1,339 links, thence up the right bank of the Showpson River to initial point.

# Nicola River Cook's Ferry Indians

A Reserve on the right bank of the Micola River, about seven miles from Spence's Bridge bounded as follows. The Courses are from the true Meridian.

From a poston

The right bank of the Nicola River

Last 4,900 links; thence south 8,000 links; there

west 422 links to right bank of the

Nicola River; there northwesterly

down the right bank of the Nicola

River to rintial point.

b met

### Water Privileges

The prior right of the Judians, prespectively of record, to lake, divert and use all the water which they require from Lakes, rivers, streams, springs, and other sources of water supply for the purpose of irigating. their reserves, and for milling and mining Surposes, and for domestic purposes at their respective villages, houses and places of resort, and for other purposes, is declared and confirmed so far as the undersigned has authority in the matter, together with all necessary rights of way for ditches and flumes and couvey ance of the paid water and the undersigned hereby fixes and determines the following quantities of water as the quantities required from the undermentioned sources of supply for the

#### -Upper Nicola Indians (Chillaheetsa's tribe)

	<del></del>	
Lpt 1878	Suches	Sources of Supply
	235	Upper hieola River, that io Micola River abave Micola Lake
	800	Spah o min Creek
	200	Marray Oreck
18 d	10	Iwo Springs hear the constern boundary of the Reserve. at foot of bloughts lake, as shewn on plan

#### Lower Nicola Indians

(Naweesistikun's tribe )

	Inches	Sources of supply
the letter	800	Mamiet-River
Tr.	225	Hieola River below Mirola Lake
10 70 /818 )	200	Dalley's Creek a therwise Called Clapperton's Creek.
11 de/ 878	20	A little mountain Stream Known as Joeyas Ka's Creek flowing towards the Coldwater.
	/0	Hamiltons on M. Donald's Creek
14 1818	10	A little stream flowing from the west into Hamitton's Creek, through Logan's Reserve.
·		

## Lytton Indians

	Inches	· Sources of Supply,	
2 6/8	75	Hamitton's Creek	
	20	from the west towards Namitton's Creek, about 5 miles from Miola Lake.	,
			,
			-
			i }

# Lower Nicola Indians [ From the Speans, down the Nicola ]

	!	
	Inches	- Sources of Supply
JN .	120	From a stream about a suite east
2 /2/4		from the Reserve (hear the function of the Nicola and Speaus Rivers, and east of the latter) running northerly to the Lower Nicola River, also from two small water Courses heading from the Louth of the reserve, also from all water sources within the reserve.
	90	From all springs ar water sources
26 mg		within the Grass reserve about 1/2 miles east from the Lower Nicola Revis, and about 25 miles from Spence's Bridge, also from the two streams which flow westerly to the Lower Nicola River, through the Reserve on its right bank about twenty three miles from Spence's Bridge.
5 18 )	}	From a stream flowing earlisty into the Speans River about 3/2 briles from its function with the Lower Mievla River.
26 1878	200	From the Novaiteh River, and its tributaries.
•		

•		
	In ches	Sources of Lapply.
26 mg	60	From a stream flowing through the Reserve easterly to the Lower Greek. River.
26 20 8 )	30	From a stream in the mountains back from the left bank of the Lower Meila River and west from Montrose's farm out its right bank.
12/11/11/11/11/11/11/11/11/11/11/11/11/1	250	From the Papeilgan Stream which flows through the Reserves Southiwesterly into the Lower Micola River, and from a tributary of the
26 pmg		Papeilgua Stream immediately east of the Papsilgua Resuve and from all springs and water sources within the Reserve.

.

	hiches	Sources of Supply
50 00 18 18 15	130	From the Lower Nicola River.
		Throw Shackum Stream which flows into the Lower Nicala River, nearly apposite the "Polatoe Gardens".
20,878	. <b>2</b> o	From a stream flowing into the Lower Nicolo River near the lawir end of Mr John Duballo farm.
	20	heads from the west of the Reserve,
20,878	\n\; /	heads from the west of the Reserve, and passes through the Reserve, which is about 11 theles from Spence's Bridge up the Lower Nicala River.

## Nicomin Indians

-	Inches	Sources of Supply
	30	From a stream Known as
( 28) 8 ( mg)	10/1:0	the Hay kik out the flowing through the Reserve on the left bout of the Lower Hicola River about 9/2 Miles from Spence's Bridge.
	75	From a Stream Called Skay - na - neichts which flows from Squianny
13 July 1878	t.	easterly into the Lower Meda River, also from springs within the Reserve on the Niesmin Cook's Ferry trail about 12 Miles from the function of the Thompson and Micomin Rivers.
ilu	50	From a senall lake at Enhalts Reserve and from a Stream
13 Jan /		flowing southeasterly to Skeikul how used by "Frank" an Indian.
13 /1878	700	From the lakes about three miles South from Skeikut, and from a Stream which flows from these lakes to Skeikut.
13 /18/8	50	From the Niconin River.
13 (18)8 13 (18)8	50	From a stream which it is proposed to dam, which flows through

- Sources of River the reserve at the 68 Mile post from
- Yale into the Thompson River. Those khost which flows into the Thompson River, opposite the by mile post from Yale From a Revall stream Called the pahpalquatum which flows ento. The Thompson River nearly apposite the 67 mile post from Yale. Thom a small stream called Shipowy which flows into the Thompson 13 /1878/0 Liver nearly apposite the 71 mile pret from Gale. From the Stream Called Sackum, 20 july which flows into the Thompson River, close 13 /1878 to the 71 hile post from Gale; and from the Enhalts or other lake in which it heads. 20 From a Straw Called Kivalulat which runs in an easterly direction hearly up to the west boundary line of the Black Kowil reserve which is nearly opposete the 72 Mile post from Gale. From a Stream Called Sleeters which flows into the Thompson River nearly apposite the 74 mile port from Gale 13 (1878 N)

## book Ferry Indians

Jacks Sources of Supply

30 From a stream called Kloklowach which flows southwesterly through the Kloklowach reserve into the Lower Steener's Bridge.

30 From a stream which runs westerly through a high bench at the Southern end of the Kluklowach reserve.

THIS ORIGINAL COPY OF THIS PAGE IS DAMAGED.
ALTHOUGH THIS IS THE LAST PAGE FOR THIS
"THIRD COPY", THE VERSION FOUND IN THE
ORIGINAL VOLUME CONTAINS ADDITIONAL PAGES
RELATED TO HUNTING AND FISHING PRIVILEGES
AND A SIGNATURE BLOCK.

All the water in the lakes, ponds, Springs, Swamps and Streams, within or -partly within or flowing through the Squanny Reserve above the "Mudslide" on the left bank of the Thompson River is reserved for the use of the Sudiana in irrigation and other purposes, and to afford drinking water. for their stock, but so as not to exclude the Cattle of settlers from using that partion of the water of lakes and ponds which can Le used by tuch Cattle from the bunks of

portion of such lakes and pouds, that

Iguanny Reserve.

116

undermentioned Indians, for irrigation, mieling, mining, domestic and other purposes, the word " Inch" to mean the quantity of water that will pass through an orifice one wich square, and not exceeding two suches in length with a contant head of six where above the Centre of the orifice; equivalent to 3,112 Cubic feet per day of twenty four hours. And in case of waste or damage being occasioned to the land of persons being non Indians by the right of entry and conveyance of the water on and through their lands for Indian purposes the compensation to such persons is to be ascertained in case of dispute in such manner as the Chief Commissioner of Lands and Warks and the Superintendent General of Indian Offairs or his agent may agree upon.